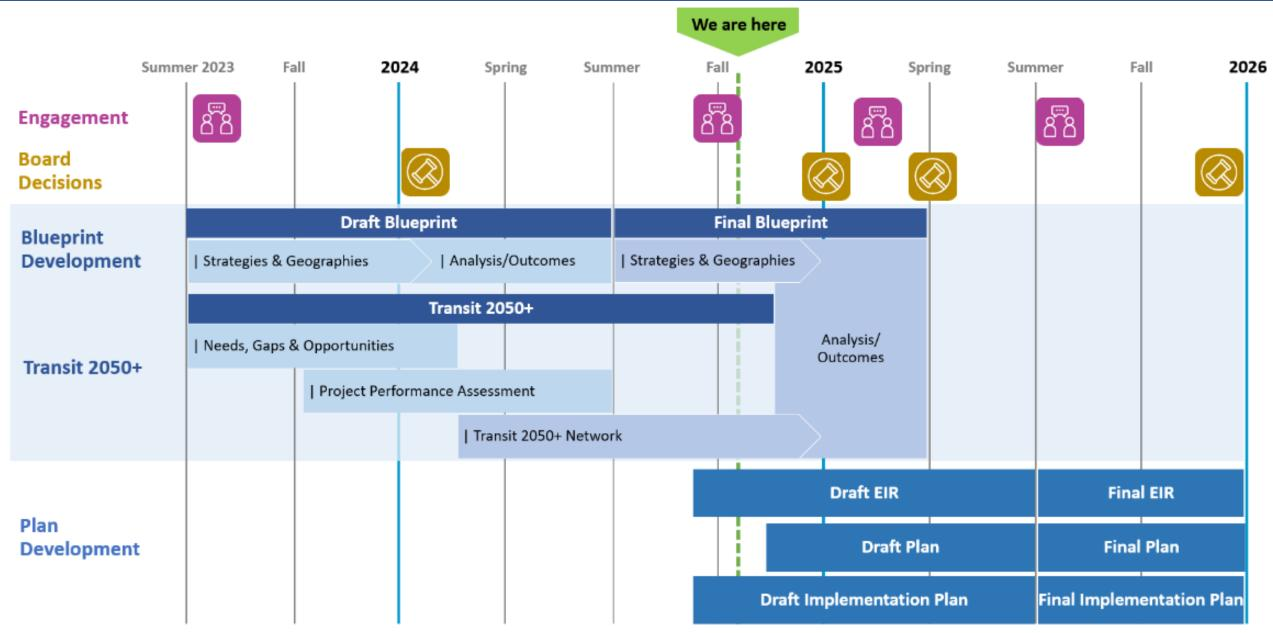


Plan Bay Area 2050+: Schedule



^{*} Dates are tentative and subject to change. Please see Agenda Item 12a for a detailed summary of Round 2 engagement findings.

Plan Bay Area 2050+: Vision, Elements, and Themes

Vision

Ensure by the year 2050 that the Bay Area is **affordable**, **connected**, **diverse**, **healthy** and **vibrant for all**.

Elements

Transportation

Economy

Housing

Environment



Themes



Maintain and Optimize the Existing System



Create Healthy and Safe Streets



Build a Next-Generation Transit Network



Protect and Preserve Affordable Housing



Spur Housing Production at All Income Levels



Create Inclusive Communities

Plan Bay Area 2050+35 Strategies Organized Into

11 Themes



Improve Economic Mobility



Shift the Location of Jobs



Reduce Risks from Hazards



Expand Access to Parks and Open Space



Reduce Climate Emissions

What are the Key Elements of the Final Blueprint?



Planning Assumptions

• External Forces reflect assumptions about future year conditions that are independent from Plan Bay Area and beyond the region's control, such as work-from-home levels or sea level rise



 The Regional Growth Forecast estimates how much the Bay Area might grow between now and 2050, including population, jobs and households



 Needs and Revenue Analyses are financial forecasts that support the Transportation, Housing and Environment Elements





Strategies and Geographies

• **Strategies** are either public policies or investments that can be implemented in the Bay Area over the next 25 years

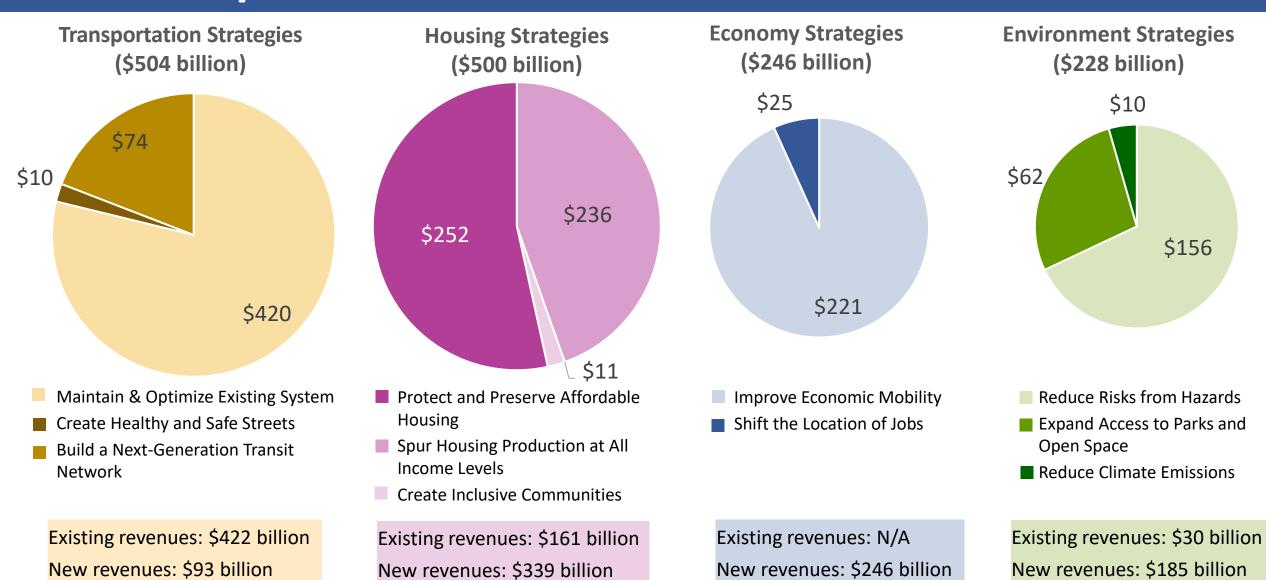


 Growth Geographies are where future housing and/or job growth would be focused



Plan Bay Area includes: Transportation
Strategies (including Transportation Project
List); Housing Geographies & Strategies;
Economic Geographies & Strategies; and
Environmental Strategies (including Resilience
Project List)

Final Blueprint: Revenues and Investments



Note: \$10 billion in transportation revenues are assigned to support Environment Element strategies focused on reducing climate emissions. Economic development revenues not inventoried. Numbers may not sum due to rounding. For more information, please see Attachment B (Transportation Needs and Revenue), Attachment C (Housing Needs and Revenue), and Attachment D (Environment Needs and Revenue).

Transportation: Final Blueprint Strategy Adjustments





Photo Credit: Joey Kofica

Integrating Transit 2050+

The Transit 2050+ process has proposed a revamp to Plan Bay Area 2050's suite of transit strategies to help support costeffective ridership recovery and growth, including greater emphasis on service frequencies and speed, the customer experience, and network integration.

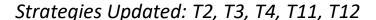




Photo Credit: Karl Nielsen

Facing Fiscal and Climate Realities

To close the plan's GHG gap the Final Blueprint continues to emphasize low-cost, high-impact, and climate-friendly strategies. The plan also proposes to distinguish between projects that increase roadway capacity and VMT versus those that do not, and adjusts the level of investment in the regional express lane network.

Strategies Updated: T6, T7, T8, EN8, EN9



Photo Credit: Karl Nielsen

Optimizing Our Pricing Approach

Staff are working with partners and stakeholders on a range of refined pricing approaches for the plan, including future all-lane tolling, a regional mileage-based user fee, or other options to address varied affordability, reliability, safety, and GHG/VMT goals, among others.

Strategies Updated: T5

Housing & Economy: Final Blueprint Strategy Adjustments











Photo Credit: Karl Nielsen



Photo Credit: Karl Nielsen

Scaling Up Innovation

The Final Blueprint considers approaches to achieve a nearly 22% reduction in the total cost of producing affordable housing, including expanding access to low-cost land; innovative design and construction processes; targeted regulatory relief; and providing a single source of funding to projects that meet key criteria.

Strategies Updated: H4

Expanding Housing Opportunities

Coupled with leveraging public land and aging commercial sites, the expanded use of existing streamlining provisions results in cost savings and expanded opportunities for housing production, particularly in areas close to transit.

Strategies Updated: H3, H6, H8

Better Aligning Jobs and Transit

The Final Blueprint seeks a greater concentration of future *in-person* jobs near frequent transit. Targeted incentives and investments will help expand job access for low-income households, spur downtown recovery, and reduce climate emissions.

Strategies Updated: EC5

Environment: Final Blueprint Strategy Adjustments





Photo Credit: Getty Images/iStock



Photo Credit: Noah Berger



Photo Credit: Kingmond Young

Accessibility Improvements

The Final Blueprint includes new approaches to support accessibility retrofits to make homes safer for residents with disabilities. It also has added emphasis for new community parks to be designed for residents of all abilities.

Strategies Updated: EN2, EN6

Greater Investment in Urban Parks

In the Draft Blueprint, there was only a modest increase in urban parks while regional population grew. Staff propose an increase in funding for community parks, particularly in Equity Priority Communities, and incorporating new parks as part of large-scale development.

Strategies Updated: EN6

Updated Sea Level Rise Project Details

In spring 2024, local governments reviewed and updated sea level rise adaptation project details. This has led to a modest increase in element needs for projects such as ecotone levees, elevating infrastructure, marsh restoration, sea walls, and more.

Strategies Updated: EN1

