

# Plan Bay Area 2040:

Transportation-Air Quality Conformity Analysis for Amended Plan Bay Area 2040 and Amended 2017 Transportation Improvement Program

# March 2018





Bay Area Metro Center 375 Beale Street San Francisco, CA 94105

# **Project Staff**

Ken Kirkey, Director, Planning

Harold Brazil, Project Manager

# **Table of Contents**

	List of Tables	iii
	List of Figures	iv
ı.	Introduction	1
	Purpose of Conformity Analysis	1
	Status of Regional Transportation Plan	3
	Status of Transportation Improvement Program	4
11.	Bay Area Air Pollutant Designations	4
	National 1-Hour Ozone Standard	4
	National 8-Hour Ozone Standard	5
	National PM <sub>2.5</sub> Standard	6
	National 8-Hour Carbon Monoxide Standard	7
	Approved Motor Vehicle Emissions Budgets and Conformity Tests	7
III	. Conformity Analysis & Results	9
	Approach to Conformity Analysis	9
	Analysis Years	10
	Consultation Process	10
	Comparison of Motor Vehicle Emissions to Budgets	10
	Baseline Year Emissions Test for PM <sub>2.5</sub>	14
I۱	7. Transportation Control Measures	17
	History of Transportation Control Measures	17
	Status of Transportation Control Measures	18
V	. Response to Public Comments	21
V	I. Conformity Findings	22

Appendix A. List of Projects in Amended Plan Bay Area 2040

Appendix B. List of Projects in Amended 2017 Transportation Improvement Program

**Appendix C. Travel Modeling Report** 

Appendix D. List of Transportation Control Measures (TCM) Projects

**Appendix E. Methodology for Bay Area Conformity Determinations** 

# List of Tables

Table 1: VOC and NO <sub>x</sub> Emissions Budgets from 2001 Ozone Attainment Plan (tons/day)	.11
Table 2: Vehicle Activity Forecasts	.11
Table 3: Emissions Budget Comparisons for Ozone Precursors – Summertime Conditions (tons/day)	.12
Table 4: Emissions Budget Comparisons for Carbon Monoxide – Wintertime Conditions (tons/day)	.12
Table 5: Emission Reductions for Transportation Control Measures A – E in State Implementation Plan (tons/day)	
Table 6: Vehicle Activity Forecasts for the PM <sub>2.5</sub> Baseline Year Test	.15
Table 7: Emissions Comparison for the PM <sub>2.5</sub> Baseline Year Test	.15
Table 8: Transportation Control Measure in the State Implementation Plan	.18
Table 9: Implementation Status of Federal Transportation Control Measures for Ozone (A – E)	.19

# List of Figures

Figure 1: Map of the Non-Attainment Area for the San Francisco Bay Area	2
Figure 2: Emissions Budget Comparisons for Ozone Precursors	13
Figure 3: Emissions Budget Comparison for Carbon Monoxide	14
Figure 4: Baseline Year Emissions Test for PM <sub>2.5</sub>	16
Figure 5: Baseline Year Emissions Test for Wintertime NO <sub>x</sub>	16

#### I. Introduction

The Metropolitan Transportation Commission (MTC) prepares a transportation-air quality conformity analysis ("conformity analysis") when it amends or updates its Regional Transportation Plan (RTP), and/or updates its Transportation Improvement Program (TIP), or adds or deletes regionally significant, non-exempt projects into the TIP.

The purpose of this conformity analysis is to conform the Amended RTP ("Plan Bay Area 2040") and the Amended 2017 TIP in accordance with the latest U.S. Environmental Protection Agency (EPA) transportation conformity regulations and the Bay Area Conformity State Implementation Plan (Conformity SIP), which is also known as the Bay Area Air Quality Conformity Protocol (MTC Resolution No. 3757). This conformity analysis addresses the 2008 national ambient air quality standard (NAAQS) for 8-hour ozone, the 8-hour national carbon monoxide standard, and the 2006 national 24-hour fine particulate matter (PM2.5) standard.

This report explains the basis for the conformity analysis and provides the results used by MTC to make a positive conformity finding for the amendments to Plan Bay Area 2040 and the 2017 TIP.

#### **Purpose of Conformity Analysis**

The Federal Clean Air Act, as amended in 1990 (CAAA) outlines requirements for ensuring that federal transportation plans, programs, and projects are consistent with ("conform to") the purpose of the SIP. Conformity to the purpose of the SIP means that transportation activities will not cause new air quality violations, worsen existing violations, or delay timely attainment of the relevant national ambient air quality standards. A conformity finding demonstrates that the total emissions projected for a transportation plan ("RTP") or program ("TIP") are within the emissions limits ("budgets") established by the SIP, and that transportation control measures (TCMs) are implemented in a timely fashion.

Conformity requirements apply in all non-attainment and maintenance areas for transportation-related criteria pollutants and related precursor emissions. For the Bay Area, the criteria pollutants to be addressed are ground-level ozone, carbon monoxide, and PM2.5; and the precursor pollutants to be addressed include volatile organic compounds (VOC) and oxides of nitrogen (NOX) for ozone and for PM2.5. EPA's most recent revisions to its transportation conformity regulations to implement the 1990 Federal Clean Air Act section 176 were published in the Federal Register on March 14, 20121.

Metropolitan Planning Organizations (MPOs) such as MTC are required to follow these regulations, and any other procedures and criteria contained in the EPA-approved Conformity SIP (Transportation-Air Quality Conformity Protocol) for the Bay Area. In the Bay Area, procedures were first adopted in September 1994 to comply with the 1990 CAAA. Four subsequent amendments to the transportation conformity procedures in August 1995, November 1995, August 1997, and July 2006 have been adopted by the three co-lead agencies (MTC, Association of Bay Area Governments (ABAG), and Bay Area Air Quality Management District (BAAQMD)). MTC Resolution 3757 represents the latest San Francisco Bay Area Transportation-Air Quality Conformity Protocol adopted by the three agencies in July 2006. Acting on behalf of the three agencies, the BAAQMD submitted this latest Protocol to California Air Resources Board (CARB) as a revision to the Bay Area Conformity SIP. CARB approved this proposed revision to the

<sup>&</sup>lt;sup>1</sup> The current version of the regulations is available on EPA's Transportation Conformity website at <a href="https://www.epa.gov/state-and-local-transportation/current-law-regulations-and-guidance-state-and-local-transportation">https://www.epa.gov/state-and-local-transportation/current-law-regulations-and-guidance-state-and-local-transportation</a>

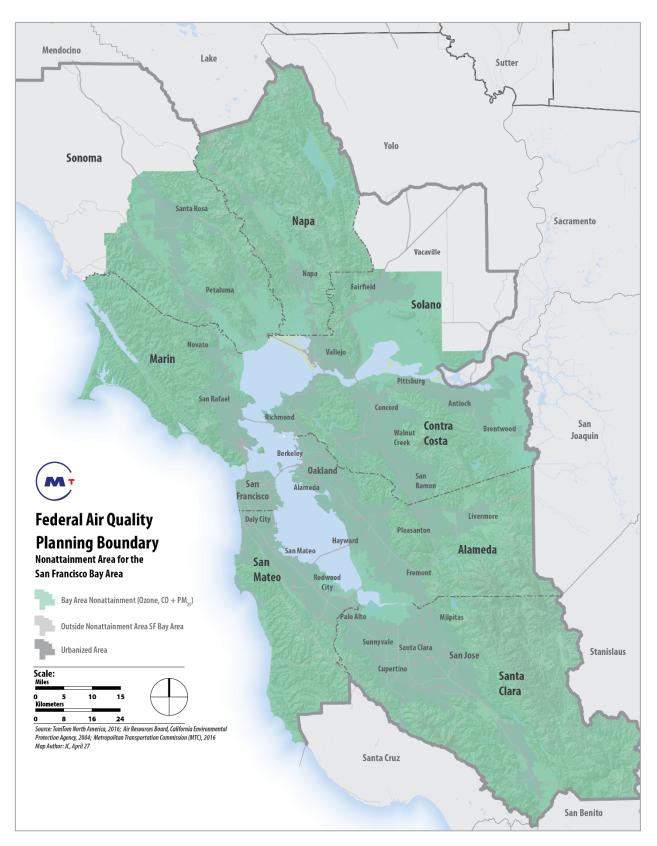


Figure 1: Map of the Non-Attainment Area for the San Francisco Bay Area

Bay Area's Conformity SIP in December 2006 and transmitted it to EPA for final action. EPA approved the Bay Area Conformity SIP in December 2007 (40 CFR Part 52).

These regulations and resolutions state in part that, MTC cannot approve any transportation plan, program, or project unless these activities conform to the purpose of the federal air quality plan. "Transportation plan" refers to the RTP. "Program" refers to the TIP, which is a financially realistic set of highway and transit projects to be funded over the next four years. A "transportation project" is any highway or transit improvement, which is included in the RTP and TIP and requires funding or approval from the Federal Highway Administration (FHWA) or the Federal Transit Administration (FTA). Conformity regulations also affect regionally significant non-federally funded projects which must be included in a conforming transportation plan ("RTP") and program ("TIP").

#### Status of Regional Transportation Plan

A regional transportation plan, or RTP, is a plan which includes both long-range and short-range strategies and actions that lead to the development of an integrated multimodal transportation system to facilitate the safe and efficient movement of people and goods in addressing current and future transportation demand. State law requires that RTP's include a Sustainable Communities Strategy (SCS) to identify a forecasted land use development pattern that when integrated with the future transportation system will meet the region's greenhouse gas reduction target set by CARB. As required by federal and state planning regulations, the RTP covers a minimum planning horizon of 20 years and is updated every four years in areas which do not meet federal air quality standards ("non-attainment"). The RTP is financially constrained to ensure project costs do not exceed regionally expected transportation revenues over the planning horizon. Once adopted, the RTP guides the development of the TIP for the region.

The San Francisco Bay Area's existing RTP/SCS is called Plan Bay Area 2040 ("the Plan"), adopted in July 2017, and is an update to Plan Bay Area (2013). Plan Bay Area 2040 represents a strategic investment strategy to maintain existing transportation infrastructure, service, and system performance for Bay Area travelers through horizon year 2040. It includes a regional transportation investment strategy and subsequent list of highway, transit, local roadway, bicycle, and pedestrian projects identified through regional and local transportation planning processes. In addition, Plan Bay Area 2040 includes a focused growth land use pattern designed to reduce passenger vehicle travel in an effort to meet the region's greenhouse gas reduction target set by CARB. As required by federal and state planning regulations, Plan Bay Area 2040 is financially constrained meaning the identified transportation project costs are within the \$303 billion revenue forecast.

The Commission approved the Transportation-Air Quality Conformity Analysis for Plan Bay Area 2040 and the Amended 2017 TIP on July 26th, 2017 (MTC Resolution No. 4298). The FHWA and FTA approved MTC's conformity determination for Plan Bay Area 2040 and the Amended 2017 TIP on August 23, 2017.

MTC and ABAG propose an amendment to Plan Bay Area 2040 to modify the scope and project cost of the U.S. Highway 101 Managed Lanes Project in San Mateo County (RTPID 17-06-0007). The proposed amendment would update the cost, clarify the project description, and modify lane configuration assumptions along the U.S. Highway 101 corridor to accommodate an Express Lane.

This conformity analysis serves to demonstrate that the Amended Plan Bay Area 2040 conforms to the SIP. Refer to Appendix B for a detailed list of projects included in the Amended Plan Bay Area 2040.

#### Status of Transportation Improvement Program

The federally required transportation improvement program, or TIP, is a comprehensive listing of surface transportation projects for the San Francisco Bay Area that receive federal funds, are subject to a federally required action, or are regionally significant. MTC, as the federally designated MPO, prepares and adopts the TIP at least once every four years. The TIP covers a four-year period and must be financially constrained by year, meaning that the amount of dollars committed to the projects (also referred as "programmed") must not exceed the amount of dollars estimated to be available. As required by federal conformity regulations, MTC must demonstrate that the TIP is consistent with ("conforms to") the SIP and that all projects included in the TIP are consistent with the RTP.

The original 2017 TIP received final federal approval on December 16, 2016, and includes projects programmed over four fiscal years from FY 2016-17 through FY 2019-20. The 2017 TIP has been revised multiple times since it was adopted, including through TIP Amendment 2017-14, which revised the 2017 TIP to ensure consistency with Plan Bay Area 2040. TIP Amendment 2017-14 and the Transportation-Air Quality Conformity Analysis on Plan Bay Area 2040 and the Amended 2017 TIP received final federal approval on August 23, 2017.

The U.S. Highway 101 Managed Lanes Project is now being revised in the TIP through TIP Amendment 2017-28 to be consistent with the changes included in the Amended Plan Bay Area 2040. The Amended 2017 TIP (as revised through TIP Amendment 2017-28) contains approximately 800 projects totaling about \$11 billion over the four-year period from fiscal year 2016-17 to 2019-20.

The U.S. Highway 101 Managed Lanes project as proposed in the Amended Plan Bay Area 2040 is expected to be completed outside the analysis years of the Amended 2017 TIP timeframe. This conformity analysis serves to conform the 2017 TIP as amended through TIP Amendment 2017-28 and the Amended Plan Bay Area 2040. Refer to Appendix B for a detailed list of projects included in the Amended 2017 TIP.

### **II. Bay Area Air Pollutant Designations**

#### National 1-Hour Ozone Standard

The Bay Area was initially designated as nonattainment for ozone on March 3, 1978. On November 6, 1991, the EPA designated the Bay Area as a moderate ozone non-attainment area. Based on "clean" air monitoring data from 1990 to 1992, the co-lead agencies—BAAQMD, MTC, and ABAG— determined that the Bay Area was attaining the the 1-hour ozone standard and requested that CARB forward a redesignation request and an ozone maintenance plan to EPA.

On May 25, 1995, after evaluating 1990-1992 monitoring data and determining that the Bay Area had continued to attain the standard, the EPA redesignated the Bay Area as an ozone maintenance area. Shortly thereafter, the area began violating the standard again and on July 10, 1998, the EPA published a Notice of Final Rulemaking redesignating the Bay Area back to an ozone non-attainment area. This action became effective on August 10, 1998.

The redesignation to nonattainment triggered an obligation for the State to submit a SIP revision designed to provide for attainment of the 1-hour ozone NAAQS by November 15, 2000. This revision (the San Francisco Bay Area Ozone Attainment Plan for the 1-hour National Ozone Standard – June 1999 or "1999 Plan") was partially approved and partially disapproved by EPA on September 20, 2001 in

conjunction with a determination that the area had failed to attain by the November 2000 deadline. The attainment demonstration and its associated motor vehicle emissions budgets were among the plan elements that were disapproved.

As a result of the EPA's finding of failure to attain and partial disapproval of the 1999 Plan, the State was required to submit a SIP revision for the Bay Area to EPA by September 20, 2002 that included an updated volatile organic compounds (VOC) and nitrogen oxides (NOX) emissions inventory, new transportation conformity budgets, and provided for attainment of the 1-hour ozone standard no later than September 20, 2006. On November 1, 2001, CARB approved the San Francisco Bay Area 2001 Ozone Attainment Plan for the 1-Hour National Ozone Standard (2001 Plan) as a revision to the SIP. The BAAQMD and its co-lead agencies, MTC) and ABAG adopted the 2001 Plan on October 26, 2001.

The 2001 Plan contains a control strategy with seven stationary source measures, five transportation control measures (TCMs), and eleven further-study measures. In the 2001 Plan, the District also committed to strengthening the then existing Smog Check program by requesting the State Bureau of Automotive Repair to implement two VOC-reducing program elements. The new measures and on-going programs will provide 271 tons per day of combined VOC and NOX emission reductions between 2000 and 2006. The 2001 Plan also included an attainment assessment based on Bay Area data. The Bay Area co-lead agencies committed to reassess the attainment assessment in 2003 using data from the Central California Ozone Study and to submit a revised SIP to EPA in 2004 with any needed modifications to the control strategy.

On November 30, 2001, ARB submitted the 2001 Plan, which included VOC and NOx motor vehicle emissions budgets (164.0 tons per day (tpd) and 270.3 tpd, respectively) for the 2006 attainment year, to EPA for approval as a revision to the California SIP. To support the on-road motor vehicle emission inventory and transportation conformity budgets in the Plan, CARB also transmitted the San Francisco Bay Area-EMFAC2000 model to EPA for approval for the Bay Area ozone non-attainment area. On February 14, 2002, the EPA found the motor vehicle emissions budgets in the 2001 Plan adequate for transportation conformity purposes, based on its preliminary determination that the plan provided for timely attainment of the 1-hour ozone standard.

On April 22, 2004, based on air quality monitoring data from the 2001, 2002, and 2003 ozone season, EPA determined that Bay Area had attained the national 1-hour ozone standard. s. Because of this determination, requirements for some of the elements of the 2001 Ozone Attainment Plan, submitted to EPA to demonstrate attainment of the 1-hour standard, were suspended. The determination of attainment did not mean the Bay Area had been re-designated as an attainment area for the 1-hour standard. To be re-designated, the region would have had to submit a formal re-designation request to EPA, along with a maintenance plan showing how the region would continue to attain the standard for ten years. However, this re-designation request was no longer necessary upon the establishment of the new national 8-hour ozone standard.

#### National 8-Hour Ozone Standard

In July 1997, EPA revised the ozone standard, setting it to 80 parts per billion (ppb) in concentration-based specifically on the 3-year average of the annual 4th highest daily maximum 8-hour ozone concentrations. In April 2004, EPA issued final designations for attainment and non-attainment areas. In June 2004, EPA formally designated the Bay Area as a non-attainment area for national 8-hour ozone

and classified the region as "marginal" based on five classes of non-attainment areas for ozone, ranging from marginal to extreme.

In March 2008, EPA lowered the national 8-hour ozone standard from 80 ppb to 75 ppb. On March 12, 2009, CARB submitted its recommendations for area designations for the revised national 8-hour ozone standard. These recommendations were based on ozone air quality data collected during 2006 through 2008. The CARB recommended that the Bay Area be designated as non-attainment for the national 8-hour ozone standard. EPA had one year to review the recommendations and were to notify states by November 12, 2009, if they planned to modify the state-recommended areas. EPA issued final designations by March 12, 2010, based on more up to date monitoring data.

On October 1, 2015, EPA strengthened the NAAQS for ground-level ozone to 70 ppb, based on extensive scientific evidence about ozone's effects on public health and welfare. The updated standards will improve public health protection, particularly for at-risk groups including children, older adults, people of all ages who have lung diseases such as asthma, and people who are active outdoors, especially outdoor workers. They also will improve the health of trees, plants and ecosystems.

In addition, because marginal 8-hour ozone areas are not required to submit an attainment demonstration SIPs (containing on-road motor vehicle emission budgets required to demonstrate conformity), the conformity finding in this report is based on the approved 1-hour ozone on-road motor vehicle emission budgets contained in the Bay Area's 2001 Plan.

Proposed implementation rule for the 2015 ozone standard was published November 17, 2016 (81 FR 81276) and proposed a framework for nonattainment area classifications and SIP requirements. In addition, the proposed rule largely follows approach adopted for the previous Classifications Rule and SIP Requirements Rule (SRR) for the 2008 ozone NAAQS.

On June 21, 2017, the Administrator of the U.S. Environmental Protection Agency (EPA) extended the deadline for designating areas for the 2015 national ambient air quality standards (NAAQS) for ground-level ozone by 1 year. The new deadline for area designations is October 1, 2018.

#### National PM<sub>2</sub> 5 Standard

In 1987, The EPA established a standard for particle pollution equal to or smaller than 10 micrometers in diameter. A decade later, the 1997 revision to the standard set the stage for change, when a separate standard was set for fine particulate matter (particles that are 2.5 micrometers in diameter and smaller). Citing the link between serious health problems and premature death in people with heart or lung disease, the 1997 revision ultimately distinguished and set forth regulation on particle pollutants known as particulate matter 2.5 (PM<sub>2.5</sub>) and particulate matter 10 (PM<sub>10</sub>). Based on air quality monitoring data, the Bay Area was found to be attaining the 1997 PM<sub>2.5</sub> standards.

In 2006, the EPA revised the air quality standards for particle pollution. The 24-hour PM<sub>2.5</sub> standard was strengthened by lowering the level from 65 micrograms per cubic meter ( $\mu g/m^3$ ) to 35  $\mu g/m^3$ . The annual fine particle standard at 15  $\mu g/m^3$  remained the same. Also, in 2006, the EPA published a final rule that established transportation conformity criteria and procedures to determine transportation projects that required analysis for local air quality impacts for PM<sub>2.5</sub> in non-attainment and maintenance areas. The newly established criteria and procedures require that those areas designated as nonattainment areas must undergo a regional conformity analysis for PM<sub>2.5</sub>. Furthermore, the

procedures also mandate that areas designated as non-attainment must complete an additional project-level PM<sub>2.5</sub> hot-spot analysis of localized impacts for transportation projects of air quality concern.

On December 14, 2009, EPA designated the Bay Area as non-attainment for the national 24-hour PM<sub>2.5</sub> standard based upon violations of the standard over the three-year period from 2007 through 2009. Pursuant to the Clean Air Act, the Bay Area and MTC were subject to the requirement (beginning on December 14, 2010) to demonstrate that the RTP and TIP conformed to the SIP. In addition, beginning on December 14, 2010, certain roadway and transit projects that involve significant levels of diesel vehicle traffic needed to prepare PM<sub>2.5</sub> hot-spot analyses.

#### National 8-Hour Carbon Monoxide Standard

In April 1998, the Bay Area was re-designated to a "maintenance area" for the national 8-hour carbon monoxide (CO) standard, having demonstrated attainment of the standards. As a maintenance area, the region must assure continued attainment of the CO standard.

## Approved Motor Vehicle Emissions Budgets and Conformity Tests

The Bay Area has conformity requirements for national ozone, CO, and PM<sub>2.5</sub> standards. Under the ozone and CO standard, the Bay Area has to meet an on-road motor vehicle emission "budget" test. Because the Bay Area does not have on-road motor vehicle emission budgets for PM<sub>2.5</sub> that have been determined to be adequate by EPA, it has to meet an emission interim test for the PM<sub>2.5</sub> standard. To make a positive conformity finding for ozone and CO, MTC must demonstrate that the calculated on-road motor vehicle emissions in the region are lower than the approved budgets. To make a positive "interim" conformity finding for PM<sub>2.5</sub>, MTC must meet "build not greater than no build" or "build not greater than baseline year" tests based on PM<sub>2.5</sub> exhaust, tire wear, and brake wear, and NO<sub>X</sub> as a PM<sub>2.5</sub> precursor, emissions.

On-road motor vehicle emissions budgets for VOC and  $NO_X$ , which are ozone precursors, were developed for the 2006 attainment year as part of the 2001 1-hour Ozone Attainment Plan. The VOC and  $NO_X$  budgets were found to be adequate by EPA on February 14, 2002 (67 FR 8017), and were subsequently approved by EPA on April 22, 2004 (69 FR 21717). Note that under EPA's conformity rule for the national 8-hour ozone standard, the existing 1-hour on-road motor vehicle emission budgets are to be used for conformity analyses until they are replaced.

For CO, the applicable on-road motor vehicle emissions budget was developed for the 2004 Revisions to the California State Implementation Plan for Carbon Monoxide (herein referred to as the 2004 Carbon Monoxide Maintenance Plan).

The on-road motor vehicle emission budgets are listed below:

- VOC: 164 tons per day (2006 and beyond)
- NO<sub>x</sub>: 270.3 tons per day (2006 and beyond)
- CO: 1,850 tons per day (2003 and 2018 and beyond)

For PM<sub>2.5</sub>, initially the Bay Area was required to prepare a SIP by December 2012 to show how the region would attain the standard by December 2014. In addition, although the Bay Area was designated as non-attainment for the national 24-hour PM<sub>2.5</sub> standard based on monitoring data for the 2006-2008 period, the region exceeded the standard by only a slight margin.

Monitoring data shows that the Bay Area currently meets the national standards for both annual and 24-hour PM<sub>2.5</sub> levels. However, because the health effects of PM are serious and far-reaching, and no safe threshold of exposure to PM has yet been identified, it is important that we continue efforts to further reduce PM emissions and concentrations.<sup>2</sup>

Under US EPA guidelines, a region with monitoring data showing that it currently attains an air quality standard can submit a "re-designation request" and a "maintenance plan" in lieu of a SIP attainment plan. However, the BAAQMD believes that it would be premature to submit a PM<sub>2.5</sub> re-designation request for the Bay Area at this time. Instead, the BAAQMD has pursued another option provided by US EPA guidelines for areas with monitoring data showing that they currently meet the PM<sub>2.5</sub> standard. In December 2011, CARB submitted a "clean data finding" request on behalf of the Bay Area. On January 9, 2013, EPA took final action and determined that the Bay Area attained the 2006 24-hour PM<sub>2.5</sub> standard. EPA's determination was based on complete, quality-assured, and certified ambient air monitoring data showing that the area monitored attainment based on the 2009-2011 monitoring period. Based on EPA's determination, the requirements for the Bay Area to submit an attainment demonstration, together with RACMs, an RFP plan, and contingency measures for failure to meet RFP and attainment deadlines are suspended for so long as the region continues to attain the 2006 24-hour PM<sub>2.5</sub> standard.

Since an approved on-road motor vehicle emissions budget for PM<sub>2.5</sub> is not available for use in this conformity analysis, MTC must complete one of the two interim emissions tests:

- the build-no-greater-than-no-build test ("build/no-build test") found at 40 CFR 93.119(e)(1), or
- the no-greater-than-baseline year emissions test ("baseline year test"), described at 40 CFR 93.119(e)(2).

Per the interagency consultation via the Air Quality Conformity Task Force meeting dated May 28, 2015, MTC elected to use the "baseline year test". In this test, conformity is demonstrated if in each analysis year, the RTP or TIP (the "build" scenarios) on-road motor vehicle emissions are less than or equal to emissions in the "baseline year" emission inventory. The "baseline year" for the 2006 24-hour PM<sub>2.5</sub> standard is the year 2008<sup>3</sup>.

Under a determination of conformity, the following criteria are applied:

- The latest planning assumptions and emission models are used.
   The transportation plan ("RTP") and program ("TIP") pass an emissions budget test using a budget that has been found adequate by EPA or an interim emissions test when budgets have not been established.
- 2. The transportation ("RTP") and program ("TIP") provide for the timely implementation of TCMs
- 3. Interagency and public consultation is part of the process.

<sup>&</sup>lt;sup>2</sup> See BAAQMD's 2017 Clean Air Plan: Spare the Air, Cool the Climate at: http://www.baaqmd.gov/~/media/files/planning-and-research/plans/2017-clean-air-plan/attachment-a -proposed-final-cap-vol-1-pdf.pdf?la=en

<sup>&</sup>lt;sup>3</sup> Additional information is available here: <a href="https://www.epa.gov/state-and-local-transportation/baseline-year-baseline-year-test-40-cfr-93119">https://www.epa.gov/state-and-local-transportation/baseline-year-baseline-year-test-40-cfr-93119</a>

# **III. Conformity Analysis & Results**

#### Approach to Conformity Analysis

The latest planning assumptions were used when preparing this conformity analysis. Regional estimates of future travel data were estimated using MTC's land use model (referred to as "Bay Area UrbanSim") and travel model (referred to as "Travel Model One"). This integrated model framework allows for analysis of how transportation projects affect the surrounding land use pattern, as well as how changes to residential and commercial activity affect transportation demand. Travel Model One (version 0.6) released in July 2016, is calibrated to year 2000 conditions and validated against year 2000, year 2005, and year 2010 conditions. The model generates spatially- and temporally- specific estimates of travel data—roadway usage and speed. This travel data is input into CARB's latest EMission FACtors (EMFAC2014) model to estimate on-road motor vehicle emissions.

The EMFAC2014 model shows how California on-road motor vehicle emissions have changed over time and are projected to change in the future. This information helps CARB evaluate prospective control programs and determine the most effective, science-based proposals for protecting the environment. EMFAC2014 includes the latest data on California's car and truck fleets and travel activity. The model also reflects the emissions benefits of CARB's recent rulemakings, including on-road diesel fleet rules, Advanced Clean Car Standards, and the Smartway/Phase I Heavy Duty Vehicle Greenhouse Gas Regulation. The model includes updates to truck emission factors based on the latest test data. More details about the updates in emissions calculation methodologies and data are available in the EMFAC2014 Technical Support Document.<sup>4</sup>

Bay Area UrbanSim<sup>5</sup> and Travel Model One are responsive to numerous inputs, including demographic, pricing, travel behavior, and highway and transit network assumptions. For this conformity analysis, the two models use demographic and highway and transit network assumptions consistent with the Amended Plan Bay Area 2040<sup>6</sup>. Highway and transit networks were updated for each analysis year to reflect investments in the Amended Plan Bay Area 2040 (see Appendix B) and the Amended 2017 TIP (see Appendix C). Pricing assumptions applied in Travel Model One include projected parking prices, gasoline and non-gasoline auto operating costs, fuel economy, bridge tolls, transit fares, and express lanes. Travel behavior assumptions include trip peaking factors, vehicle occupancy factors, and estimates of interregional commuters. Refer to Appendix D for detailed travel modeling assumptions used in this conformity analysis.<sup>7</sup>

Regional vehicle miles traveled (VMT) and engine starts (which are needed for emission calculations) are forecasted using a combination of output from *Travel Model One* and base year (2010) EMFAC2014 default VMT information provided by the CARB. For conformity purposes, MTC continues to employ the agreed to protocol for estimating VMT with updated 2010 base year data.

<sup>&</sup>lt;sup>4</sup> Additional information is available here: <a href="http://www.arb.ca.gov/msei/categories.htm">http://www.arb.ca.gov/msei/categories.htm</a>

<sup>&</sup>lt;sup>5</sup> Additional information is available here: http://2040.planbayarea.org/sites/default/files/2017-07/Land Use Modeling PBA2040 Supplemental%20Report 7-2017.pdf

<sup>&</sup>lt;sup>6</sup> Additional information is available here: <a href="http://www.planbayarea.org/2040-plan/final-preferred-scenario">http://www.planbayarea.org/2040-plan/final-preferred-scenario</a>

Additional information is available here: http://2040.planbayarea.org/sites/default/files/2017-07/Travel Modeling PBA2040 Supplemental%20Report 7-2017 0.pdf

This document is part of the Final Amended Plan Bay Area 2040 scenario planning/development effort and the technical methods and assumptions used in this effort are consistent with what is applied in this conformity analysis.

A separate process was used to develop demographic assumptions for the PM<sub>2.5</sub> "baseline year" of 2008. *Bay Area UrbanSim* generates Transportation Analysis Zone (TAZ)-level data set in 5-year increments. The calculation of data for the interim year 2008 requires a multi-stop process. First, regional control totals for each attribute are calculated using straight-line extrapolations between the two adjacent 5-year increments (2005 and 2010). Next, each TAZ's share of the regional total is calculated by extrapolation of the two adjacent 5-year increments. Finally, individual TAZ totals are calculated by multiplying the interim year TAZ share of the regional total by the regional control total.

#### **Analysis Years**

The analysis years for the budget and baseline year tests are to be a year within five years from the date the analysis is done, the horizon year of the RTP and intermediate years as necessary so that analysis years are not more than ten years apart. For this conformity analysis, the analysis years 2020, 2030 and 2040 for the 2008 ozone and 2006 PM<sub>2.5</sub> standards. For CO, the analysis years are 2018, 2020, 2030 and 2040. Travel data for year 2018 were interpolated between forecasted 2015 and 2020 travel data. MTC used *Travel Model One* to forecast travel data for the 2020, 2030 and 2040 analysis years. The forecasted travel data for each analysis year were then input into the EMFAC2014 model to calculate on-road motor vehicle emissions.

#### **Consultation Process**

MTC has consulted on the preparation of this conformity analysis and other conformity related issues with the Bay Area's Air Quality Conformity Task Force. The Conformity Task Force is composed of representatives of EPA, CARB, FHWA, FTA, Caltrans, MTC, BAAQMD, ABAG, the nine county Congestion Management Agencies, and Bay Area transit operators. The Conformity Task Force reviews the analysis assumptions, consults on TCM implementation issues, and reviews the results of the conformity analysis. The task force meetings are open to the public. Topics covered in past meetings of the Air Quality Conformity Task Force include the following:

#### January 2018

- PM<sub>2.5</sub> Project-Level Conformity Interagency Consultations
- Approach to Conformity Analysis for the Amended Plan Bay Area 2040 and Amended 2017 TIP

#### February 2018

- PM<sub>2.5</sub> Project-Level Conformity Interagency Consultations
- Discussions on Projects with Regional Air Quality Conformity Concerns
- Review responses to comments with Air Quality Conformity Task Force

#### **March 2018**

- PM<sub>2.5</sub> Project-Level Conformity Interagency Consultations
- Complete the Conformity Analysis for the Amended Plan Bay Area 2040 and Amended 2017 TIP and respond to public comments

# Comparison of Motor Vehicle Emissions to Budgets

As explained earlier, on-road motor vehicle emissions budgets are established in the SIP for VOCs,  $NO_X$  and carbon monoxide (CO). To make a positive conformity finding, the regional on-road motor vehicle

emissions must be equal to or less than these budgets. The results of the vehicle activity forecasts and on-road motor vehicle emission calculations are described in the following section.

#### Ozone Motor Vehicle Emission Budgets

For VOC and NO<sub>x</sub>, the on-road motor vehicle emission budget also reflects anticipated emission reductions from five Transportation Control Measures (TCMs) incorporated in the 2001 Ozone Attainment Plan (Table 1).

Table 1: VOC and NO<sub>x</sub> Emissions Budgets from 2001 Ozone Attainment Plan (tons/day)

VOC	
2006 On Road Motor Vehicle Emissions	168.5
2006 Mobile Source Control Measure Benefits	(4.0)
2006 TCM Benefits	(0.5)
2006 Emissions Budget	164.0
$NO_X$	
2006 On Road Motor Vehicle Emissions	271.0
2006 TCM Benefits	(0.7)
2006 Emissions Budget	270.3

The vehicle activity forecasts by analysis year for the Amended Plan Bay Area 2040 and Amended 2017 TIP (the "build" scenarios) are shown in Table 2. Travel data (from MTC's *Travel Model One*) was input into CARB's EMFAC2014 emissions model, thereby generating regional vehicle activity and emissions estimates.

The analysis years for the budget and baseline year tests are to be a year within five years from the date the analysis is done, the horizon year of the RTP and intermediate years as necessary so that analysis years are not more than ten years apart. For this conformity analysis, the analysis years 2020, 2030 and 2040 for the 2008 ozone and 2006 PM<sub>2.5</sub> standards. For CO, the analysis years are 2018, 2020, 2030 and 2040. Travel data for year 2018 were interpolated between forecasted 2015 and 2020 travel data. Travel data for 2020, 2030 and 2040 were forecasted by *Travel Model One*. The forecasted travel data for each analysis year were then input into the EMFAC2014 model to calculate on-road motor vehicle emissions.

Table 2: Vehicle Activity Forecasts

	2020	2030	2040
Vehicles in use	4,693,975	5,501,960	6,226,935
Daily VMT (1000s)	167,203	182,480	195,507
Daily Engine Starts	29,276,669	34,094,420	38,489,536

#### Carbon Monoxide Maintenance Plan Budget

The budget for carbon monoxide (CO) is derived from the 2004 Carbon Monoxide Maintenance Plan. The emission budget for the Bay Area is 1,850 tons per day. This budget applies to all subsequent analysis years as required by federal conformity regulation, including any interim year conformity analyses, the 2018 horizon year, and years beyond 2018.

# Comparison of Estimated Regional On-Road Motor Vehicle Emissions to the Ozone Precursor and CO Budgets

The vehicle activity forecasts for the Amended Plan Bay Area 2040 and Amended 2017 TIP, Table 2, are converted to emission estimates by MTC using EMFAC2014. Tables 3 and 4 compare the results of the various analyses with the applicable budgets. The analyses indicate that the on-road motor vehicle emissions are substantially below the budget, due in large part to the effects of cleaner vehicles in the California fleet and the enhanced Smog Check program now in effect in the Bay Area and reflected in the EMFAC2014 model. With respect to the new Maintenance Plan on-road motor vehicle emission budget for CO, Table 4 shows that calculated emissions will be well below the new budget of 1,850 tons per day in 2018 as well.

Table 3: Emissions Budget Comparisons for Ozone Precursors – Summertime Conditions (tons/day)

Year	VOC Budget <sup>1</sup>	On-Road Motor Vehicles VOC	TCMs <sup>2</sup>	Net Emissions
2020	164.0	35.95	(0.3)	35.65
2030	164.0	24.03	(0.3)	23.73
2040	164.0	18.51	(0.3)	18.21
Year	NO <sub>x</sub> Budget	On-Road Motor Vehicles NO <sub>X</sub>	TCMs <sup>2</sup>	Net Emissions
2020	270.3	65.04	(0.5)	64.54
2030	270.3	32.87	(0.5)	32.37
2040	270.3	28.94	(0.5)	28.44

<sup>&</sup>lt;sup>1</sup> 2001 Ozone Attainment Plan

Table 4: Emissions Budget Comparisons for Carbon Monoxide – Wintertime Conditions (tons/day)

Year	2004 CO Budget <sup>1</sup>	Estimated CO
2018	1,850	319.66 <sup>2</sup>
2020	1,850	252.10
2030	1,850	147.84
2040	1,850	118.64

<sup>&</sup>lt;sup>1</sup> 2004 Revision to the California State Implementation Plan for Carbon Monoxide, Updated Maintenance Plan for 10 Federal Planning Areas

The transit services for TCM A Regional Express Bus Program were modeled. The emission benefits from TCM A are therefore included in the On-Road Motor Vehicles VOC and NO<sub>X</sub> emission inventories for 2006 and beyond.

<sup>&</sup>lt;sup>2</sup> Estimated CO emissions for 2018 are extrapolated from the 2015 and 2020 analysis year data.

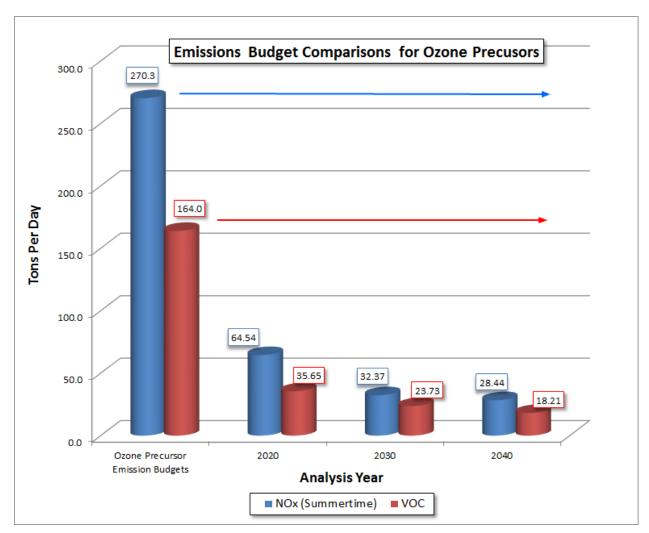


Figure 2: Emissions Budget Comparisons for Ozone Precursors

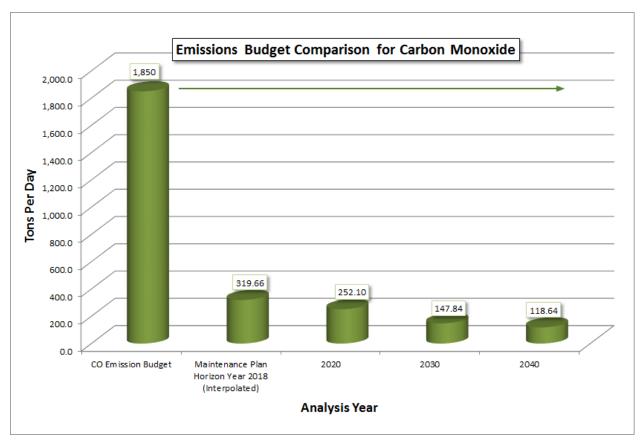


Figure 3: Emissions Budget Comparison for Carbon Monoxide

The estimated effectiveness of the various TCMs, given their current implementation status is shown in Table 5. TCMs A through E are fully implemented. They have achieved the required cumulative total emission reductions of 0.5 tons per day of VOC and 0.7 tons per day of  $NO_X$  by 2006.

Table 5: Emission Reductions for Transportation Control Measures A – E in State Implementation Plan (tons/day)

TCM	VOC Emission	NO <sub>x</sub> Emission
	Reductions through	Reductions through
	December 2006	December 2006
TCM A: Regional Express Bus Program	0.20	0.20
TCM B: Bicycle/Pedestrian Program	0.04	0.03
TCM C: Transportation for Livable Communities	0.08	0.12
TCM D: Expansion of Freeway Service Patrol	0.10	0.25
TCM E: Transit Access to Airports	0.09	0.13
Total Reductions	0.5	0.7

#### Baseline Year Emissions Test for PM<sub>2.5</sub>

For the baseline year test, emissions for both directly emitted  $PM_{2.5}$  and  $NO_X$  (as the precursor to  $PM_{2.5}$  emissions) were compared to the analysis years of 2015, 2020, 2030 and 2040. The analysis used inputs for the winter season, during which the Bay Area experiences its highest levels of  $PM_{2.5}$  concentrations.

The vehicle activity forecasts by analysis year for the Amended Plan Bay Area 2040 and Amended 2017 TIP (the "build" scenarios) are shown in Table 6. Travel data (from MTC's *Travel Model One*) was input into CARB's EMFAC2014 emissions model, thereby generating regional vehicle activity and emissions estimates.

Table 7 presents the results of the Baseline Year test for the  $PM_{2.5}$  emissions and the  $NO_X$  precursor for the 2006 24-hour  $PM_{2.5}$  standard. Regional conformity analyses must be completed for directly emitted  $PM_{2.5}$  (40 CFR 93.102(b)(1)). Directly emitted  $PM_{2.5}$  includes exhaust, brake and tire wear emissions.

Table 6: Vehicle Activity Forecasts for the PM<sub>2.5</sub> Baseline Year Test

	2008 Baseline Year	2020	2030	2040
Vehicles in Use	4,631,001	4,693,975	5,501,960	6,226,935
Daily VMT (1000s)	154,100	167,203	182,480	195,507
Engine Starts	29,299,933	29,276,669	34,094,420	38,489,536

Table 7: Emissions Comparison for the PM<sub>2.5</sub> Baseline Year Test

	2008	2020	2030	2040
	Baseline Year			
PM <sub>2.5</sub>	8.26	4.52	4.44	4.60
NO <sub>X</sub>	194.58	60.00	27.11	23.06

<sup>&</sup>lt;sup>1</sup> Emissions for wintertime only

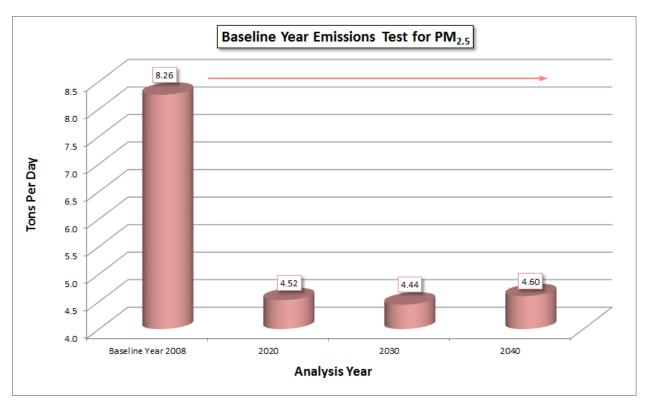


Figure 4: Baseline Year Emissions Test for PM<sub>2.5</sub>

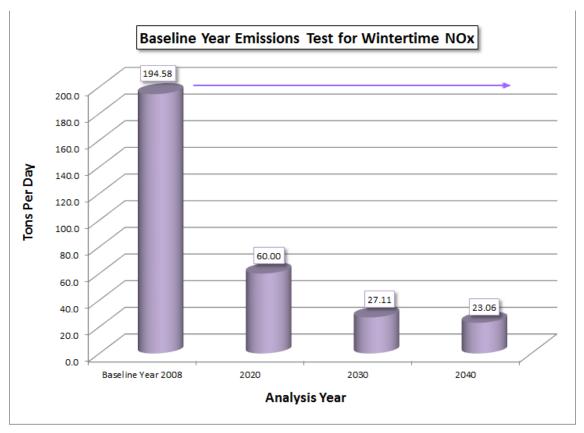


Figure 5: Baseline Year Emissions Test for Wintertime NOx

# **IV. Transportation Control Measures**

#### **History of Transportation Control Measures**

TCMs are strategies to reduce vehicle emissions. They include such strategies as improved transit service and transit coordination, ridesharing services and new carpool lanes, signal timing, freeway incident management, increased gas taxes and bridge tolls to encourage use of alternative modes, etc. The original set of TCMs plus the five most recent TCMs (A-E) have been fully implemented. The TCMs were added over successive revisions to the SIP (see Table 8). For more information on TCMs 1-28, which are completed, see the *Transportation-Air Quality Conformity Analysis for the 2001 Regional Transportation Plan and FY 2001 Transportation Improvement Program Amendment 01-32 (February 2002)*. This report can be found in the MTC/ABAG Library.

- Twelve (12) ozone measures were originally listed in the 1982 Bay Area Air Quality Plan.
- In response to a 1990 lawsuit in the federal District Court, sixteen (16) additional TCMs were subsequently adopted by MTC in February 1990 as contingency measures to bring the region back on the "Reasonable Further Progress" (RFP) line. The Federal District order issued on May 11, 1992, found that these contingency TCMs were sufficient to bring the region back on the RFP track anticipated in the SIP. These measures became part of the SIP when EPA approved the 1994 Ozone Maintenance Plan.
- Two (2) transportation control measures from the 1982 Bay Area Air Quality Plan apply to Carbon Monoxide control strategies, for which the region is in attainment with the federal standard, and primarily targeted downtown San Jose (which had the most significant CO problem at that time.) MTC also adopted a set of TCM enhancements in November 1991 to eliminate a shortfall in regional carbon monoxide emissions identified in the District Court's April 19, 1991, order. Carbon monoxide standards have been achieved primarily through the use of oxygenated/reformulated fuels in cars and with improvements in the Smog Check program.
- As part of EPA's partial approval/partial disapproval of the 1999 Ozone Attainment Plan, four (4)
  TCMs were deleted from the ozone plan (but two of these remain in the Carbon Monoxide
  Maintenance Plan).
- Five (5) new TCMs were adopted as part of the new 2001 1-Hour Ozone Attainment Plan and were fully funded in the 2001 TIP and 2001 Regional Transportation Plan.

With respect to TCM 2 from the 1982 SIP, there was a protracted debate, leading to a citizens lawsuit in federal court, about the obligations associated with this TCM. On April 6, 2004, MTC prevailed in the U.S. Court of Appeals for the Ninth Circuit which concluded that TCM 2 does not impose any additional enforceable obligation on MTC to increase ridership on public transit ridership by 15% over 1982-83 levels by November 2006 (Bayview Hunters Point Community Advocates v. Metropolitan Transportation Com'n, (2004 WL 728247, 4 Cal. Daily Op. Serv. 2919, 2004 Daily Journal D.A.R. 4209, 9<sup>th</sup> Cir.(Cal.), Apr 06, 2004)). Thus TCM 2 has been resolved, and there are no further implementation issues to address in this TCM.

Table 8: Transportation Control Measure in the State Implementation Plan

TCM	Description
Original TO	CMs from 1982 Bay Area Air Quality Plan
TCM 1	Reaffirm Commitment to 28 percent Transit Ridership Increase Between 1978 and 1983
TCM 2	Support Post-1983 Improvements in the Operators' Five-Year Plans and, After
	Consultation with the Operators, Adopt Ridership Increase Target for the Period 1983 through 1987
TCM 3	Seek to Expand and Improve Public Transit Beyond Committed Levels
TCM 4	High Occupancy Vehicle (HOV) Lanes and Ramp Metering
TCM 5	Support RIDES Efforts
TCM 6 <sup>1</sup>	Continue Efforts to Obtain Funding to Support Long Range Transit Improvements
TCM 7	Preferential Parking
TCM 8	Shared Use Park and Ride Lots
TCM 9	Expand Commute Alternatives Program
TCM 10	Information Program for Local Governments
TCM 11 <sup>2</sup>	Gasoline Conservation Awareness Program (GasCAP)
TCM 12 <sup>2</sup>	Santa Clara County Commuter Transportation Program
Contingen	cy Plan TCMs Adopted by MTC in February 1990 (MTC Resolution 2131)
TCM 13	Increase Bridge Tolls to \$1.00 on All Bridges
TCM 14	Bay Bridge Surcharge of \$1.00
TCM 15	Increase State Gas Tax by 9 Cents
TCM 16 <sup>1</sup>	Implement MTC Resolution 1876, Revised — New Rail Starts
TCM 17	Continue Post-Earthquake Transit Services
TCM 18	Sacramento-Bay Area Amtrak Service
TCM 19	Upgrade Caltrain Service
TCM 20	Regional HOV System Plan
TCM 21	Regional Transit Coordination
TCM 22	Expand Regional Transit Connection Ticket Distribution
TCM 23	Employer Audits
TCM 24	Expand Signal Timing Program to New Cities
TCM 25	Maintain Existing Signal Timing Programs
TCM 26	Incident Management on Bay Area Freeways
TCM 27	Update MTC Guidance on Development of Local TSM Programs
TCM 28	Local Transportation Systems Management (TSM) Initiatives
New TCMs	in 2001 Ozone Attainment Plan
TCM A	Regional Express Bus Program
TCM B	Bicycle/Pedestrian Program
TCM C	Transportation for Livable Communities
TCM D	Expansion of Freeway Service Patrol
TCM E	Transit Access to Airports

<sup>&</sup>lt;sup>1</sup> Deleted by EPA action from ozone plan

# **Status of Transportation Control Measures**

TCMs A-E were approved into the SIP as part of EPA's Finding of Attainment for the San Francisco Bay Area (April 2004). The conformity analysis must demonstrate that TCMs are being implemented on schedule (40 CFR 93.113). TCMs A-E have specific implementation steps which are used to determine progress in advancing these TCMs (see Table 9). TCMs A-E are now fully implemented.

<sup>&</sup>lt;sup>2</sup> Deleted by EPA action from ozone plan, but retained in Carbon Monoxide Maintenance Plan.

Source: Bay Area Air Quality Management District, Metropolitan Transportation Commission, 2001.

Table 9: Implementation Status of Federal Transportation Control Measures for Ozone (A – E)

#	TCM	Description	Ozone Attainment Plan Implementation Schedule	Implementation Status
A	Regional Express Bus Program	Program includes purchase of approximately 90 low emission buses to operate new or enhanced express bus services. Buses will meet all applicable CARB standards, and will include particulate traps or filters. MTC will approve \$40 million in funding to various transit operators for bus acquisition. Program assumes transit operators can sustain service for a five-year period. Actual emission reductions will be determined based on routes selected by MTC.	FY 2003. Complete once \$40 million in funding pursuant to Government Code Section 14556.40 is approved by the California Transportation Commission and obligated by bus operators	\$40 million for this program was allocated by the CTC in August 2001. The participating transit operators have ordered and received a total of 94 buses. All buses are currently in operations.  TCM A is fully implemented.
В	Bicycle / Pedestrian Program	Fund high priority projects in countywide plans consistent with TDA funding availability. MTC would fund only projects that are exempt from CEQA, have no significant environmental impacts, or adequately mitigate any adverse environmental impacts. Actual emission reductions will be determined based on the projects funded.	FY 2004 – 2006. Complete once \$15 million in TDA Article 3 is allocated by MTC.	MTC allocated over \$20 million in TDA Article 3 funds during FY2004, FY2005, and FY2006.  TCM B is fully implemented.
С	Transportation for Livable Communities (TLC)	Program provides planning grants, technical assistance, and capital grants to help cities and nonprofit agencies link transportation projects with community plans. MTC would fund only projects that are exempt from CEQA, have no significant environmental impacts, or adequately mitigate any adverse environmental impacts. Actual emission	FY 2004 – 2006. Complete once \$27 million in TLC grant funding is approved by MTC	In December 2003, the Commission reaffirmed its commitment of \$27 million annually over 25 years for the TLC program as part of Phase 1 of the Transportation 2030 Plan.  MTC and the county Congestion Management Agencies (CMAs) have approved over \$27 million in TLC grant funding by FY 2006. In November 2004, MTC approved \$500,000 for regional TLC

		reductions will be based on the projects funded.		Community Design Planning Program, and in December 2004, MTC approved \$18.4 million in TLC funding for the regional TLC Capital program. As of December 2006, CMAs in Alameda, Marin and Sonoma counties approved an additional \$12.4 million in their county-level TLC Capital programs for a regional total of \$31.2 million.  TCM C is fully implemented.
D	Additional Freeway Service Patrol	Operation of 55 lane miles of new roving tow truck patrols beyond routes which existed in 2000. TCM commitment would be satisfied by any combination for routes adding 55 miles. Tow trucks used in service are new vehicles meeting all applicable CARB standards.	FY 2001. Complete by maintaining increase in FSP mileage through December 2006	FSP continues to maintain the operation of the 55 lane miles of new roving tow truck coverage. This level of service was maintained through 2006. FSP continues to expand its service areas.  TCM D is fully implemented.
E	Transit Access to Airports	Take credit for emission reductions from air passengers who use BART to SFO, as these reductions are not included in the Baseline.	BART – SFO service to start in FY 2003. Complete by maintaining service through December 2006	Service began June 2003. Service adjustments have been made since start of revenue service. The BART to SFO service has been maintained through 2006 and is continued.  TCM E is fully implemented.

# **V. Response to Public Comments**

In accordance with MTC's public participation plan, the draft conformity analysis and draft amendments to Plan Bay Area 2040 and the 2017 TIP were released for a 30-day public review and comment period, beginning January 22, 2018, and closing February 21, 2018.

A summary of the comments and responses are provided in Attachment B of Item 5 on the March 9, 2018, joint meeting of the MTC Planning Committee with the ABAG Administrative Committee.

# **VI. Conformity Findings**

Based on the analysis, the following conformity findings are made:

- This conformity assessment was conducted consistent with EPA's transportation conformity regulations and with the Bay Area Air Quality Conformity Protocol adopted by MTC as Resolution No. 4274.
- The Amended Plan Bay Area 2040 and Amended 2017 Transportation Improvement Program, as amended by Revisions Number 2017-28, provide for implementation of TCMs pursuant to the following federal regulation:
  - (1) An examination of the specific steps and funding source(s) needed to fully implement each TCM indicates that TCMs which are eligible for funding under title 23 U.S.C. or the Federal Transit Laws are on or ahead of the schedule established in the applicable implementation plan, or, if such TCMs are behind the schedule established in the applicable implementation plan, the MPO and DOT have determined that past obstacles to implementation of the TCMs have been identified and have been or are being overcome, and that all State and local agencies with influence over approvals or funding for TCMs are given maximum priority to approval or funding to TCMs over other projects within their control, including projects in locations outside the non-attainment or maintenance area.
  - (2) If TCMs in the applicable implementation plan have previously been programmed for Federal funding but the funds have not been obligated and the TCMs are behind the schedule in the implementation plan, then the TIP cannot be found to conform if the funds intended for those TCMs are reallocated to projects in the TIP other than TCMs, or if there are no other TCMs in the TIP, if the funds are reallocated to projects in the TIP other than projects which are eligible for Federal funding intended for air quality improvements projects, e.g., the Congestion Mitigation and Air Quality Improvement Program.
  - (3) Nothing in the TIP may interfere with the implementation of any TCM in the applicable implementation plan. (40 CFR Part 93.113(c)).
- For the two ground-level ozone precursors (VOC and NOx), motor vehicle emissions in the Amended Plan Bay Area 2040 and Amended 2017 Transportation Improvement Program, as amended by Revisions Number 2017-28 are lower than the applicable motor vehicle emission budgets for the 2008 national 8- hour ozone standard.
- For carbon monoxide, motor vehicle emissions in the Amended Plan Bay Area 2040 and Amended 2017
  Transportation Improvement Program, as amended by Revisions Number 2017-28 are lower than the
  transportation conformity budget in the SIP.
- For PM<sub>2.5</sub> and NOx, the Baseline Year test shows that the motor vehicle emissions are lower under the Build scenario for the various analysis years when compared to the baseline year emissions scenario.

# Appendix A List of Projects in Amended Plan Bay Area 2040

					Operational E				
RTPID	County/ Sponsor	Title	Description	2020	2030	2040	Included in the Model?	Referenced in the 2017 TIP	
			Projects in this category are new bicycle (on-street and off-street) and pedestrian facilities, and facilities that connect					•	
			existing network gaps, including but not limited to projects that would implement these components on the following						
17-01-0001	Alameda	Bicycle and Pedestrian Program	facilities: Alameda Point Trail, Bay Trail Connections and Gap Closures, East Bay Greenway, Iron Horse Trail Crossing, Union					Yes	
			City Boulevard, Pierce Street, Shattuck Avenue, 7th Street Transit Village, Lake Merritt BART, Lakeside Complete Streets,						
			Peralta and MLK Boulevard						
		Climate Program: TDM and Emission Reduction	Projects in this category implement strategies and programs that reduce emissions, encourage alternative transportation				s Yes  Yes  Yes  Yes  Yes  Yes		
17-01-0002	Alameda	Technology	modes, and manage transportation demand including but not limited to projects such as TDM program implementation,					Yes	
		rechnology	parking management, local area shuttle and paratransit services						
17.01.0003	Alessa e el e	Carrata Cafata Carraita and Other	Projects in this category address safety, security and other needs, including but not limited to projects such as Central					V	
17-01-0003	Alameda	County Safety, Security and Other	Avenue Overpass, BART Security Program					Yes	
			Projects in this category implement multimodal or complete streets elements, including but not limited to projects such as						
17-01-0004	Alameda	Multimodal Streetscape	Grimmer Boulevard Greenway, Telegraph Avenue Complete Streets, West Grand Avenue Complete Streets, Hearst Avenue					Yes	
			Compete Streets						
47.04.0005	All-	DDA Blooding	This category includes planning studies supporting the region's PDA framework and connecting transportation and land						
17-01-0005	Alameda	PDA Planning	use						
17-01-0006	Alameda	Minor Roadway Expansions	This category includes roadway capacity increasing projects (new roadways or widening/extensions of existing roadways)					Yes	
			on minor roads such as Clement Avenue, Mariner Square, Mitchell Street, Scarlett Drive, Stoneridge Drive, Kato Road						
			This category includes projects that improve roadway, intersection, or interchange operations, ITS, as well as other						
17-01-0007	Alameda	Roadway Operations	transportation system management					Yes	
			This category includes minor projects that improve or complement existing transit operations including but not limited to						
17-01-0008	Alameda	meda Minor Transit Improvements	projects such as rapid bus service in Alameda Point, the Bernal Park and Ride, Line 51 project completion and capital					Yes	
			replacement, Newark Transit Station improvements, and Dumbarton Corridor Area Transportation Improvements						
17-01-0009	Alameda	New Alameda Point Ferry Terminal	Provide for new ferry terminal at Seaplane Lagoon		Yes	Yes	Yes		
		I-680 Southbound Express Lanes (SR-237 to SR-	To upgrade the existing toll system for the I-680 southbound express lane project. Additionally, it would also result in		163	103	103		
17-01-0014	Alameda	84) Upgrades	upgrades to the existing pavement for a near continuous access express lanes facility.						
		84) Opgrades	Project replaces the substandard 7th St. roadway & pedestrian underpass at the north end of Railport Oakland Intermodal						
17-01-0015	Alameda	7th Street Grade Separation East						Yes	
17 01 0015	Alameda		Yard (RO-IY). The new, depressed roadway allows for new rail crossings to improve connections to the future OHIT IY and					103	
			project completes a missing segment of the Bav Trail.  Constructs public improvements for trade, logistics and ancillary maritime services that promote cleaner modes of						
17-01-0016	Alamoda	Oakland Army Base transportation infrastructure							
17-01-0010	Alameua	improvements	transportation, efficient goods movement, congestion relief on countywide freight corridors, new jobs, and fulfills a						
			mandate to reduce truck trips through the West Oakland community.  OHIT consists of 3 phases. Phase 1, for the lead, support and manifest tracks, is under construction. Phase 2 has two						
17-01-0017	Alamoda	Outer Harbor Intermodal Terminal (OHIT) Phases						Yes	
17-01-0017	Alaineua	2 and 3	intermodal tracks; Phase 3 has six intermodal tracks and electric cranes. The Project enables a shift of cargo from truck to					163	
			rail to maximize the Port's operational potential.  The Project creates a new elevated intersection at 7th & Maritime Streets, and provides new rail access between the						
17.01.0010	Ala	7th Street Conda Compating Mart	•					V	
17-01-0018	Alameda	7th Street Grade Separation West	Oakland Army Base and the Oakland International Gateway. The Project shifts cargo from truck to rail, reduces truck					Yes	
			congestion and emissions, and improves public access.						
47.04.0040		LEGG Later and Consider Adult 19 (ICAA)	This project implements multiple traffic operation systems and strategies that will address the challenges of traffic			V	V	V	
17-01-0019	Alameda	I-580 Integrated Corridor Mobility (ICM)	congestion in the corridor. The project will install new and upgrade existing corridor management elements along Interstate		Yes	Yes	Yes		
			580. Full ICM depends on extending North Canvons Parkway to Dublin Boulevard (RTPID 17-01-0048)						
		SR-262 Mission Boulevard Cross Connector	This project will increase mobility between I-680 and I-880 by widening Mission to 3 lanes in each direction throughout						
17-01-0020	Alameda	Improvements	the I-680 interchange, rebuild the NB and SB 680 on and off ramps, and potentially grade separate Mission Blvd. from		Yes	Yes	Yes	Yes	
			Mohave Dr. and Warm Springs Blvd.						
17-01-0021	Δlameda	I-880 Whipple Road Interchange Improvements	Full interchange improvements at Whipple Road/l-880, including northbound off-ramp, surface street improvements and		Yes	Yes	Ves	Yes	
17 01 0021	Alameda	1 000 Willippie Rodd interendinge improvements	realignment		163	103	103	165	
17-01-0022	Δlameda	Outer Harbor Turning Basin	The project will upgrade the existing Outer Harbor Turning Basin (OHTB) at the Port of Oakland from 1,650' to 1,920' in						
1. 01 0022	, admicad	·	diameter to handle ships up to 1.320' long.						
17-01-0023	Δlameda	I-880 Industrial Parkway Interchange	Reconstruct the I-880/Industrial Parkway interchange to provide a northbound off-ramp and a southbound HOV bypass		Yes	Yes	Voc	Yes	
17-01-0023	Alameua	Reconstruction	lane on the southbound loop off-ramp. Reconstruct the bridge over I-880.		163	163	162	153	
			Reconstruct interchange to widen A Street from 5 lanes to 6 lanes and add bike lanes, and provide additional lane capacity						
17-01-0024	Alameda	I-880 A Street Interchange Reconstruction	for potential future freeway widening. Project also involves modifying signals and reconfiguring intersections to improve		Yes	Yes	Yes	Yes	
			truck-turning maneuvers.		الرياس	البديور	<u> </u>		
			This project will upgrade and improve the 4.5 mile long dike protecting OAK, terminal and other facilities, roadways, transit						
17-01-0025	Alameda	Oakland International Airport Perimeter Dike	services & trails connecting Alameda and San Leandro. Includes seismic stabilization, FEMA compliance, and protection						

			Complete and Operational By:					
RTPID	County/ Sponsor	Title	Description	2020	2030	2040	Included in the Model?	Referenced in the 2017 TIP
17-01-0026	Alameda	Minor Freight Improvements Programmatic	This program includes projects that improve freight operations and reduce impacts of freight activity. This includes but is not limited to railroad quiet zones, multimodal safety projects at crossings, freight corridor upgrades, ITS improvements, terminal lighting, seismic monitoring, rail connections between Oakland and Niles Subdivisions, truck parking facilities, rail platforms, and other projects that would implement the Alameda CTC Goods Movement plan.					Yes
17-01-0027	Alameda	Middle Harbor Road Improvements	This project identifies & implements solutions to the traffic circulation issues on Middle Harbor Rd. Solutions may include dedicated queue or turn lanes, signalization, and relocation or reconfiguration of terminal gates and recommendations for Adeline St. Bridge reconfiguration as appropriate.					
17-01-0028	Alameda	I-580/I-680 Interchange: Project Development and Phase 1 Short-term Operational Improvements	Improve capacity, operations and safety at the interchange, primarily in the westbound direction approaching the interchange. This project includes the Phase 1 short-term operational improvements.		Yes	Yes	Yes	Yes
17-01-0029	Alameda	SR-84/I-680 Interchange Improvements and SR-84 Widening	Construct interchange improvements for the Route 84/I-680 Interchange, widen Route 84 from Pigeon Pass to I-680 and construct aux lanes on I-680 between Andrade and Route 84.		Yes	Yes	Yes	Yes
17-01-0030	Alameda	I-880 Broadway/Jackson Interchange Improvements	The project proposes to improve connectivity between I-880/I-980 and Alameda and Oakland. Improvements include reconfiguration of existing ramps, demolition of existing ones, and construction of new ramps.		Yes	Yes	Yes	Yes
17-01-0031	Alameda	I-880 at 23rd/29th Avenue Interchange Improvements	Provide improvements to NB I-880 at 23rd and 29th Avenue interchange by improving the freeway on- and off-ramp geometrics, replacing the overcrossings, and modifying local streets, landscape enhancement, and construction of a soundwall.	Yes	Yes	Yes	Yes	Yes
17-01-0032	Alameda	SR-84 Widening (Ruby Hill Drive to Concannon Boulevard)	The Route Expressway - South Segment involves widening a 2.4 mile section of SR 84 (Isabel Ave) from Ruby Hill Drive to Concannon Boulevard from two lanes to four lanes.	Yes	Yes	Yes	Yes	Yes
17-01-0033	Alameda	I-580 Vasco Road Interchange Improvements	Modify I-580/Vasco Rd interchange. Widen I-580 overcrossing and add new loop ramp in southwest quadrant. Includes widening Vasco Road to 8 lanes between Northfront Road and Las Positas Road and other local roadway improvements.		Yes	Yes	Yes	
17-01-0034	Alameda	I-580 Greenville Road Interchange Improvements	Construct a new interchange at I-580/Greenville Road to replace the existing interchange. Project will include widening the undercrossing to provide six lanes, and constructing ramps to achieve a modified partial cloverleaf interchange design.		Yes	Yes	Yes	
17-01-0035	Alameda	I-580 First Street Interchange Improvements	Reconstruct and modify the I-580/First Street interchange into partial cloverleaf design with 6-lanes on First Street over I-580.		Yes	Yes	Yes	
17-01-0036	Alameda	SR-92/Clawiter Road/Whitesell Street Interchange Improvements	The project would reconstruct the SR-92/Clawiter Rd interchange to create the SR-92/Whitesell St interchange, addressing truck traffic access needs by: reconfiguring Clawiter/SR 92 interchange, creating new access to SR 92 at Whitesell St, and consolidating access for these two local roads.		Yes	Yes	Yes	Yes
17-01-0037	Alameda	Ashby I-80 Interchange with Bicycle and Pedestrian Ramps	Reconstruct the Ashby Avenue interchange, including construction of a new bridge to replace existing bridges, a roundabout interchange, and bicycle/pedestrian access over the I-80 freeway at the Ashby-Shellmound interchange.					Yes
17-01-0038	Alameda	I-580 Interchange Improvement at Hacienda/Fallon Road - Phase 2	1-580/Fallon Rd I/C Improvements (Phase 2): Reconstruct overcrossing to add lanes I-580 Hacienda Dr I/C Improvements: Reconstruct overcrossing to add lanes		Yes	Yes	Yes	Yes
17-01-0039	Alameda	I-580 SR-84/Isabel Interchange Improvements Phase 2	Complete ultimate improvements at I-580/Isabel/State Route 84 Interchange to provide 6-lanes over I-580 at the Isabel/State Route 84 Interchange and 4-lanes over I-580 at the Portola Avenue flyover.		Yes	Yes	Yes	
17-01-0040	Alameda	I-80 Gilman Street Interchange Improvements	The proposed project is located in northwest Berkeley and will reconfigure the I-80/Gilman interchange. The limits for the freeway and ramp traffic operations would include I-80 from east of Buchanan Street to west of University Avenue.					Yes
17-01-0041	Alameda	I-880 Winton Avenue Interchange Improvements	This project proposes to modify the existing Winton Avenue/I-880 cloverleaf interchange to a partial cloverleaf interchange, implement Complete Street per Caltrans HDM and provide direct access to Southland Mall.		Yes	Yes	Yes	Yes
17-01-0042	Alameda	I-680 Overcrossing Widening and Improvements (at Stoneridge Drive)	Widen Stoneridge Drive overcrossing at I-680 constructing third westbound lane		Yes	Yes	Yes	
17-01-0043	Alameda	42nd Ave & High St Access Improvement at I-880 On/Off Ramp	Adjacent I-880/High St, project will widen and extend existing local roads; improve vehicles level of service, pedestrian & ADA accessibility, access to ramps/Alameda; expand the region's bike route; eliminate circuitous traffic and congestion near I-880. promote redevelopment in the Estuary Area.	Yes	Yes	Yes	Yes	Yes
17-01-0044	Alameda	I-680 Sunol Interchange Modification	Signalize Sunol @ I-680 Interchange ramps and widen Southbound on ramp	Yes	Yes	Yes	Yes	
17-01-0045	Alameda	Santa Rita Road I-580 Overcrossing Widening	Widen Southbound Santa Rita Road overcrossing at I-580 constructing third southbound through lane at Pimlico Drive and second on ramp lane to I-580 eastbound.		Yes	Yes	Yes	
17-01-0046	Alameda	Coliseum City Transit Hub	The project is a consolidated multi-modal transit hub at the existing Coliseum BART station and Amtrak Station for patrons of the future Coliseum City Transit-Oriented Development. Includes pedestrian concourse and replacement for 1000 BART parking spaces which may be shared with other uses.					
17-01-0047	Alameda	I-880 to Mission Boulevard East-West Connector	Improved east-west connection between I-880 and Route 238 (Mission Blvd.) comprised of a combination of new roadways along preserved ROW and improvements to existing roadways and intersections along Decoto Road, Fremont Boulevard. Paseo Padre Parkway. Alvarado-Niles Road and Mission Boulevard.		Yes	Yes	Yes	Yes
17-01-0048	Alameda	Dublin Boulevard - North Canyons Parkway Extension	This project will update the currently planned project by incorporating multimodal travel, and construct the street extension to connect Dublin Blvd. in Dublin with North Canyons Parkway in Livermore at Doolan Road. The existing RTP project lacks the current State, regional, and local priorities. This project was carried forward from RTPIDs 21473, 240392.		Yes	Yes	Yes	Yes
17-01-0049	Alameda	Fruitvale Avenue (Miller Sweeney) Lifeline Bridge Project	Replace the existing vehicular bridge with one structure that can provide the only Lifeline access from Alameda. Provide dedicated transit lanes, bike lanes, median and sidewalks.					

				Complete an	d Operational B	<b>/</b> :		
RTPID	County/ Sponsor	Title	Description	2020	2030	2040	Included in the Model?	Referenced in the 2017
17-01-0050	Alameda	SR-84 Mowry Avenue Widening (Peralta Blvd to Mission Blvd)	Widen Mowry Ave from Peralta Blvd to Mission Blvd (State Route 84) from two to four lanes and install bike lanes and sidewalks on both sides of the street.		Yes	Yes	Yes	
17-01-0051	Alameda	Tassajara Road Widening from N. Dublin Ranch Drive to City Limit	This project will widen Tassajara Road from existing 2 lanes to 4 lanes between N/ Dublin Ranch Drive to City limit with C C County. It would add new bike lanes, construct/upgrade bus stops, and add missing sidewalks, ADA ramps, curb and gutter. Traffic signals will be upgraded.		Yes	Yes	Yes	
17-01-0052	Alameda	Auto Mall Parkway Widening and Improvements	Widen Auto Mall Parkway from four lanes to six lanes between I880 and I680 including intersection improvements and widening of the Auto Mall bridge over UPRR.		Yes	Yes	Yes	
17-01-0053	Alameda	Dougherty Road Widening	This project will complete 1.83 mile of widening of Dougherty Rd. from 4 lanes to 6 lanes from Dublin Blvd. to the county line. Some of the improvements include; class II bike lanes, landscaped median islands, street lighting, traffic signal modifications, and 1.4 miles of Bike/Ped. Class I trail.	Yes	Yes	Yes	Yes	Yes
17-01-0054	Alameda	Union City Boulevard Widening (Whipple to City Limit)	Widen Union City Boulevard to three travel lanes in each direction from Whipple Road to the City limits with Hayward.		Yes	Yes	Yes	
17-01-0055	Alameda	SR-84 Peralta Boulevard Widening (Fremont Blvd to Mowry Ave)	This project will widen Peralta Blvd (State Route 84) to four lanes with continuous bike lanes and sidewalks on both sides of the road from Fremont Blvd to Mowry Ave.		Yes	Yes	Yes	
17-01-0056	Alameda	Thornton Avenue Widening (Gateway Boulevard to Hickory Street)	The project will widen this undivided two-lane section of Thornton Avenue to a four-lane divided arterial street.		Yes	Yes	Yes	
17-01-0057	Alameda	Dublin Boulevard Widening - Sierra Court to Dublin Court	This project proposes to widen Dublin Boulevard from Sierra Court to Dublin Court in the westbound direction from two to three lanes in the City of Dublin. This project also includes the construction of Class II bike lanes.	Yes	Yes	Yes	Yes	Yes
17-01-0058	Alameda	Irvington BART Station	Construct a new BART station in Irvington PDA in Fremont on Osgood Road near Washington Boulevard as called for in the 2014 Alameda County Transportation Expenditure Plan		Yes	Yes	Yes	
17-01-0059	Alameda	Union City Intermodal Station Phase 4	Phase 4 is an at grade intermodal station to serve both AMTRAK, ACE and future Dumbarton Rail with elevated tracks and passengers platforms.					
17-01-0060	Alameda	East Bay BRT	A 9.5 mile BRT line from downtown Oakland to the San Leandro BART station on International Blvd and East 14th St. with 80% dedicated lanes; 27 new hybrid buses; 34 level-boarding platform stations; real time arrival information; and transit signal priority. It also includes parking mitigations.	Yes	Yes	Yes	Yes	Yes
17-01-0061	Alameda	Ralph Appezzato Memorial Parkway BRT	To create BRT infrastructure between Webster Street and the Alameda Point PDA, connecting future residents and workers on the former base (as well as existing Alameda residents) to downtown Oakland and BART via Webster Street Tube. The BRT's Alameda term	Yes	Yes	Yes	Yes	

				Complete and	Operational E			
RTPID	County/ Sponsor	Title	Description	2020	2030	2040	Included in the Model?	Referenced in the 2017 TIP
17-01-0062	Alameda	BART to Livermore/ACE Project Development and Construction Reserve	BART is preparing a project-level Environmental Impact Report evaluating five alternatives for the BART to Livermore Extension Project. BART extension to Isabel Avenue, DMU/EMU to Isabel Avenue, Express Bus/BRT, Enhanced Bus, and Nobuild.					Yes
17-01-0063	Alameda	Broadway Shuttle Expansion	Planning and environmental analysis of the Broadway Shuttle Expansion project which seeks to extend the shuttle route and service hours, and upgrade the project to an Enhanced Bus or Electric Streetcar line to enhance transit circulation and mobility, and catalyze mixed-use TOD and economic develop					
17-01-0064	Alameda	Additional Local Road Preservation/Rehab	Additional funding for local streets and roads maintenance in Oakland from the City of Oakland Measure KK (Nov. 2016 ballot measure)					
17-02-0001	Contra Costa	Access and Mobility Program	This category includes projects that improve access and mobility for people with disabilities, low-income residents, and seniors, such as West County Low-Income School Bus Program, paratransit through Contra Costa County, information and outreach projects, dial-a-ride, guaranteed ride home, non-operational transit capital enhancements (i.e. bus shelters), local shuttles. lighting and security projects, and discounted transit passes.					Yes
17-02-0002	Contra Costa	Innovative Transportation Technology	This category includes projects that would implement technological advances for transportation such as connected vehicle, autonomous vehicle, and other innovations.					
17-02-0003	Contra Costa	Bicycle and Pedestrian Program	Projects in this category are new bicycle (on-street and off-street) and pedestrian facilities, and facilities that connect existing network gaps, such as Lamorinda Bicycle and Pedestrian Program, Wildcat Creek Trail, and Contra Costa County's Safe Routes to School Program					Yes
17-02-0004	Contra Costa	County Safety, Security and Other	Projects in this category address safety, security and other needs such as Lone Tree Way Undercrossing, Marsh Creek Road Curve Realignment, Cutting/Carlson grade crossing improvements, San Pablo Avenue overcrossing, Vasco Road safety improvement, and Viera Avenue Realignment					Yes
17-02-0005	Contra Costa	Multimodal Streetscape	Projects in this category implement complete streets improvements to roadways throughout Contra Costa County, such as on San Pablo Avenue, near the Del Norte and Concord BART stations, and in PDAs.					Yes
17-02-0007	Contra Costa	Minor Roadway Expansions	Funds future widening and extensions of non-regionally significant roadways such as John Muir Parkway, Slatten Ranch Road, James Donlon Blvd, Hillcrest Avenue, Sand Creek Road, San Jose Avenue and other roads throughout Contra Costa County					Yes
17-02-0008	Contra Costa	Roadway Operations	Projects in this category improve roadway operations through technology and management systems on roads throughout Contra Costa County such as Clayton Road, Treat Boulevard, Contra Costa Boulevard, St. Mary's Road, Alhambra Avenue, Mt. Diablo Boulevard, roads in downtown Lafavette and Gateway/Lamorinda Traffic Program					Yes
17-02-0009	Contra Costa	Minor Transit Improvements	Projects in this category improve or complement existing transit operations through rolling stock, park and ride lots, express bus service expansion, technology upgrades, bus transit preferential measures, eBART support service and school bus programs					Yes
17-02-0010	Contra Costa	SR4 Integrated Corridor Mobility	SR4 Integrated Corridor Mobility from I-80 to SR160, including adaptive ramp metering, advanced traveler information, arterial management system, freeway management system, connected vehicle applications		Yes	Yes	Yes	Yes
17-02-0011	Contra Costa	I-80 ICM Project Operations and Maintenance	I-80 Integrated Corridor Mobility (ICM) Project Operations and Management - Local Portion - Maintenance in Contra Costa; This project will implement Adaptive Ramp Metering (ARM) and Active Traffic Management (ATM) strategies will be employed to reduction congestion and provide incident management capabilities.	Yes	Yes	Yes	Yes	
17-02-0012	Contra Costa	I-680 Northbound Managed Lane Completion through 680/24 and Operational Improvements between N. Main and Treat Blvd	I-680 carpool lane completion thru 680/24 interchange and operational Improvements between N. Main and Treat Blvd		Yes	Yes	Yes	Yes
17-02-0013	Contra Costa	I-680 Northbound HOV lane extension between N. Main and SR-242	Provides an HOV lane in the northbound direction between N. Main and SR242, which will shorten a gap in the HOV network which currently exists between Livorna and SR242.		Yes	Yes	Yes	Yes
17-02-0014	Contra Costa	Kirker Pass Road Northbound Truck Climbing Lane, Clearbrook Drive to Crest of Kirker Pass Road	This project will add NB truck climbing lane from Clearbrook Drive in the City of Concord to a point 1,000 beyond the crest of Kirker Pass Road. The addition will include a 12-foot dedicated truck climbing lane and a Class II bike lane within an 8-foot paved shoulder.	Yes	Yes	Yes	Yes	Yes
17-02-0015	Costa	Vasco Road Byron Highway Connector Road	New road between Vasco Road and Byron Highway that increases access to the Byron Airport. Road will be 1 lane per direction with at grade intersections at both end. Project is formerly named: SR-239: Airport Connector			Yes	Yes	Yes
17-02-0016	Costa	. ,	Construct on and off-ramp for SR 242 at Clayton Road		Yes	Yes	Yes	Yes
17-02-0017	Contra Costa	SR-239 Feasibility Studies and Project Development	Environmental and design study to construct a new State Route connecting SR4 to Interstates 205/580 near Tracy. Route alignment is not yet defined.					Yes
17-02-0019	Contra Costa	I-680/SR4 Interchange Improvements - Phases 1-3	Improve I-680/SR4 interchange by implementing: direct connectors for NB I-680 to WB SR4 (Ph1) & WB SR4 to SB I-680 (Ph2), & widening SR4 btw SR242 & Morello from 2 to 3 lanes per direction (Ph3). The 2-lane direct connectors will replace a single lane loop ramp & a single lane diagonal ramp, respectively.		Yes	Yes	Yes	Yes
17-02-0020	Contra Costa	SR-4 Operational Improvements - Initial Phases	Various operational improvements on SR-4 between SR-242 and Bailey Road, including adding auxiliary lanes in strategic locations along this corridor		Yes	Yes	Yes	Yes
17-02-0021	Contra Costa	Reconstruct I-80/San Pablo Dam Road Interchange	Phase 1 includes relocating El Portal Dr. on-ramp to WB I-80 to the north, extending the auxiliary lane along WB I-80 between San Pablo Dam Rd off-ramp and El Portal Dr on-ramp, and reconstructing the Riverside Ave pedestrian overcrossing. Phase 2 includes modifications to McBryde and SPDR I/C & Includes provisions for bicyclists and pedestrians on San Pablo Dam Rd.		Yes	Yes	Yes	Yes

				Complete and Operational By:				
RTPID	County/ Sponsor	Title	Description	2020	2030	2040	Included in the Model?	Referenced in the 2017 TIP
17-02-0022	Contra Costa	I-680 Southbound HOV Lane between N. Main and Livorna	Through the I-680/SR 24 Interchange, this project adds an HOV lane on I-680 SB, through minor widening and restriping to narrower lanes. Existing number of mixed flow lanes will be kept the same.	Yes	Yes	Yes	Yes	Yes
17-02-0023	Contra	State Route 4 Widening and Balfour Road IC Construction	Construct SR4 Bypass interchange at Balfour Rd and Widen SR4 from 2 to 4 lanes.	Yes	Yes	Yes	Yes	Yes
17-02-0024	Contra	I-80/SR-4 Interchange Improvements - New Eastbound Willow Avenue Ramps	New SR4 eastbound offramp and onramp at Willow north of Palm Avenue and removal of Willow Hook Ramps		Yes	Yes	Yes	
17-02-0026	Contra	I-80/Central Avenue Interchange Modification - Phases 1 & 2	Construct new signals and changeable message signs to redirect I-80 westbound on-ramp traffic during weekend peak periods to I-580, connect Pierce Street to San Mateo Street to relocate the traffic signal at Pierce Street/Central Avenue to the San Mateo Street/Central Avenue intersection, and construct other necessary improvements.		Yes	Yes	Yes	Yes
17-02-0027	Contra Costa	Construct Additional Auxiliary Lanes on I-680 - South of I-680/SR-24 Interchange	Additional I-680 NB and SB auxiliary lanes south of I-680/SR 24 Interchange, including the following locations: Alcosta Road to Bollinger Canyon Road; El Cerro Blvd to El Pintado Road; El Pintado Road to Stone Valley Road; Stone Valley Road to Livorna Road: and Livorna Road to Rudgear Road.	Yes	Yes	Yes	Yes	
17-02-0028	Contra Costa	I-80 Eastbound and Westbound Pinole Valley Road On-ramp Improvement	TO LIVOTHA KOAD: AND INVOTHA KOAD TO KUGREAF KOAD.  Improve conditions for merging onto the I-80 mainline from the eastbound and westbound Pinole Valley Road on-ramps to address vehicles accelerating uphill after stopping at ramp meter.		Yes	Yes	Yes	
	Contra	Eastbound SR-24: Construct Auxiliary Lane,	Construct auxiliary lane along eastbound Highway 24 from on-ramp at Wilder Road to downtown Orinda off-ramp at					
17-02-0029	Costa Contra	Wilder Road to Camino Pablo Widen Brentwood Boulevard - Havenwood Way	Moraga Way/Camino Pablo/Brookwood Road  Project would widen Lone Tree Way from 2 to 4 lanes for approximately 2400 linear feet. It also includes bike lanes,		Yes	Yes	Yes	
17-02-0030	Costa	to north city limit; and Chestnut to Fir	median islands, curb, gutter, sidewalk street lights and landscaping.		Yes	Yes	Yes	Yes
17-02-0031	Contra	Widen Willow Pass Road, Lynwood Drive to SR 4	Widen Willow Pass Road from Lynwood Drive to State Route 4 from two lanes to four lanes and implement Complete		Yes	Yes	Yes	-
17-02-0032	Costa	Widen Ygnacio Valley Road-Kirker Pass Road,	Streets Improvements Widen Ygnacio Valley Road from Michigan Blvd to Cowell Road from four lanes to six lanes and implement Complete		Yes	Yes	Yes	Yes
17-02-0033	Costa Contra	Cowell to Michigan Widen Camino Tassajara Road, Windemere to	Streets improvements Widen Camino Tassajara Road from 2-lanes to 4-lanes, including 8-foot paved shoulders and Class II bike lanes in both		Yes	Yes	Yes	Yes
17-02-0033	Costa	County Line	directions from Windemere Parkway to the Alameda/Contra Costa County Line.		163	163	163	163
17-02-0034	Contra Costa	West Leland Road Extension	Construct new 4-lane arterial roadway with raised median, class 2 bike lanes, and sidewalks from San Marco Boulevard to Willow Pass Road, with a design speed of 55 mph.	Yes	Yes	Yes	Yes	
17-02-0035	Contra Costa	Lone Tree Way Widening	Widen Lone Tree Way to 4-lanes in order to match section west of O'Hara Avenue.		Yes	Yes	Yes	Yes
17-02-0036	Contra	Pittsburg-Antioch Highway Widening	Widen existing 2-lane arterial roadway to 4-lane arterial with turning lanes at appropriate locations.	Yes	Yes	Yes	Yes	
17-02-0037	Contra Costa	Widen Main St, SR 160 to Big Break Rd	Widen Main Street from Highway 160 to Big Break Road from 4 lanes to 6 lanes.		Yes	Yes	Yes	
17-02-0038	Contra Costa	Main Street Bypass	Construct Main Street Downtown Bypass road between Vintage Parkway and 2nd Street.	Yes	Yes	Yes	Yes	
17-02-0039	Contra Costa	Hercules Train Station - All Phases	Implement all phases of the Hercules Train Station including extending John Muir Parkway with box culvert over North Channel and Bayfront Boulevard with bridge over Refugio Creek, eliminating gap in the Bay Trail West Segment by installing new trail connecting to new rail station, relocating fuel oil & fiber optic lines, constructing transit loop promenade and civic plaza.constructing parking structure, and conducting track/signal work		Yes	Yes	Yes	Yes
17-02-0040	Contra Costa	Martinez Intermodal Project: Phase 3	Constructs Martinez Intermodal Station (Phase 3), which includes an additional 425 spaces and auto/ped bridges (on top of planned 200 interim spaces).					
17-02-0041	Contra Costa	Privately Run Ferry Service including Small-Scale (non-WETA complying) Landside Improvements from Antioch, Martinez, and Hercules to San Francisco	Implement new ferry service from Antioch, Martinez, and Hercules to San Francisco. Project cost includes landside improvements and privately run ferry service, which would be provided at a lower cost than standard WETA service. Ferry service is only included in the Plan from 2020 to 2035.	Yes	Yes		Yes	
17-02-0042	Contra Costa	Richmond-San Francisco Ferry Service	Implements ferry service from Richmond to San Francisco as identified in the Water Transit Authority's Implementation and Operations Plan.	Yes	Yes	Yes	Yes	Yes
17-02-0043	Contra	BART Capacity, Access and Parking Improvements	Includes projects that improve BART station capacity and implement access and parking improvement at Contra Costa BART station					Yes
17-02-0044	Contra	Landside Improvements for Richmond Ferry	Construct landside improvements for Richmond ferry service, including expanded parking.					
17-02-0045	Contra	Service  El Cerrito del Norte BART Station Modernization, Phase 1	Project will provide improvements including, but not limited to: expansion of the paid area of the station, including a new station agent booth and new fare gates new elevators and stairwells within the paid area providing access to the platform new passenger restrooms, new public art installations					
17-02-0046	Contra Costa	Civic Center Railroad Platform Park & Ride Complex	Installations The proposed project is the construction of an approximately 800-foot train platform along the San Joaquin Service line, which would be located north of Main Street in Oakley, between 2nd Street and O'Hara Avenue. Approximately 300 surface parking spaces, distributed in two parking lots to avoid one large surface lot off Main Street, will be included to support Park & Ride activities as well as future train riders.		Yes	Yes	Yes	Yes
17-02-0047	Contra Costa	East County Rail Extension (eBART), Phase 1	Construction of rail extension eastward from Pittsburg-Bay Point BART station with Phase 1 terminus at Hillcrest Avenue in Antioch.	Yes	Yes	Yes	Yes	Yes

				Complete and	Operational E			
RTPID	County/ Sponsor	Title	Description	2020	2030	2040	Included in the Model?	Referenced in the 2017 TIP
17-02-0049	Contra Costa	West County High Capacity Transit Investment Study Implementation - Phase 1	Environmental, engineering and initial implementation work associated with the recommendations from the study.					
17-02-0050	Contra Costa	Brentwood Intermodal Transit Center	This project is a PNR facility in the City of Brentwood providing a transit connection to the current eBART terminus in Antioch. Tri-Delta transit would provide direct bus service from this facility which could serve as a future eBART station site in the future.		Yes	Yes	Yes	
17-02-0051	Contra Costa	I-680 Transit Improvements including Express Bus Service, ITS components, and Park & Ride Lots	I-680 Transit Improvements including Express Bus Service, ITS components, and Park & Ride Lots along the I-680 corridor from Dublin to Martinez		Yes	Yes	Yes	
17-02-0052	Contra Costa	Widen San Ramon Valley Boulevard from 2 to 4 lanes - Jewel Terrace to Podva Road	Widen San Ramon Valley Boulevard from 2 to 4 lanes - Jewel Terrace to Podva Road	Yes	Yes	Yes	Yes	Yes
17-03-0001	Marin	Bicycle and Pedestrian Program	Projects in this category are new bicycle (on-street and off-street) and pedestrian facilities, and facilities that connect existing network gaps throughout Marin County					Yes
17-03-0002	Marin	Climate Program: TDM and Emission Reduction Technology	Projects in this category implement strategies and programs that reduce emissions, encourage alternative transportation modes, and manage transportation demand including but not limited to projects such as TDM program implementation, parking management. local area shuttle and paratransit services					
17-03-0003	Marin	County Safety, Security and Other	Projects in this category address safety and security needs including safe routes to school and coastal flood mitigation projects					
17-03-0004	Marin	Roadway Operations	Projects in this category improve roadway operations through technology and management systems on roads throughout Marin County including Sir Francis Drake and other local corridor enhancements					Yes
17-03-0005	Marin	Minor Transit Improvements	Projects in this category improve or complement existing transit operations through transit management systems, bus maintenance facility relocation, local bus and ferry service expansion, countywide bus stop improvements and access improvements to SMART stations, among other bus transit capital and facility projects					Yes
17-03-0006	Marin	Implement Marin Sonoma Narrows HOV Lane and corridor improvements Phase 2 (Marin County)	Extend US 101 HOV lane from Atherton Avenue to Marin/Sonoma County line in the northbound direction and from Rowland Boulevard to Marin/Sonoma County line in southbound direction. This project will complete the HOV lane system in Marin County from Richardson Bay Bridge to Marin/Sonoma County line.		Yes	Yes	Yes	Yes
17-03-0007	Marin	US 101/580 Interchange Direct Connector - PAED	Study, design and connection for a two lane direct connector northbound US 101 to eastbound HWY 580. The project would entail PSR, PAED and construction of a direct freeway to freeway interchange instead of local arterials. Study includes 580 westbound to south US 101.					
17-03-0008	Marin	Tiburon East Blithedale Interchange - PAED	Planning and environmental assessment of alternatives to improve the US 101/Tiburon Boulevard interchange Shift eastbound lane reduction 1,000 feet to the east on SFD and Improve shoulders from Larkspur Landing Circle to					
17-03-0009	Marin	Access Improvements to Richmond San Rafael Bridge	Anderson Drive. Improve bicycle access from Anderson Drive to Main Street. Add additional thru capacity at Bellam Boulevard off ramp from northbound 101 eastbound Interstate 580. Widen northbound Bellam off-ramp from US 101 to two lanes.	Yes	Yes	Yes	Yes	
17-03-0010	Marin	Highway Improvement Studies	Operational and capacity enhancement studies to address safety, sea level rise, and congestion on US 101, HWY 1 and HWY 37. primarily focused on Interchange and ramp modifications as well as mainline improvements. PSRs level studies are funded. PAED and advanced outreach flexibility.					
17-03-0011	Marin	Widen Novato Boulevard between Diablo Avenue and Grant Avenue	Widen Novato Blvd. between Diablo Ave. and Grant Ave. to accommodate future growth and enable roadway system to operate safely and efficiently, per City's General Plan.		Yes	Yes	Yes	Yes
17-03-0012	Marin	Sir Francis Drake Boulevard/Red Hill Avenue/Center Boulevard (known as "The Hub") - project development	Alternatives analysis, environmental and design of interchange improvements to this congested intersection. This study will include the study of a potential roundabout and improvements to this major arterial.					
17-03-0013	Marin	San Rafael Transit Center (SRTC) Relocation Project	This project involves the full or partial relocation of the Bettini Transit Center/San Rafael Transit Center (SRTC). Relocating the existing transit center is necessary because SMART rail bi-sects the transit center, which eliminates one existing bus platform and renders the remaining platforms of the transit service unusable in whole or in part.					
17-03-0014	Marin	Larkspur Ferry Terminal Parking Garage - Planning Study	This project would provide environmental, design, engineering and construction of a parking garage to augment existing inadequate parking at the Larkspur Ferry Terminal (LFT) and improve parking, traffic and pedestrian circulation around and within LFT. The parking garage would increase parking capacity from by approximately 36%, from 1,800 to 2,450 parking spaces.					Yes
17-03-0015	Marin	SMART Downtown San Rafael to Larkspur Rail Extension	Extend rail from Downtown San Rafael 2.2 miles to Larkspur SMART Station.	Yes	Yes	Yes	Yes	Yes
17-03-0016	Marin	Multimodal Streetscape	Projects in this category implement multimodal or complete streets elements					Yes
17-04-0001	Napa	Bicycle and Pedestrian Program	Countywide bicycle network expansion, countywide bicycle network maintenance & rehabilitation, countywide pedestrian network enhancements, maintenance, rehabilitation and expansion. Also, includes countywide SRTS infrastructure and non-infrastructure projects/programs.					Yes
17-04-0002		County Safety, Security and Other	Railroad crossing safety upgrades, corridor and Safety Improvements					Yes
17-04-0003 17-04-0004		Multimodal Streetscape  Minor Roadway Expansions	Complete streets implementation and street reconstruction.  Additional road capacity and extensions including bridge construction throughout Napa County and including along					Yes
17-04-0005		Roadway Operations	Devlin Road and Eucalyptus Drive Intersection improvements and modifications, roadway capacity enhancements, including SR 221 and Soscol Avenue, and other City of Napa intersection improvements					Yes

					Complete and Operational By:			
RTPID	County/ Sponsor	Title	Description	2020	2030	2040	Included in the Model?	Referenced in the 2017 TIP
17-04-0006	Napa	Minor Transit Improvements	Enhanced and expanded transit services, improved commuter amenities, Vine transit maintenance and fueling station, transit fleet expansion, new transit and vehicle technology, improved signage and enhanced transit stops.					Yes
17-04-0007	Napa	Countywide Intelligent Transportation Systems Program	Technology and signalization integration, coordination and improvements.					
17-04-0008	Napa	State Route 29 Improvements	Construct SR29 to a 6-lane Parkway with improved conditions for all travel modes from Napa Junction Road to South Kelly Road and increase capacity in SR-29 from 4 lanes to 6 lanes in unincorporated Napa County, between South Kelly Road and SR 12 Jameson Canyon Road, as well as other operational and intersection improvements along the SR 29 corridor countwide.		Yes	Yes	Yes	
17-04-0009	Napa	Soscol Junction	Improvements at SR-29/SR-221/ Soscol Ferry Road.					Yes
17-04-0010	Napa	SR29 Gateway	Construct SR29 to 6-lanes for cars and improved conditions for other travel modes from American Canyon Road to Napa Junction Road		Yes	Yes	Yes	
17-05-0001	San Francisco	Bicycle and Pedestrian Program	Projects in this category are new bicycle (on-street and off-street) and pedestrian facilities, and facilities that connect existing network gaps, including Second Street Complete Streets project					Yes
17-05-0002	San Francisco	Climate Program: TDM and Emission Reduction Technology	Projects in this category implement strategies and programs that reduce emissions, encourage alternative transportation modes, and manage transportation demand including but not limited to projects such as TDM program implementation, parking management. local area shuttle and paratransit services					Yes
17-05-0003	San Francisco	County Safety, Security and Other	Projects in this category address safety and security needs including Vision Zero improvements at ramps, local road safety and security, India Basin roadway transportation improvements, and transit safety and security					Yes
17-05-0004	San Francisco	Multimodal Streetscape	Projects in this category implement multimodal or complete streets elements in San Francisco					Yes
17-05-0005	San Francisco	PDA Planning	This category includes planning studies supporting the region's PDA framework and connecting transportation and land use					
17-05-0007	San Francisco	Transit Preservation/Rehabilitation	This project provides additional funding to transit capital preservation and rehabilitation beyond what is included in the regional transit capital project (RTPID 17-10-0026)					
17-05-0008	San Francisco	Minor Roadway Expansions	This project implements roadway capacity changes to minor roads throughout San Francisco including Transit Center District Plan, Transbay Redevelopment Plan Street Network, Balboa Reservoir Street Network, Central SoMa Plan Network Changes, Central Waterfront/Pier 70 Street Network, Harney Way, HOPE SF Street Networks, Mission Bay, Mission Rock, Parkmerced, Schlage Lock, Treasure Island, Bayview, Rincon Hill, and along the Great Highway					Yes
17-05-0009	San Francisco	Roadway Operations	This project includes local road intersection improvements					Yes
17-05-0010	San Francisco	Minor Transit Improvements	This project includes the transit performance initiative, transit management systems, minor transit improvements, Muni fare programs, maintenance facility projects, and transit preferential improvements					Yes
17-05-0011	San Francisco	San Francisco Late Night Transportation Improvements	New routes and increased frequency for all-night regional and local bus service, including Muni, AC Transit, Golden Gate Transit, and SamTrans routes. This is a pilot for 5 years.				Yes	
17-05-0012	San Francisco	SFgo Integrated Transportation Management System	SFgo™ is San Francisco's Citywide ITS program. It identifies signalized and non-signalized intersections located along arterials and the Muni transit system and prioritizes them for ITS upgrades, such as controllers, cabinets, transit signal priority, fiber optic or wireless communications, traffic cameras, and variable message signs. Also improves arterial safety and pedestrian safety.					Yes
17-05-0013	San Francisco	Expand SFMTA Transit Fleet	This project entails future expansion of the SFMTA transit fleet and needed facilities to house and maintain transit vehicles. The purpose is to meet projected future transit demand, as indicated in the SFMTA Transit Fleet Plan. It will facilitate the future provision of additional service through the procurement of transit vehicles as well as the development of needed modern transit facilities. This also includes the expansion vehicles for Geary BRT (RTPID 17-05-0021) and does not include expansion vehicles for Central Subway. which are in RTPITD 17-05-0041.			Yes	Yes	Yes
17-05-0014	San Francisco	Muni Forward (Transit Effectiveness Project)	Includes transit priority improvements along Rapid and High Frequency transit corridors, service increases, transfer and terminal investments, overhead wire changes, and street improvements in support of Vision Zero.		Yes	Yes	Yes	Yes
17-05-0015	San Francisco	Rail Capacity Long Term Planning and Conceptual Design - All	Rail capacity long term planning and conceptual design for Muni, BART, and Caltrain. Planning and conceptual engineering phase for study of major corridor and infrastructure investments along existing and potential expansion rail corridors that either expand the system or provide significant increases in operating capacity to the existing rail system.					Yes
17-05-0016	San Francisco	Better Market Street - Transportation Elements	Improve Market Street between Steuart Street and Octavia Boulevard. Includes resurfacing, sidewalk improvements, way- finding, lighting, landscaping, transit boarding islands, transit connections, traffic signals, transportation circulation changes, and utility relocation and upgrade.		Yes	Yes	Yes	Yes
17-05-0017	San Francisco	Core Capacity Implementation - Planning and Conceptual Engineering	Advance planning and evaluation of recommendations that emerge from the Core Capacity Transit Study. Examples of projects under consideration include HOV lanes on the Bay Bridge for buses and carpools; BART/Muni/Caltrain tunnel turnbacks, crossover tracks, grade separations, or other operational improvements; and a second transbay transit crossing.					
17-05-0018	San Francisco	Downtown San Francisco Ferry Terminal  Expansion - Phase II	Expansion of berthing facilities along North Basin of Downtown San Francisco Ferry Terminal.					Yes
17-05-0019	San Francisco	Establish new ferry terminal at Mission Bay 16th Street	Establish New Ferry terminal to serve Mission Bay and Central Waterfront neighborhoods		Yes	Yes	Yes	Yes

				Complete and Operational By:				D. f
RTPID	County/ Sponsor	Title	Description	2020	2030	2040	Included in the Model?	Referenced in the 2017 TIP
17-05-0020	San Francisco	HOV/HOT Lanes on U.S. 101 and I-280 in San Francisco	Phase 1 (full implementation): Convert an existing mixed traffic lane and/or shoulder/excess ROW in each direction to HOV 3+ lanes on US 101 from SF/SM County line to I-280 interchange and on I-280 from US 101 interchange to 6th Street off ramp to enhance carpool and transit operations during peak periods.  Phase 2 (planning and environmental review only): Convert Phase 1 HOV lanes to HOT/Express Lanes. Express transit to be funded with HOT lane revenues.		Yes	Yes	Yes	Yes
17-05-0021	San Francisco	Geary Boulevard Bus Rapid Transit	Implement Geary Bus Rapid Transit (BRT) to improve service between Market Street and Point Lobos Avenue. This proposal includes dedicated bus lanes, enhanced platforms, new bus passing zones, adjustments to local bus stops, turn lane restrictions, new signalization with Transit Signal Priority, real-time arrival information, low-floor buses, and safety improvements in support of Vision Zero. Expansion vehicles are included in RTPID 17-05-0013.		Yes	Yes	Yes	Yes
17-05-0022	San Francisco	Presidio Parkway	Reconstruct Doyle Drive with standard lane widths, shoulders, and a median barrier. Reconstruct interchange at State Route 1 and State Route 101 and add an auxiliary lanes between this interchange and Richardson Avenue. Transit access will be improved through the provision of extended bus bays near Gorgas Avenue to accommodate multiple transit providers, and well defined pedestrian routes. Post 2017 costs reflect annual SHOPP contributions for operations and maintenance.	Yes	Yes	Yes	Yes	Yes
17-05-0023	San Francisco	Yerba Buena Island (YBI) I-80 Interchange Improvement	Includes two major components: 1) On the east side of the island, the I-80/YBI Ramps project will construct new westbound on- and off- ramps to the new Eastern Span of the Bay Bridge; 2) On the west side of the island, the YBI West-Side Bridges Retrofit project will seismically retrofit the existing bridge structures.	Yes	Yes	Yes	Yes	Yes
17-05-0024	San Francisco	Balboa Park Station Area - Southbound I-280 Off- Ramp Realignment at Ocean Avenue	This project will realign the existing uncontrolled southbound I-280 off-ramp to Ocean Avenue into a T-intersection and construct a new traffic signal on Ocean Avenue to control the off-ramp.	Yes	Yes	Yes	Yes	
17-05-0025	San Francisco	Balboa Park Station Area - Closure of Northbound I-280 On-Ramp from Geneva Avenue	This project would study and implement closure of the northhound L280 on-ramp from Geneva Avenue to improve	Yes	Yes	Yes	Yes	
17-05-0026	San Francisco	Bayshore Station Multimodal Planning and Design	Planning, Preliminary Engineering, and Environmental Review to re-locate the Bayshore Caltrain station and potentially extend the T-Line to the station. The project would also include inter-modal facilities and additional supporting structures and utilities.					
17-05-0027	San Francisco	Hunters Point Shipyard and Candlestick Point Local Roads Phase 1	Build new local streets within the Hunters Point Shipyard and Candlestick Point area.			Yes	Yes	Yes
17-05-0028	San Francisco	Southeast San Francisco Caltrain Station - Environmental	Planning and environmental analysis of Caltrain infill station to replace Paul Ave Station in Southeast San Francisco (e.g. Oakdale).					Yes
17-05-0029	San Francisco	Downtown Value Pricing/Incentives - Pilot, Transit Service, Supportive Infrastructure	A set of street improvements to support transit operations and cycling and pedestrian safety and comfort to support the anticipated mode shift due to the implementation of congestion pricing.		Yes	Yes	Yes	Yes
17-05-0030	San Francisco	Treasure Island Mobility Management Program: Intermodal Terminal, Congestion Toll, Transit Service. Transit Capital	New ferry service between San Francisco and Treasure Island; AC Transit service between Treasure Island and Oakland; shuttle service on-Island; bike share on-Island; priced-managed parking on-Island; Travel Demand Management program.		Yes	Yes	Yes	Yes
17-05-0031	San Francisco	Southeast Waterfront Transportation Improvements - Phase 1	Create a 5 mile multi-modal corridor of streets, transit facilities, pedestrian paths, and dedicated bicycle lanes to link the Candlestick/Hunters Point Shipyard project area to BART, T-Third light rail, Caltrain, local bus lines and future ferry service. A BRT system (included in a RTPID 17-05-0032) would use exclusive transit right-of-way, station and shelter facilities, and transit signal priority infrastructure. This project also includes express bus and enhances transit service between the Southeast Waterfront and downtown San Francisco.			Yes	Yes	Yes
17-05-0032	San Francisco	Geneva-Harney Bus Rapid Transit	Provides exclusive bus lanes, transit signal priority, and high-quality stations along Geneva Avenue (from Santos St to Executive Park Blvd), Harney Way, and Crisp Avenue, and terminating at the Hunters Point Shipyard Center. The project includes pedestrian and bicycle improvements in support of Vision Zero and connects with Muni Forward transit priority improvements west of Santos Street. This is the near-term alternative that does not rely on the full extension of Harney Way across US 101.		Yes	Yes	Yes	Yes
17-05-0033	San Francisco	Van Ness Avenue Bus Rapid Transit	Implement Van Ness Avenue Bus Rapid Transit (Van Ness BRT) to improve approximately two miles of a major north-south urban arterial in San Francisco. Project would include a dedicated lane for BRT buses in each direction between Mission and Lombard Streets. There will be nine BRT stations, with platforms on both sides for right-side passenger boarding and drop-off.	Yes	Yes	Yes	Yes	Yes
17-05-0034	San Francisco	Arena Transit Capacity Improvements	Identifies transit improvements needed to accommodate growth in Mission Bay. Improvements might include track crossovers to allow for trains to be staged; a 6-inch raised area along existing tracks; a platform extension to accommodate crowds; other trackway modifications; and a traction power study to ensure that the power grid can accommodate a large number of idling vehicles.					
17-05-0035	San Francisco	EN Trips: All Components	Implement streetscape improvements on Folsom Street between 5th and 11th Streets and on Howard Street between 4th and 11th Streets. On Folsom Street, a bi-directional cycle track, new transit bulbs and bus bulbs at intersections, and new signals would be	Yes	Yes	Yes	Yes	
17-05-0036	San Francisco	Regional/Local Express Bus to Support Express Lanes in SF	A 5-year regional/local express bus pilot to provide service to/from downtown San Francisco to/from San Francisco neighborhoods, Marin, Contra Costa, Alameda, San Mateo and Santa Clara counties to complement other freeway corridor management strategies. Some service to be funded with HOT lane revenues. See HOV/HOT Lanes on U.S. 101 and I-280 in San Francisco project. Includes vehicles.				Yes	

				Complete an	d Operational E	By:		
RTPID	County/ Sponsor	Title	Description	2020	2030	2040	Included in the Model?	Referenced in the 2017 TIP
17-05-0037	San Francisco	Parkmerced Transportation Improvements	Implements transportation improvements for the Parkmerced development including enhanced transit service, pedestrian and bicycle facilities, intersection improvements, parking management, carshare and bikehare stations  Planning and environmental analysis of extension of light rail track 2.7 miles along Geneva Avenue from the Green Railyard		Yes	Yes	Yes	Yes
17-05-0039	San Francisco	Geneva Light Rail Phase I: Operational Improvements, Planning and Environmental	to Bayshore Boulevard and then to the existing T-Third terminus at Sunnydale Station. Project would increase operational flexibility, system resiliency, and provide a southern east west rail connection. Phase included in Plan Bay Area 2040 is for non-revenue service.					
17-05-0040	San Francisco	T-Third Mission Bay Loop	Connect the rail turnouts from the existing tracks on Third Street at 18th and 19th Streets with additional rail and overhead contact wire system on 18th, Illinois and 19th Streets. The loop would allow trains to turn around for special events and during peak periods to accommodate additional service between Mission Bay and the Market Street Muni Metro.	Yes	Yes	Yes	Yes	
17-05-0041	San Francisco	T-Third Phase II: Central Subway	Extends the Third Street Light Rail line north from King Street along Third Street, entering a new Central Subway near Bryant Street and running under Geary and Stockton Streets to Stockton & Clay Streets in Chinatown. New underground stations will be located at Moscone Center, Third & Market Streets, Union Square, and Clay Street in Chinatown. Includes procurement of four LRVs.	Yes	Yes	Yes	Yes	
17-05-0042	San Francisco	Historic Streetcar Extension - Fort Mason to 4th & King	The project would extend historic streetcar service by extending either the E-line or the F-line service from Fisherman's Wharf to Fort Mason, using the historic railway tunnel between Van Ness Ave. and the Fort Mason Center. The project will seek non-transit specific funds and will seek to improve the historic streetcar operation as an attractive service for tourists and visitors.		Yes	Yes	Yes	Yes
17-06-0001	San Mateo	Bicycle and Pedestrian Program	Projects in this category are new bicycle (on-street and off-street) and pedestrian facilities, and facilities that connect existing network gaps, including but not limited to new multi-purpose pedestrian/bicycle bridges over US 101 and sidewalk gap closures					Yes
17-06-0002	San Mateo	County Safety, Security and Other	Projects in this category address safety and security needs of San Mateo County including county-wide implementation of Safe Routes to School Program					Yes
17-06-0003	San Mateo	Multimodal Streetscape	Projects in this category implement multimodal or complete streets elements, including but not limited to projects along facilities such as El Camino Real, Bay Road, Ralston Avenue, University Avenue, Middlefield Road, Palmetto Avenue, Mission Street. Geneva Avenue. and Carolan Avenue					Yes
17-06-0004	San Mateo	Minor Roadway Expansions	This category includes roadway capacity increasing projects (new roadways, widening or extensions of existing roadways) on minor roads such as Blomquist Street, California Drive, Railroad Avenue, Manor Drive, and Alameda de las Pulgas					Yes
17-06-0005	San Mateo	Roadway Operations	County-wide Implementation of non-capacity Increasing local road Intersection modifications and channelization countywide  County-wide implementation of local circulation improvements and traffic management programs countywide					Yes
17-06-0006	San Mateo	County-wide Intelligent Transportation System (ITS) and Traffic Operation System Improvements	Installation of transportation system management improvements such as Intelligent Transportation System (ITS) elements and TOS equipment throughout San Mateo County.					Yes
17-06-0007	San Mateo	Modify existing lanes on U.S. 101 to accommodate a managed lane	Modify US 101 to accommodate an Express Lane from approximately 2 miles south of the Santa Clara County Line to Grand Avenue interchange near the I-380 interchange. Work may include shoulder modification, ramp modifications, and interchange modifications to accommodate an extra lane. Work will be phased.		Yes	Yes	Yes	
17-06-0008	San Mateo	Add northbound and southbound modified auxiliary lanes and/or implementation of managed lanes on U.S. 101 from I-380 to San Francisco County line	Add northbound and southbound modified auxiliary lanes and/or implementation of managed lanes on U.S. 101 from I-380 to San Francisco County line.		Yes	Yes	Yes	Yes
17-06-0009		Improve operations at U.S. 101 near Route 92 - Phased	US 101 operational improvements near Route 92. Project may have phased construction.					Yes
17-06-0010		Improve U.S. 101/Woodside Road interchange	Modifies the Woodside Road Interchange at US 101.  Construct a new interchange on US 101 at Produce Avenue, connecting Utah Avenue on the east side of US 101 to San  Mateo Avenue on the west side of US 101. This will allow for reconfiguration of the existing southbound ramps at		Yes	Yes	Yes	Yes
17-06-0011		US 101 Produce Avenue Interchange	Produce Ave and Airport Blvd, as well incorporation of the northbound off- and on- ramps at S. Airport Blvd into the interchange design.		Yes	Yes	Yes	Yes
17-06-0012		U.S. 101 Interchange at Peninsula Avenue	Construct southbound on and off ramps to US 101 at Peninsula Ave to add on and off ramps from southbound 101.	V	Yes	Yes	Yes	
17-06-0013 17-06-0014		Reconstruct U.S. 101/Broadway interchange  Reconstruct U.S. 101/Willow Road interchange	Reconstructs the US 101/Broadway interchange.  The project proposes to reconstruct the existing US 101/Willow Road (Route 114) Interchange within the existing	Yes Yes	Yes Yes	Yes Yes	Yes Yes	Yes
17-06-0015	San Mateo	Construct auxiliary lanes (one in each direction) on U.S. 101 from Marsh Road to Embarcadero Road	Add northbound and southbound auxiliary lanes.	Yes	Yes	Yes	Yes	
17-06-0016	San Mateo	Modulimprove access to and from the west side of Dumbarton Bridge on Route 84 connecting to U.S. 101 per Gateway 2020 Study - Phased	Improve access to /from the west side of Dumbarton Bridge (Route 84 connecting to U.S. 101) per Gateway 2020 Study (Phased implementation of short term projects. Environmental phase only for long term projects).			Yes	Yes	Yes

				Complete an	nd Operational E	By:		
RTPID	County/ Sponsor	Title	Description	2020	2030	2040	Included in the Model?	Referenced in the 2017
17-06-0017	San Mateo	Route 101/Holly St Interchange Access Improvements	The proposed project would convert the existing full cloverleaf configuration to a partial cloverleaf design by eliminating two of the existing loop off-ramps of the interchange, and realign the diagonal on- and off-ramps into signalized T-intersections with local streets. A new pedestrian and bicycle over crossing will be constructed in the south side of Holly Street Interchange.	Yes	Yes	Yes	Yes	Yes
17-06-0018	San Mateo	Improve local access at I-280/I-380 from Sneath Lane to San Bruno Avenue to I-380 - Environmental only	Environmental assessment of local access improvements at the existing I-280 / I-380 interchange located in the City of San Bruno. The project would provide access to I-380 from the two main east-west secondary roads of Sneath Lane and San Bruno Avenue.					
17-06-0019	San Mateo	State Route 92-82 (El Camino) Interchange Improvement	Widen the existing ramps and reconfigure the existing interchange from a full cloverleaf to a partial cloverleaf. Pedestrian and bicycle improvements would be included as part of the project.	Yes	Yes	Yes	Yes	Yes
17-06-0020	San Mateo	Hwy 1 operational & safety improvements in County Midcoast (acceleration/deceleration lanes; turn lanes; bike lanes; pedestrian crossings; and trails)	Operational and safety improvements for vehicles, bicycles, and pedestrians, along the Highway 1 corridor between Half Moon Bay and Pacifica. This could include acceleration lanes, deceleration lanes, turn lanes, bike lanes, enhanced crossings, and trail network improvements.	Yes	Yes	Yes	Yes	
17-06-0021	San Mateo	Environmental Studies for 101/Candlestick Interchange	Planning and environmental analysis of the reconstruction of 101/Candlestick Interchange to full all-directional interchange with a single point cross street connection. Project would provide all-direction ramp movements controlled by new signalized intersections at the cross street connections. Interchange would join an improved Harney Way to the east, and would join the Geneva Avenue Extension to the west. Accommodate E/W crossing of planned BRT facility.					Yes
17-06-0022	San Mateo	Westbound slow vehicle lane on Route 92 between Route 35 and I-280 - Environmental Phase	Planning and environmental analysis of a westbound slow vehicle lane on Route 92 between Route 35 and I-280					
17-06-0023	San Mateo	Route 1 Improvements in Half Moon Bay	In Half Moon Bay, On Route 1: Improve safety and reduce congestion by providing protected left and right turn lanes, warranted traffic signals, two through lanes only at signalized intersections, bike lanes, pathways, bus stops, traffic signal interconnects, safety lighting, median and channelization improvements.		Yes	Yes	Yes	Yes
17-06-0024	San Mateo	Reconstruct U.S. 101/Sierra Point Parkway interchange (includes extension of Lagoon Way to U.S. 101)	Reconstruct a partial interchange and provide improved access to Brisbane, Bayshore Blvd and proposed Brisbane Baylands project. Lagoon Way extension connects to the reconstructed interchange and provides improved access to Brisbane, Dalv City, and the pending 600-acre Brisbane Baylands development.		Yes	Yes	Yes	
17-06-0025	San Mateo	US 101/University Ave. Interchange Improvements	On University Avenue across US-101, between Woodland Avenue and Donohoe Street; Add bike lanes and sidewalk and modify the NB and SB off-ramps to eliminate pedestrian/bicycle conflicts and improve traffic operations.					
17-06-0026	San Mateo	Implement incentive programs to support transit- oriented development	Implement an incentive programs to support transit-oriented developments in San Mateo County.					
17-06-0027	San Mateo	Implement supporting infrastructure and Automated Transit Signal Priority to support SamTrans express rapid bus service along El Camino Real	This project will institute necessary infrastructure and Automated Transit Signal Priority necessary to accommodate express rapid bus service along the length of El Camino Real from Palo Alto to Daly City.					
17-06-0028	San Mateo	Make incremental increase in SamTrans paratransit service - Phase	Expansion of curb-to-curb paratransit fleet and service for eligible users, compliant with ADA requirements, based on projected future demand.					
17-06-0029	San Mateo	Add new rolling stock and infrastructure to support SamTrans bus rapid transit along El Camino Real- Phase	This project will institute new rolling stock and infrastructure necessary to accommodate BRT along El Camino Real			Yes	Yes	Yes
17-06-0030	San Mateo	Environmental Clearance and Design of the Redwood City Ferry Terminal and Service	Planning and environmental analysis of the construction of a new ferry terminal, purchase of 3 new high-speed ferry vessels, and operation of new ferry service between Redwood City and San Francisco.					Yes
17-06-0031	San Mateo	Implement Redwood City Street Car - Planning Phase	Planning and environmental analysis of Redwood City Street Car Construction and Implementation					
17-06-0032	San Mateo	Route 1 San Pedro Creek Bridge Replacement and Creek Widening Project	Replace San Pedro Creek Bridge on CA $\bf 1$ with a longer bridge and widen the creek channel for 100 year storm flow capacity. Provide for a class $\bf 1$ multi-purpose trail on the eastern side.	Yes	Yes	Yes	Yes	
17-06-0033	San Mateo	and shoulders	Widens shoulders and travel lanes to standard widths. Straighten curves at few locations.		Yes	Yes	Yes	Yes
17-06-0034		Construct Route 1 (Calera Parkway) northbound and southbound lanes from Fassler Avenue to Westport Drive in Pacifica	The Calera Parkway project will widen Highway 1 from four lanes to six lanes, from approximately 1,500 feet south of Fassler Avenue to approximately 2,300 feet north of Reina Del Mar Avenue, a distance of 1.3 miles, and will add a 16€™ wide landscaped median between concrete barriers from San Marlo Way to Reina Del Mar Avenue		Yes	Yes	Yes	Yes
17-06-0035	San Mateo	I-280 improvements near D Street exit	Improve the on and off-ramps and approaches for I-280 near the D Street exit in Daly City					
17-06-0036	San Mateo	Widen Skyline Boulevard (Route 35) to 4-lane roadway from I-280 to Sneath Lane - Phased	Widens Skyline Blvd. (SR 35) between I-280 and Sneath Lane. It is currently the last portion of what is otherwise a four lane roadway along Skyline Blvd. The project widens approximately 1.3 miles of the roadway into four lanes.		Yes	Yes	Yes	Yes
17-06-0037	San Mateo	Widen Millbrae Avenue between Rollins Road and U.S. 101 soutbound on-ramp and resurface intersection of Millbrae Avenue and Rollins Road	Widen Millbrae Avenue between Rollins Road and US101 Southbound On Ramp and resurface the intersection of Millbrae Avenue and Rollins Road.	Yes	Yes	Yes	Yes	

				Complete and	d Operational E	By:			
RTPID	County/ Sponsor	Title	Description	2020	2030	2040	Included in the Model?	Referenced in the 2017	
17-06-0038	San Mateo	Construct a 6-lane arterial from Geneva Avenue/Bayshore Boulevard intersection to U.S. 101/Candlestick Point interchange - Environmental phase	Planning and environmental analysis of a 6-lane arterial from the Geneva Avenue at Bayshore Boulevard to 101/Candlestick Interchange. Grade separation at the Caltrain and Tunnel Ave, Class II bike lanes, on-street parking (travel lanes during peak periods), and sidewalks. Sections will be reserved for an exclusive lane BRT facility that connects to the Bayshore Multimodal Station and provides through service to BART Balboa Station.						
17-06-0039	San Mateo	Grade Separations	This project includes grade separations of the Caltrain right of way at approximately 2 to 3 high priority locations in San Mateo County, including 25th Avenue. This project is based on San Mateo County's Measure A grade separation category.						
17-06-0040	San Mateo	Extend Blomquist Street over Redwood Creek to East Bayshore and Bair Island Road	Redwood City Blomquist Street Extension and Blomquist Bridge over Redwood Creek		Yes	Yes	Yes	Yes	
17-07-0001	Santa Clara	Bicycle and Pedestrian Program	Projects in this category are new bicycle (on-street and off-street) and pedestrian facilities, and facilities that connect existing network gaps, including downtown San Jose Bike Lanes					Yes	
17-07-0002	Santa Clara	Caltrain Grade Separations	This project includes grade separations of the Caltrain right of way at priority locations throughout Santa Clara County						
17-07-0003	Santa Clara	Multimodal Streetscape	Projects in this category implement multimodal or complete streets elements throughout Santa Clara County including but not limited to Los Gatos Boulevard, Monterey Road, Shoreline Boulevard, Stevens Creek Road, Downtown Sunnyvale Complete Streets, Wedgewood Avenue, West San Carlos, and Winchester Boulevard. This category also includes intersection improvements for non-expressways in Santa Clara County.					Yes	
17-07-0004	Santa Clara	Additional Local Road Preservation/Rehab	This project provides additional funding to local streets and roads preservation and rehabilitation beyond what is included in the regional local roads maintenance project (RTPID 17-10-0022)						
17-07-0005	Santa Clara	Minor Roadway Expansions	This category includes roadway capacity increasing projects (new roadways or widening/extensions of existing roadways) on minor roads throughout Santa Clara County such as Buena Vista Avenue, bridges over US 101 in Gilroy, Blossom Hill Road, Lark Avenue, Pollard Road, Union Avenue, Butterfield Road, San Antonio Road, Charcot Avenue, King Road, Montague Expressway, San Carlos Street, Zanker Road, Coleman Avenue, Autumn Street, Winchester Boulevard, Center Avenue, DeWitt Avenue, Hill Road, Wastonville Road, Mary Avenue, and Wildwood Avenue					Yes	
17-07-0007	Santa Clara	Affordable Fare Program	Program objective is to increase ridership by reducing the cost of transit services for low-income populations including seniors, persons with disabilities, youth and students.						
17-07-0008	Santa Clara	Implement System Operations and Management Program for Santa Clara County	This program includes projects that use technology to improve operation and management of the overall transportation system. These new technologies are collectively referred as Intelligent Transportation Systems.					Yes	
17-07-0009	Santa Clara	SR 87 Technology-based Corridor Improvements	Improvements in San Jose to address mainline congestion and system reliability through the implementation of technology-based operational improvements to the freeway.						
17-07-0010	Santa Clara	Hwy. Transportation Operations System/Freeway Performance Initiative Phase 1 & 2	Implement Freeway Performance Initiative projects for Santa Clara County, which includes freeway ITS infrastructure, arterial management, incident management, emergency preparedness, and operations and maintenance of ITS infrastructure.						
17-07-0012	Santa Clara	BART Silicon Valley Extension - San Jose (Berryessa) to Santa Clara	The Berryessa Station to San Jose Extension Project would physically extend BART from the future BART Berryessa Station in San Jose to Downtown San Jose and then into Santa Clara. Project includes four new stations - Alum Rock, Downtown San Jose, Diridon, and Santa Clara. Project cost includes operating expenses - escalated capital cost is \$5.175 billion.		Yes	Yes	Yes	Yes	
17-07-0013	Santa Clara	Implement El Camino Rapid Transit Project	Implement Rapid line 522 improvements in the El Camino Real/The Alameda corridor including: dedicated guideways, signal prioritization, low-floor boarding, ticket vending machines, premium stations, real-time information, and specialized vehicles.		Yes	Yes	Yes	Yes	
17-07-0021	Santa Clara	Alviso Wetlands Doubletrack	Provide double track section on the UPRR Coast Subdivision from the Alameda County line to the vicinity of State Route 237. The improvements are expected to include double-tracking the segment running over the Alviso Wetlands.		Yes	Yes	Yes		
17-07-0022	Santa Clara	Environmental Studies for SR-152 New Alignment	Project includes further environmental and planning studies for the SR-152 corridor, including a new alignment and potential toll options.					Yes	
17-07-0023	Santa Clara	US 101/Zanker Rd./Skyport Dr./Fourth St. Interchange Improvements	Construct a new interchange at U.S. 101/Zanker Road/Skyport Drive/Fourth Street		Yes	Yes	Yes		
17-07-0024	Santa Clara	Lawrence/Stevens Creek/I-280 Interchange	Lawrence/Stevens Creek/I-280 Interchange: Provide direct connections between Lawrence Expressway and I-280		Yes	Yes	Yes		
17-07-0025		I-280/Winchester Blvd Interchange Improvements	Improve I-280/Winchester Blvd Interchange to relieve congestion and improve operations and local circulation.		Yes	Yes	Yes	Yes	
17-07-0026	Santa Clara	I-280/Wolfe Road Interchange Improvements	Modify I-280/Wolfe Road Interchange to relieve congestion and improve local circulation.		Yes	Yes	Yes		
17-07-0027	Santa Clara	US 101/Mabury Rd./Taylor St. Interchange Improvements	Construct interchange at U.S. 101/Mabury Road/Taylor Street		Yes	Yes	Yes	Yes	
17-07-0028	Santa Clara	I-280 New HOV Lane from San Mateo County line to Magdalena Avenue	New HOV lane added to I-280 from existing HOV lane at Magdalena Avenue to the San Mateo County Line. Requires constructing a new lane.		Yes	Yes	Yes		
17-07-0029	Santa Clara		Modify I-280/Saratoga Avenue Interchange to relieve congestion and improve local circulation		Yes	Yes	Yes		
17-07-0030	Santa Clara	I-280 Northbound Braided Ramps between Foothill Expressway and SR 85	Improve braided ramps on northbound I-280 between Foothill Expressway and Route 85.		Yes	Yes	Yes		
17-07-0031	Santa Clara	US 101 Southbound/Trimble Rd./De La Cruz Blvd./Central Express way Interchange Improvements	Improve interchange at U.S. 101 southbound Trimble Road/De la Cruz Boulevard/Central Expressway.		Yes	Yes	Yes		

				Complete an	d Operational E	By:		
RTPID	County/ Sponsor	Title	Description	2020	2030	2040	Included in the Model?	Referenced in the 2017 TIP
17-07-0032	Santa Clara	I-680/ Alum Rock/ McKee Road Interchange Improvements	Reconfigure interchange, improve access for all modes of transportation, improve traffic operations and relieve congestion at the I-680 / Alum Rock and I-680 / McKee Road interchanges. Construct an Express Bus Station in the Median of I-680 to connect buses using HOV or Express Lanes with Santa Clara Alum Rock BRT Station.		Yes	Yes	Yes	
17-07-0033	Santa Clara	SR 237/Mathilda Ave. and US 101/Mathilda Ave. Interchange Improvement	The project proposes to improve local road operations on Mathilda Avenue in the City of Sunnyvale from Almanor Avenue to Innovation Way, including on- and off-ramp improvements at the State Route (SR) 237/Mathilda Avenue and US 101/Mathilda Avenue interchanges.		Yes	Yes	Yes	Yes
17-07-0034	Santa Clara	US 101 Interchanges Improvements: San Antonio Rd. to Charleston Rd./Rengstorff Ave.	Improve U.S. 101 interchanges at San Antonio Road to Charleston Road/Rengstorff Avenue including new auxiliary lane.		Yes	Yes	Yes	
17-07-0035	Santa Clara	US 101/Buena Vista Ave. Interchange Improvements	Construct a full interchange at US 101 and Buena Vista Avenue in Gilroy. The interchange includes a flyover southbound on-ramp to braid with the existing truck exit at the CHP Inspection Station. Off-ramp diagonal ramps will be constructed.		Yes	Yes	Yes	
17-07-0036	Santa Clara	SR 85 Northbound to Eastbound SR 237 Connector Ramp and Northbound SR 85 Auxiliary	Widen off-ramp from Northbound SR 85 to SR 237 Eastbound to two lanes; construct auxiliary lane on Eastbound SR 237 between SR 85 on-ramp to Middlefield Rd.; construct braid off-ramp on Eastbound SR 237 between SR 85 and Dana St.		Yes	Yes	Yes	
17-07-0037	Santa Clara	SR 85/El Camino Real Interchange Improvements	Improve SR 85 auxiliary lanes between El Camino Real and SR 237, and SR 85/El Camino Real interchange.		Yes	Yes	Yes	
17-07-0038	Santa Clara	US 101/Blossom Hill Rd. Interchange Improvements	Widen interchange at U.S. 101/Blossom Hill Road.		Yes	Yes	Yes	Yes
17-07-0039	Santa Clara	US 101/Old Oakland Rd. Interchange Improvements	Improve interchange at U.S. 101/Old Oakland Road.		Yes	Yes	Yes	
17-07-0040	Santa Clara		Interchange improvements at Shoreline Boulevard.				Yes	
17-07-0042	Santa Clara	SR 237/Great America Parkway WB Off- Ramps Improvements	Modify WB off-ramps at the SR 237/Great America Parkway interchange to improve traffic operations and relieve congestion.		Yes	Yes	Yes	
17-07-0043	Santa Clara	SR 237/El Camino Real/Grant Rd. Intersection Improvements	Wilden Westbound SR 237 within the existing median to extend both of the left-turn lanes; lengthen the Northbound El Camino Real right-turn lane onto SR 237 starting the lane at Yuba Drive; widen the Southbound El Camino Real left-turn lane within the existing median; and construct a right-turn lane on Southbound El Camino Real for traffic accessing Westbound Grant Rd.		Yes	Yes	Yes	
17-07-0044	Santa Clara	Double Lane Southbound US 101 off-ramp to Southbound SR 87	Widen Southbound US 101 freeway connector to Southbound SR 87 to add a second lane and install TOS.	Yes	Yes	Yes	Yes	
17-07-0051	Santa Clara	Widen Calaveras Blvd. overpass from 4 to 6 lanes	Replaces the existing four lane bridge, which currently has a single sidewalk and no bicycle lane over the Union Pacific (UP) Railroad tracks, to a six lane bridge. Project will also add sidewalks and bicycle lanes in both directions.		Yes	Yes	Yes	
17-07-0056	Santa Clara	Bus Stop Improvements	Enhance transit waiting environments by improving accessibility and amenities at VTA bus stops.					
17-07-0057	Santa Clara	Frequent Core Bus Network - 15 minutes	Provide 15-minute all day bus service on VTA's highest ridership routes	Yes	Yes	Yes	Yes	
17-07-0058	Santa Clara	SR 85 Corridor Improvements - reserve amount	This program will fund corridor transit studies that improve transit connectivity and reduce traffic congestion in this corridor. It also includes a reserve amount for future projects along SR 85 that would be funded with Measure B sales tax revenue.					
17-07-0059	Santa Clara	Implement Stevens Creek Rapid Transit Project	Implement Rapid Transit improvements in the Stevens Creek corridor including: dedicated guideways, signal prioritization, low-floor boarding, ticket vending machines, premium BRT stations, real-time information, and specialized vehicles.		Yes	Yes	Yes	Yes
17-07-0060	Santa Clara	North First Street light rail speed Improvements	This project would improve light rail service and reliability along North First Street. Some of the problems in this area include signal timing issues, slow speeds (maximum speed currently restricted to 35mph), and unscheduled stops.  Fencing along this corridor would allow maximum speeds to increase to 45 mph combined with improvements to signal timing.	Yes	Yes	Yes		
17-07-0061	Santa Clara	Extend Capitol Expressway light rail to Eastridge Transit Center - Phase II	Extends the Capitol Avenue light rail line 2.6 miles from the existing Alum Rock Transit Center to a rebuilt Eastridge Transit Center. Includes the removal of HOV lanes on Capitol Expressway between Capitol Avenue and Tully Road in San Jose.		Yes	Yes	Yes	Yes
17-07-0062	Santa Clara	Extend light-rail transit from Winchester Station to Route 85 (Vasona Junction)	Extends light rail from Winchester Station to Route 85 (Vasona Junction).		Yes	Yes	Yes	Yes
17-07-0063	Santa Clara	Mineta San Jose International Airport APM connector - planning and environmental	Conduct planning and design work on a proposed project that would provide a transit link to San Jose International Airport using automated People Mover (APM) technology.					Yes
17-07-0064	Santa Clara	County Safety, Security, Noise and Other	Noise abatement program countywide - This project will implement noise reduction projects throughout Santa Clara County.					Yes
17-07-0065	Santa Clara	Caltrain Station and Service Enhancements	Projects to improve Caltrain service, system performance and stations including full EMU conversion, longer vehicles, longer platforms, level boarding, parking improvements, bike facilities, transit connectivity, other station enhancements and track reconfigurations.					Yes
17-07-0066	Santa Clara	Future Transit Corridor Studies	This program includes future transit corridor studies throughout Santa Clara County.  Operational improvements for the SR 17 Corridor, including upgrading Highway 17/Highway 9 interchange to improve					
17-07-0067	Santa Clara	SR 17 Corridor Congestion Relief in Los Gatos	pedestrian and bicycle safety, mobility, and roadway operations; deploying advanced transportation technology to reduce freeway cut thru traffic in Los Gatos, including traffic signal control system upgrades in Los Gatos, traveler information system. advanced ramp metering systems and multi-modal congestion relief solutions		Yes	Yes	Yes	

				Complete an	d Operational	By:		
RTPID	County/ Sponsor	Title	Description	2020	2030	2040	Included in the Model?	Referenced in the 2017 TIP
17-07-0068	Santa Clara	237 WB Additional Lane from McCarthy to North	· · · · · · · · · · · · · · · · · · ·		Yes	Yes	Yes	
17-07-0069		First US 101/SR 25 Interchange	connectivity by the addition of SR 237 westbound auxiliary lane between McCarthy Boulevard and North First Street The project consists of reconfiguring the interchange at US 101 and SR 25 just south of the City of Gilroy in Santa Clara County, connecting SR 25 and Santa Teresa Boulevard, and widening the existing freeway from 4 to 6 lanes from the		Yes	Yes	Yes	
17-07-0070	Santa Clara	SR 237 Express Lanes: North First St. to Mathilda	Monterev Street interchange to the US 101/SR 25 interchange.  Convert HOV to express lane in both directions		Yes	Yes	Yes	Yes
		Ave.	SR 85 typically has 1 HOV lane and 2 general purpose lanes in both directions with auxiliary lane in some segments.					
17-07-0074	Santa Clara	SR 85 Express Lanes: US 101 (South San Jose) to Mountain View	Project will convert existing HOV lane to express lane and add a second express lane between SR 87 and I-280 in both directions.		Yes	Yes	Yes	Yes
17-07-0075	Santa Clara	US 101 Express Lanes: Whipple Ave. in San Mateo County to Cochrane Road in Morgan Hill	Convert HOV Lanes to express lane and add a second express lane in some segments.		Yes	Yes	Yes	Yes
17-07-0076	Santa Clara	Santa Clara County Express Lanes Operations and Maintenance	This program includes operations and maintenance for the Santa Clara County (VTA) Express Lanes.					
17-07-0077	Santa Clara	BART – Warm Springs to Berryessa Extension (SVBX)	The project entails design, ROW, construction, equipment and Rolling Stock procurements necessary to extend BART to the future Berryessa Station in San Jose. Improvements will include track, bridges, traction electrification, stations, parking areas. fare vending equipment and other ancillary operating and/or maintenance equipment.	Yes	Yes	Yes	Yes	Yes
17-07-0078	Santa Clara	Envision Expressway (Tier 1 Expressway Plan) Major and Minor Projects	Various operational and capacity improvements to expressways in Santa Clara County comprising the Tier 1 investments from the Santa Clara County Expressway Plan. These projects include capacity improvements for Almaden Expressway, Capitol Expressway, Foothill Expressway, Lawrence Expressway, Montague Expressway, Oregon-Page Mill Expressway, San Tomas Expressway, Santa Teresa Boulevard. This project also includes the following ITS/Signal upgrades:  Replace/upgrade/add fiber optic lines; upgrade equipment for new technologies; systemwide pedestrian sensors;  enhance/replace hisvele and vehicle detection with new technologies on the County expressways	VARIES	Yes	Yes	Yes	Yes
17-07-0079	Santa Clara	Envision Highway Minor Projects	Includes: 1-280 NB Second exit lane to Foothill Expressway; SR 17 SB/Hamilton Ave Off-Ramp widening; San Tomas expressway at SR-17 Improvements; US101/SR 152 10th Street Ramp and Intersection Improvements; and Charcot Avenue Extension over I-880					
17-07-0080		Alum Rock/Santa Clara Street Bus Rapid Transit	Implement Rapid Transit improvements in the Santa Clara/Alum Rock route, including: dedicated guideways, signal prioritization, ticket vending machines, premium stations, real-time information, and specialized vehicles.	Yes	Yes	Yes	Yes	
17-07-0081		I-880 Express Lanes: SR-237 to US-101	Convert existing HOV lane to an express lane in both directions between SR 237 and US 101		Yes	Yes	Yes	
17-07-0082		SR-87 Express Lanes: I-880 to SR-85	Convert existing HOV lane to an express lane in both directions between I-880 and SR-85		Yes	Yes	Yes	
17-07-0083		I-680 Express Lanes: SR-237 to US-101 I-280 Express Lanes: US-101 to Magdalena	Convert existing general purpose lane to an express lane in both directions between SR-237 and US-101		Yes	Yes	Yes	
17-07-0084	Santa Clara	Avenue	Convert existing HOV lane to an express lane in both directions between US 101 and Magdalena Avenue		Yes	Yes	Yes	
17-07-0085	Santa Clara	Santa Clara County Express Lanes - Environmental and Design Phase for Future Segments	This program includes environmental and design phases for future express lane segments in Santa Clara County, including along I-880, US 101 south of Morgan Hill, and for Highway 17					
17-07-0086	Santa Clara	Santa Clara County Express Lanes - Reserve	This program includes future revenue from express lanes in Santa Clara County					
17-07-0087	Santa Clara	Widen San Tomas Expressway to 8 Lanes from Stevens Creek Blvd to Campbell Ave	Widen San Tomas Expressway from 6 to 8 Lanes from Stevens Creek Blvd to Campbell Ave.		Yes	Yes	Yes	
17-07-0088	Santa Clara	Senter Road Widening from Umbarger to Lewis	Widening Senter Road between Umbarger Rd. and Lewis Rd. from 4 to 6 lanes with improved bicycle/ped facilities and install median landscaping.		Yes	Yes	Yes	
17-07-0089	Santa Clara	South Bascom Complete Streets	On South Bascom Ave. from Parkmoor Ave. to Southwest Express way reduce the road to two lanes and make bicycle and pedestrian improvements in the corridor.		Yes	Yes	Yes	
17-07-0090	Santa Clara	Widen Brokaw Bridge over Coyote Creek	Widen north side of the bridge to add on additional through traffic lane on westbound Brokow Road.					
17-07-0091	Santa Clara	Widen Oakland Road from 4-lanes to 6-lanes between U.S. 101 and Montague Expressway	Widens Oakland Rd. from 4 to 6 lanes between US 101 and Montague Expwy. Also provides median island landscaping and operational improvements in roadway corridor.		Yes	Yes	Yes	
17-08-0001	Solano	Access and Mobility Program	This category includes projects that improve access and mobility for people with disabilities, low-income residents, and seniors, including providing Lifeline transit service countywide and providing transit service to seniors and individuals with disabilities separate from Lifeline					Yes
17-08-0002	Solano	Bicycle and Pedestrian Program	Projects in this category are new bicycle (on-street and off-street) and pedestrian facilities, and facilities that connect existing network gaps					Yes
17-08-0003	Solano	Climate Program: TDM and Emission Reduction Technology	Projects in this category implement strategies and programs that reduce emissions, encourage alternative transportation modes, and manage transportation demand including but not limited to projects such as TDM program implementation, parking management, local area shuttle and paratransit services					Yes
17-08-0004	Solano	County Safety, Security and Other	Projects in this category address safety, security and other needs. This project includes safety improvements to state highways throughout Solano County. This also includes countywide Safe Routes to School projects.					Yes
17-08-0005	Solano	Multimodal Streetscape	Projects in this category implement multimodal or complete streets elements					Yes
17-08-0006	Solano	PDA Planning	This category includes planning studies supporting the region's PDA framework and connecting transportation and land use					

				Complete and	d Operational B	y:		
RTPID	County/ Sponsor	Title	Description	2020	2030	2040	Included in the Model?	Referenced in the 2017 TIP
17-08-0007	Solano	Minor Roadway Expansions	This category includes roadway capacity increasing projects (new roadways or widening/extensions of existing roadways) on minor roads throughout Solano County					Yes
17-08-0008	Solano	Roadway Operations	This category includes projects that improve roadway, intersection, or interchange operations, ITS, as well as other transportation system management. This project also includes a realigning SR 113 around downtown Dixon to I-80.					Yes
17-08-0009	Solano	I-80/I-680/SR12 Interchange (Packages 2-7)	Packages 2-7 provide direct connectivity from I-680 NB to SR12 WB, widens I-680 and I-80 near the interchange, and improves connections to Red Top road off-ramp. Express lane direct connectors are included in RTPID 17-10-0061.			Yes	Yes	
17-08-0010	Solano	Improve interchanges and widen roadways serving Solano County Fairgrounds, including Redwood Parkway	Improvements to interchanges and widening of roadways serving the Solano County Fairgrounds, including Redwood Parkway.		Yes	Yes	Yes	Yes
17-08-0011	Solano	Provide auxiliary lanes on I-80 in eastbound and westbound directions from I-680 to Airbase Parkway	Project provides Auxiliary Lanes on I-80 in the EB & WB directions from I-680 to Airbase Parkway; and removes the I-80/Auto Mall hook ramps and C-D road slip-ramp;		Yes	Yes	Yes	
17-08-0012	Solano	Construct 4-lane Jepson Parkway from Route 12 to Leisure Town Road at I-80	Constructs phase 2,3,4,6,7,8 and 10. Road costs only - bike and other special enhancements assumed from other programs (i.e. Regional Bicycle Program).		Yes	Yes	Yes	Yes
17-08-0013	Solano	Conduct planning and design studies along SR-12 corridor in Solano County	Conduct planning and design studies related to improvements from I-80 to the Rio Vista Bridge					
17-08-0014	Solano	Construct train station building and support facilities at the new Fairfield / Vacaville multimodal station	Construct train station building and expanded bicycle access for the new multimodal center serving the Capitol Corridor.	Yes	Yes	Yes	Yes	
17-08-0015	Solano	Solano MLIP Support Projects	Construct projects and operate programs to support implementation of the MLIP. Projects include expansion of transit centers, including in Vallejo and Fairfield, and new bus stops served by Solano Express; construction or expansion of Park and Ride facilities; and, replacement and maintenance of intercity buses.		Yes	Yes	Yes	Yes
17-08-0016	Solano	Vallejo Station Parking Structure Phase B	Vallejo: Baylink Ferry Terminal; Construct two phased parking structure to consolidate surface parking for ferry patrons; create a pedestrian link between bus transit facility and existing ferry terminal building adjacent to ferry parking structure.					
17-08-0017	Solano	I-80 WB Truck Scales	Project upgrades existing truck scales on WB I-80 in Solano County. Existing westbound truck scales are located on the most congested freeway segment of I-80 in Solano County. Scales are outdated and cannot process the current and future truck volumes on WB I-80. Trucks are slow to enter and leave the scales because of short ramps, adding to existing traffic congestion and safety issues on I-80.					
17-09-0001	Sonoma	Bicycle and Pedestrian Program	Projects in this category are new bicycle (on-street and off-street) and pedestrian facilities, and facilities that connect existing network gaps					Yes
17-09-0002	Sonoma	SMART Rail Freight Improvements	Improvements along publicly-owned SMART rail right-of-way to accommodate rail freight services and expansions.  Programmatic category that could include freight spurs, Positive Train Control/systems and crossing upgrades, track and sidings expansions and bridge improvements.					
17-09-0003	Sonoma	Multimodal Streetscape	Projects in this category implement multimodal or complete streets elements.					Yes
17-09-0004	Sonoma	Minor Roadway Expansions	This category includes roadway capacity increasing projects (new roadways or widening/extensions of existing roadways) on minor roads such as Airport Boulevard, Caulfield Lane, Bodway Parkway, Brickway Blvd/Laughlin Rd, Corby Avenue,					Yes
17-09-0005	Sonoma	Roadway Operations	<u>Dowdell Avenue. Fulton Road. Old Redwood Hishwav. River Road. Snyder Lane. and Jaguar Way</u> This category includes projects that improve roadway, intersection, or interchange operations, ITS, as well as other transportation system management. This project also includes landscaping along US 101 HOV lanes, intersection improvements at Route 116/Route 121, local circulation in Penn Grove, Sonoma Boulevard Improvements, among other operational improvements throughout Sonoma County.					Yes
17-09-0006	Sonoma	Implement Marin Sonoma Narrows Phase 2 (Sonoma County)	Adds 1 HOV lane in each direction to US 101 from Old Redwood Highway in Petaluma to the Marin/Sonoma County line making the freeway 6 lanes wide. It includes widening and replacing the Hwy 116 separation bridges.		Yes	Yes	Yes	Yes
17-09-0008	Sonoma	Arata Lane Interchange	Construction of the Northbound on-ramp to US 101 will complete the Arata Lane interchange with US 101. This project also includes the relocation of a portion of Los Amigos Road north of Arata Lane. Rights of way have been obtained in prior phases.		Yes	Yes	Yes	
17-09-0009	Sonoma	Cotati US 101/Railroad Avenue Improvements (incl. Penngrove)	This project is the creation of a new south bound off ramp and north bound on ramp at Railroad Avenue. There continues to be growth outside of Cotati and Penngrove that will exacerbate traffic in both Penngrove and in downtown Cotati, as these are the only options to access US 101. Improvements would include safety improvements on Railroad Avenue from Petaluma Hill to US 101.			Yes	Yes	
17-09-0010	Sonoma	Hearn Avenue Interchange	The project would replace the existing Hearn Avenue overcrossing bridge with a new bridge to accommodate four traffic lanes with bike lanes and sidewalks on both sides of the roadway. The project would also increase the bridge height clearance and improve ramp connections to US 101 and provide continuous bike lanes and sidewalks between Corby Avenue and Santa Rosa Avenue				Yes	Yes
17-09-0011	Sonoma	Shiloh Road Interchange Reconstruction	Reconstruct the Shiloh Road/US 101 interchange to provide two lanes in each direction. It is anticipated that the existing over crossing will be replaced and ramps reconfigured. It is expected that 60% of project costs will come from federal, state or regional funds.			Yes	Yes	

					Complete and Operational By:			References
RTPID	County/ Sponsor	Title	Description	2020	2030	2040	Included in the Model?	Referenced in the 2017 TIP
17-09-0012	Sonoma	Cotati Highway 116 Cotati Corridor Improvements	This project is a widening of Highway 116 between US 101 and Stony Point Road, including phased closure of driveway access to 116, the addition of signalized intersections, new bike lanes, and new sidewalk to improve the vehicle LOS, improve the safety of 116 for all modes of transportation, and create safe new corridors for pedestrian and bicyclists.	Yes	Yes	Yes	Yes	
17-09-0013	Sonoma	Petaluma Crosstown Connector and Rainier Interchange	Extend Rainier Avenue from current terminus at McDowell Boulevard westerly with a bridge crossing over the railroad tracks and the Petaluma River to a terminate at Petaluma Boulevard North. A second phase of work will construct a new interchange with the 101.		Yes	Yes	Yes	
17-09-0014	Sonoma	Farmers Lane extension between Bennett Valley Rd and Yolanda Avenue	Construct new road with travel lanes, bike lanes and sidewalks. Expand bike, pedestrian, transit, and vehicle improvements in Southeast Santa Rosa.		Yes	Yes	Yes	
17-09-0015		Road Diet Extension - Petaluma Boulevard South	Reduce Petaluma Boulevard from E-Street to Crystal Lane (Roundabout) from 4 through lanes to 2 through lanes and a two-way-left-turn-lane	Yes	Yes	Yes	Yes	
17-09-0016	Sonoma	SMART Petaluma Infill Station	Construct a second SMART station in the City of Petaluma including associated amenities.	Yes	Yes	Yes	Yes	
17-09-0017		Enhance bus service frequencies in Sonoma County	Enhance transit to achieve a 50% increase in bus service countywide - this includes Sonoma County Transit, Santa Rosa CityBus, Petaluma Transit. Project also includes BRT-like facilities in Santa Rosa.	Yes	Yes	Yes	Yes	
17-09-0018	Sonoma	SMART Rail Extension to Windsor + Environmental to Cloverdale + Bike Path	Project extends SMART from the Sonoma Airport to Windsor, implements the SMART bike path, and includes additional environmental/planning assessment of extending SMART to Healdsburg and Cloverdale.	Yes	Yes	Yes	Yes	
17-10-0001	AC Transit	AC Transit Fleet Expansion and Major Corridors	Purchases rolling stock for enhanced transbay, local, or express services.		Yes	Yes	Yes	
17-10-0003	AC Transit	San Pablo Avenue BRT	Project implements BRT along San Pablo Avenue in Alameda and Contra Costa counties. This includes a bus-only lane from 20th Street to Ashby Avenue in Alameda County and from Richmond Parkway Center to Central Avenue in Contra Costa County. Project also includes enhanced real-time info, queue jump lanes where bus-only lane is not proposed, new buses and on-board equipment, and passenger amenities.		Yes	Yes	Yes	
17-10-0004	AC Transit	Environmental Studies for Bay Bridge Contraflow Lane	This project includes further environmental and planning studies for the proposed Bay Bridge Contraflow lane, which would convert an EB lane on the bottom deck of the Bay Bridge into a peak-period WB lane in the AM period. This lane would likely be used by buses and carpool vehicles. Investments in support of the region's Sustainable Communities Strategy, including studies of a future Transbay Corridor					
17-10-0005	BART	BART Metro Program + Bay Fair Connector	rail crossing.  Capital: Turnbacks/crossovers/tail track extensions (24th St, Lafayette, Glen Park, Millbrae, Dublin, Daly City, Richmond, South Hayward); Station capacity improvements (platform doors at 4 downtown SF stations, additional stairs/escalators/elevators  Operating: 12-minute headways on all lines in the peak period (instead of current 15-minutes)  Bay Fair Connector: Modify BART Bay Fair Station and approaches to add one or more additional tracks and one or more passenger platforms for efficient train service and operational flexibility. Includes station modernization, modifications to		Yes	Yes	Yes	Yes
17-10-0006	BART	BART Transbay Core Capacity Project	The Transbay Corridor Capacity Project is a multi-project elements are:  • Communication-based train control (CBTC) system to safely enable closer headways and allow BART to operate more frequent service (12 minute frequencies);  • Expansion of the rail car fleet by 306 vehicles to add cars to existing trains and operate more frequent trains;  • Added traction power substations to allow more frequent service;  • Expansion of the Hayward Maintenance Complex (HMC) to provide storage and maintenance capability for the expanded fleet;  • Other (Unallocated contingency)  Figure 17 - 10 - 1016					Yes
17-10-0007	CAHSR	California HSR in the Bay Area	This project implements the segment of California High Speed Rail that is in the Bay Area.  The Peninsula Corridor Electrification Project (PCEP) includes the electrification of the Caltrain corridor between San		Yes	Yes	Yes	
17-10-0008	Caltrain	Caltrain Electrification Phase 1 + CBOSS	Francisco and San Jose, the procurement of new, Electric Multiple Unit rolling stock, and an increase in the Caltrain service levels. This project also includes CBOSS, which is the Communications Based Overlay Signal System (CBOSS) Positive Train Control necessary to monitor and control train movements as well as increase safety.		Yes	Yes	Yes	Yes
17-10-0009	GGBHTD	Golden Gate Bridge Capital and Operations	This program includes operations and maintenance for the Golden Gate Bridge.					Yes
17-10-0010		Bus and Ferry Service Expansion	This program includes planned bus and ferry expansion projects such as new express bus service between East Santa Rosa and San Francisco; between Richmond and San Rafael; and between Central Marin and West San Francisco. This program also includes off-site parking and an additional Larkspur Ferry crossing.		Yes	Yes	Yes	
17-10-0011	Multi- County	Lifeline, Community Based Transportation Program, and Mobility Management	The Lifeline Transportation Program funds priority projects identified by residents in MTC's Communities of Concern through locally crafted Community-Based Transportation Plans. Projects can include community shuttles, transit services, streetscape improvements and bus stop amenities. Additionally, this program includes \$90 million for a future mobility management program. Mobility management enables communities to monitor transportation needs and to link individuals to appropriate, cost-efficient travel options					Yes

				Complete and Operational By:				
RTPID	County/ Sponsor	Title	Description	2020	2030	2040	Included in the Model?	Referenced in the 2017 TIP
17-10-0012	Multi- County	Means-Based Fare Study Implementation	This program would implement the recommendations from MTC's Means-Based Fare Study, which launched in 2015 to determine if a transit fare program based on household income would be feasible and effective. This study will identify possible fare structures and payment methods, eligible recipients, overall program costs, and potential technical challenges.					- 10
17-10-0013	Multi- County	Transportation Management Systems	This program replaces and rehabilitates the physical ramp meters, induction loops and cameras used to manage traffic real- time and to collect traffic data for planning purposes. This program also maintains and replaces telecommunication networks connecting all field devices with potential to transition from copper lines to fiber optics. Related to the SHOPP program (RTPID 17-10-0025)					Yes
17-10-0014	Multi- County	Bay Trail - non toll bridge segments	This program would complete the Bay Trail along the shoreline. This program does not include the segments of the Bay Trail that would cross the Bay via toll bridges.					
17-10-0015	Multi- County	Climate Program: TDM and Emission Reduction Technology	MTC's Climate Initiatives Program includes transportation demand management (TDM) strategies, car sharing, vanpool incentives, alternative fuel/vehicle initiatives, targeted transportation alternatives, trip caps and commuter benefits ordinances.					Yes
17-10-0016	Multi- County	Cost Contingency and Financing	This program includes future financing costs for capital projects such as for BART's Transbay Core Capacity Project (RTPID 17-10-0006). It also would cover contingency for major capital projects, if needed.					
17-10-0017	Multi- County	Capital Projects Debt Service	This program includes on-going payments to debt service resulting from past financing of revenue, especially for bridge toll and sales tax revenue sources.					Yes
17-10-0018	County	Goods Movement Clean Fuels and Impact Reduction Program	Program for implementing recommendations of the Freight Emission Reduction Action Plan and developing programs for impact reduction in neighborhoods with high levels of freight actions and the program of the program					
17-10-0019	Multi- County Multi-	Goods Movement Technology Program	Program for deploying communications infrastructure to increase active traffic management along freight corridors and to/from the Port of Oakland  This is a reserve for future FTA funds (Section 5309) that are referred to as New Starts, Small Starts, or Core Capacity					
17-10-0020	County Multi-	New/Small Starts Reserve	funding. This reserve is for future transit projects eligible for these funds and that serve the North or East Bay.					
17-10-0021	County Multi-	Local and Streets and Roads - Existing Conditions	This program includes Priority Development Area (PDA) Planning Grants and associated programs  This program includes local streets and roads maintenance throughout the region, including pavement and non-pavement					Yes
17-10-0023	County Multi-	Local Streets and Roads - Operations	assets  This program includes on-going operations of the local streets and roads throughout the region					Yes
17-10-0024	County Multi- County	Regional and Local Bridges - Exisiting Conditions	This program includes operations and maintenance of regional and local bridges. Golden Gate Bridge operations and maintenance is in a separate program (RTPID 17-10-0009)					Yes
17-10-0025	Multi- County	Regional State Highways - Existing Conditions	This program includes operations and maintenance of the state highways within the Bay Area. This program generally implements the SHOPP, which also includes minor mobility enhancements and management systems.					Yes
17-10-0026	Multi-	Regional Transit Capital - Existing Conditions	This program includes capital maintenance and replacement funding for the region's transit operators. Types of projects in this category mostly include replacing vehicles and fixed-guideway assets like rail that have a direct impact on service. To a lesser extent, this program includes station upgrades and replacing other assets that do not directly affect revenue service.					Yes
17-10-0027	Multi- County	Regional Transit Operations	This program covers the costs to operate the Bay Area's existing transit service every year through the Plan horizon.					Yes
17-10-0028	Multi- County	Clipper	This program covers annual operating costs of Clipper as well as the upgrade of Clipper to Clipper 2.0.					Yes
17-10-0029	Multi- County	511 Traveler Information Program	This program covers the 511 program in the Bay Area. 511 includes a transit trip planner, real-time transit information, up- to-the minute traffic information, carpool and vanpool formation services and parking information.					Yes
17-10-0030	Multi- County Multi-	SAFE Freeway Patrol  Regional Transportation Emergency Management	This program covers MTC's Service Authority for Freeways and Expressways, or SAFE, program. MTC-SAFE manages the Bay Area's fleet of Freeway Service Patrol tow trucks and roadside call boxes.  This program enhances first responders' capabilities to clear traffic incidents and respond to major emergencies through					Yes
17-10-0031	County	Program	integrated corridor management.					
17-10-0032	Multi- County	Regional Rail Station Modernization and Access Improvements	This program includes station modernization and access improvements for rail station throughout the region.					Yes
17-10-0033	Multi- County	Bay Area Forward	This program includes a variety of operational and multimodal improvements, including: active traffic management - upgrades to all existing ramp meters to adaptive, implementing hard shoulder running lanes, contra-flow lanes, queue warning, and ramp modifications; arterial operations - implementation of traditional time-of-day signal timing coordination, adaptive traffic signal control systems, transit signal priority, real-time traffic monitoring devices, ped/bike detection, queue-jump lanes, etc; connected vehicles - pilot deployments of vehicle-to-infrastructure (V2I) strategies; Managed Lanes Implementation Plan - pilot express bus service for routes not currently served by operators; expands park-and-ride facilities throughout the region; and supports pilot deployment of shared-mobility solutions.	VARIES	VARIES	VARIES	Yes	Yes
17-10-0034	Multi- County	San Francisco-Oakland Bay Bridge West Span Bicycle, Pedestrian, and Maintenance Path - Environmental Only	This project continues environmental and design work on the proposed bicycle, pedestrian, and maintenance path on the west span of the Bay Bridge.					

				Complete an	d Operational B			
RTPID	County/ Sponsor	Title	Description	2020	2030	2040	Included in the Model?	Referenced in the 2017
17-10-0036	Multi- County	I-580 Access Improvements Project	Project converts the right shoulder of the Richmond-San Rafael Bridge to a third freeway lane from the Sir Francis Drake Blvd. on-ramp in Marin County to the Marine Street (Richmond Parkway/Point Richmond) exit in Contra Costa County. Project also constructs a path on the north side of I-580, including the upper deck of the Richmond-San Rafael Bridge, with concrete barriers to separate bicyclists and pedestrians from westbound freeway traffic.	Yes	Yes	Yes	Yes	Yes
17-10-0037	Multi- County	Highway 37 Improvements and Sea Level Rise Mitigation PSR	Prepare multi-county study, to PID standard, on improvements to SR 37 to accommodate future sea level rise and existing congestion					
17-10-0038	·	Caltrain/HSR Downtown San Francisco Extension	The Downtown Rail Extension (DTX) will extend Caltrain commuter rail from its current terminus at Fourth and King streets and deliver the California High-Speed Rail Authority's future high-speed service to the new Transit Center. The 1.95-mile rail extension will be constructed principally below grade underneath Townsend and Second streets. The design includes an underground station at Fourth and Townsend streets, utility relocations, rail systems work, and structures for emergency exit, ventilation at six locations along the alignment, and an underground pedestrian bridge connecting the Transbay Terminal to the Embarcadero BART station. Cost includes operating expenses - capital cost is \$3.999 billion		Yes	Yes	Yes	Yes
17-10-0039	TJPA	Implement Transbay Transit Center/Caltrain Downtown Extension (Phase 1 - Transbay Transit Center)	The project has 3 components: (1) new Transbay Transit Center built on the site of the former Transbay Terminal in downtown San Francisco serving 11 transportation systems; (2) extension of Caltrain commuter rail service from its current San Francisco terminus at 4th & King Streets to a new underground terminus; and (3) establishment of a Redevelopment Area Plan with related development projects.	Yes	Yes	Yes	Yes	Yes
17-10-0040	WETA	North Bay Ferry Service Enhancement	Purchase and operate 2 new ferry vessels for WETA North Bay ferry services. Project increases frequency for the Richmond- SF and Vallejo-SF ferry lines.	Yes	Yes	Yes	Yes	
17-10-0041	WETA	Central Bay Ferry Service Enhancement	Purchase and operate 2 new ferry vessels for WETA Central Bay ferry services. Project increases frequency for the Oakland-Alameda-SF ferry line and the Harbor Bay-SF ferry line.	Yes	Yes	Yes	Yes	Yes
17-10-0042	WETA	Albany/Berkeley Ferry Terminal	Construct a new Berkeley/Albany ferry terminal, purchase 2 new ferry vessels, operate new ferry service between  Berkeley/Albany and San Francisco.		Yes	Yes	Yes	Yes
17-10-0043	Multi- County	Regional Carpool Program	This program includes carpool outreach and promotion, supporting vanpools, positioning the program to rely on private sector ridematching apps, and other services. The Regional Carpool Program will support carpoolers during the launch of Bay Area Express Lanes, promote carpooling and vanpooling along high-priority congested travel corridors, and grow					
17-10-0044	Multi- County	I-80 Express Lanes in both directions: Airbase Parkway to Red Top Road	first/last mile caroool solutions to transit. consistent with its annual work plan. Includes MTC staff costs.  Express Lanes on I-80 in Solano County from Red Top Road to Air Base Parkway - convert existing HOV lanes to express lanes		Yes	Yes	Yes	Yes
17-10-0045	Multi- County	I-80 Express Lanes: Westbound Bay Bridge Approaches	Express Lanes on the four westbound SFOBB bridge approaches: (1) I-80 direct connector from Powell Street to SFOBB metering lights (1.8 miles); (2) I-580 from I-80 junction to metering lights (1 mile); (3) I-880/880S direct connector from 14th Street to metering lights (1.5 miles); (4) West Grand Ave/I-880 direct connector to metering lights (0.7 miles) - convert existing HOV Janes to express Janes		Yes	Yes	Yes	
17-10-0047	Multi- County	I-680 Express Lanes: Northbound from Marina Vista to SR 242	Express Lanes on I-680 northbound from SR-242 to Marina Vista. Convert existing HOV lane to express lanes.		Yes	Yes	Yes	
17-10-0048	Multi- County	I-680 Express Lanes: Southbound from Marina Vista to Rudgear	Express Lanes on I-680 southbound from Marina Vista to Rudgear Rd. Convert existing and future SB HOV lane to express lane. Future SB HOV lane from North Main to Livorna/Rudgear is in RTPID 17-02-0022	Yes	Yes	Yes	Yes	
17-10-0049	Multi-	I-680 Express Lanes in both directions: Livorna/Rudgear to Alcosta	Express lanes on I-680 in Contra Costa County from Alcosta Road to Livorna northbound and to Rudgear southbound - convert existing HOV lanes to express lanes		Yes	Yes	Yes	Yes
17-10-0050	Multi- County	SR-84 Express Lanes: Westbound from I-880 to Dumbarton Bridge Toll Plaza	Express Lanes on Route 84 westbound in Alameda County from I-880 through Dumbarton Bridge toll plaza - convert existing HOV Jane to express Jane	Yes	Yes	Yes	Yes	
17-10-0051	Multi- County	SR-92 Express Lanes: Westbound from Hesperian to San Mateo Bridge Toll Plaza		Yes	Yes	Yes	Yes	_
17-10-0052	Multi- County	I-880 Express Lanes in both directions: Hegenberger/Lewelling to SR-237	Express lane on I-880 in Alameda County from Lewelling Blvd to SR 237 Direct Connector in northbound direction, Hegenberger Rd to SR 237 Direct Connector in the southbound direction- convert existing HOV lanes to express lanes.	Yes	Yes	Yes	Yes	Yes
17-10-0053	Multi- County	I-80 Express Lanes in both directions: Carquinez Bridge to Bay Bridge	Express Lanes on westbound I-80 from Carquinez Bridge Toll Plaza to Powell St Direct Connector on eastbound I-80 from Powell St Direct Connector to Cummings Skyway. Add new express lane on eastbound I-80 from Cummings Skyway to Carquinez Bridge.		Yes	Yes	Yes	Yes
17-10-0054	Multi- County	MTC Express Lane Program Cost	includes non-corridor activities such as centralized toll system activities, start-up program management, contingency and capitalized O&M.					Yes
17-10-0055	Multi- County	East and North Bay Express Lanes Operations and Maintenance	This program includes on-going operations and maintenance for the express lanes in the East and North Bay counties					
17-10-0056	Multi- County	East and North Bay Express Lanes Reserve	This program includes future revenue from express lanes in the East and North Bay counties					
17-10-0057	Multi- County	I-880 Express Lanes: Northbound from Hegenberger to Lewelling and bridge improvements	I-880 Northbound express lane from Lewelling Blvd to Hegenberger Rd. and reconstruct bridges at Davis Street and Marina Boulevard - widen to add an express lane and reconstruct bridges		Yes	Yes	Yes	Yes
17-10-0058	Multi- County	I-680 Express Lanes: Northbound from SR-84 to SR-237	Express lanes on I-680 in the northbound direction from SR-84 to SR-237 which involves constructing a new lane.		Yes	Yes	Yes	Yes

				Complete and	Implete and Operational By:           2020         2030         2040           Yes         Yes         Yes           Yes         Yes         Yes			
RTPID	County/ Sponsor	Title	Description	2020	2030	2040	Included in the Model?	Referenced in the 2017 TIP
17-10-0059	Multi- County	I-80 Express Lanes in both directions: Airbase Parkway to I-505	I-80 Solano Express Lanes from Air Base to I-505-widen to add an express lane in each direction	Yes	Yes	Yes	Yes	
17-10-0060	Multi- County	I-680 Express Lanes: Northbound from Rudgear to SR 242 and operational improvements	Widen I-680 for a new northbound express lane between N. Main Street and Route 242 and implement operational improvements on I-680 from Rudgear to N. Main. This project complements the NB HOV lane extension through the 680/24 interchange and from N. Main to SR 242 as well as operational improvements included in RTPIDs 17-02-0012 and 17-02-0013.		Yes	Yes	Yes	Yes
17-10-0061	Multi- County	I-680 Express Lanes: I-80 westbound to I-680 southbound and I-680 northbound to I-80 eastbound direct connectors	Express lanes on I-680/I-80 interchange in Solano County - widen to add express lane direct connectors I-80 westbound to I-680 southbound and I-680 northbound to I-80 eastbound. This complements the larger interchange project of RTPID 17-08-0009.		Yes	Yes	Yes	Yes
17-10-0062	Multi- County	East and North Bay Express Lanes - Environmental and Design Phases for Future Segments	This program includes environmental and design phases for future express lane segments in Alameda and Solano counties, including along I-80, I-680, and I-580					
17-10-0063	BART	BART Seismic Safety Augmentation	Alternatives analysis and design associated with the Berkeley Hills Tunnel plus design of the A-Line structural augmentation / improvement to operability standards.					
17-10-0064	BART	Hayward Maintenance Complex Phase 1	This project increases maintenance capacity as part of its Fleet of the Future program as well as to support increased service for the Berryessa Extension. This Phase I project involves constructing an outdoor storage area for maintenance and engineering materials and equipment, building track access to new maintenance facilities from the existing mainline, and improving access for BART maintenance operations.					Yes

## Appendix B List of Projects in Amended 2017 Transportation Improvement Program

County	TIP ID	RTP ID	Sponsor	Project Title	Project Descripion	Air Quality Descripion	Conformity Analysis Year
Alameda	ALA050002		San Leandro	SR 185- E. 14th St/ Hesperian Blvd/150th Ave	San Leandro: 150th/E. 14th/Hesperian; construct NB left turn Ln from Hesperian to E.14th, EB left turn Ln from E.14th to 150th Av & SB Ln from Hesperian to 150th and other traffic circulation	NON-EXEMPT	2040
Alameda	ALA050014	17-01-0032	ACTC	SR 84 Expressway Widening	In Livermore: Widen Route 84 from Jack London Blvd. to Pigeon Pass.	NON-EXEMPT	2020
Alameda	ALA050019	17-01-0031	ACTC	I-880 North Safety Improvements	Oakland: I-880 between 23rd Ave to 29th Ave; Reconfigure Interchange, including new ramps.	NON-EXEMPT	2020
Alameda	ALA070014	17-10-0057	San Leandro	I-880/SR 112 Overcrossing Replacement	San Leandro: at the I-880/SR 112 (Davis St.); Replace overcrossing and widening roadway including interchange landscaping and bridge architectural features.	NON-EXEMPT	2030
Alameda	ALA070042	17-10-0025	ACTC	I-880 SB HOV Lanes - Marina Blvd to Hegenberger	I-880 Corridor: From Marina Blvd in San Leandro to Hegenberger in Oakland; Construct new SB HOV lanes and reconstruction of interchanges at Marina Blvd and Davis St. and soundwall construction.	NON-EXEMPT	2040
Alameda	ALA090012	17-10-0057	San Leandro	I-880/Marina Blvd Interchange and Overcrossing Rep	San Leandro: I-880/ Marina Blvd. Replace overcrossing and widening roadway plus ramp interchange reconfiguration, intersection improvements including interchange landscaping and bridge architectural	NON-EXEMPT	2030
Alameda	ALA090016	17-01-0036	Hayward	Rt 92/Clawiter/Whitesell Interchange Improvements	Hayward: Rt 92/Clawiter Rd. Upgrade existing Clawiter interchange Add ramps and overcrossing for Whitesell St. extension. Signalize ramp intersections.	. NON-EXEMPT	2030
Alameda	ALA090018	17-01-0026	ACTC	Truck Parking Facilities in North County (Phase I)	Alameda County: Provide safe parking facilities in north part of Alameda County.	NON-EXEMPT	2040
Alameda	ALA090019	17-01-0007	ACTC	Corridor Mobility Program & Adaptive Ramp Metering	Central Alameda County: I-880/ I-238/ I-580. Install monitoring and signalization I-880, I-238 and I-580.	NON-EXEMPT	2040
Alameda	ALA090020	17-01-0007	Hayward		Hayward: Construct auxiliary lanes on I-880. NB between Industrial Pkwy and Alameda Creek and SB between Industrial Pkwy and Whipple Rd	NON-EXEMPT	2040
Alameda	ALA090021	17-01-0007	Hayward	I-880 NB and SB Auxiliary lanes	Hayward: NB and SB I-880 between West A and Winton. NB I-880 between A St and Paseo Grande.	NON-EXEMPT	2040
Alameda	ALA090026	17-01-0017	Port of Oakland	Outer Harbor Intermodal Terminals (OHIT)	In Oakland: OHIT, a proposed intermodal rail complex, will be located on the former Oakland Army Base and adjacent land. This listing only includes segments implemented by the Port of Oakland. For City	NON-EXEMPT	2030
Alameda	ALA090027	17-01-0015	Port of Oakland	7th St Grade Separation and Por Arterial Improvem	t In Oakland: (1) 7th Street Grade Separation project; (2) Middle Harbor Road Improvements project; and (3) Intelligent Transportation Systems and Technology (ITST) Master Plan	NON-EXEMPT	2030
Alameda	ALA110001	17-10-0041	WETA	Central Bay Operations and Maintenance Facility	WETA: Construct a central bay operations and maintenance facility	NON-EXEMPT	2020
Alameda	ALA110002	17-01-0023	ACTC	I-880/Industrial Parkway West Interchange	At I-880/Industrial Parkway West, reconstruct interchange, add on/off-ramp lanes, widen ramp lanes, provide HOV bypass lanes and routine accommodation for bicyclists and pedestrians.	NON-EXEMPT	2030
Alameda	ALA110003	17-10-0064	BART	Hayward Shop and Yard Expansion	Expansion of the Hayward Shop and Yard to accommodate additional rail vehicles for storage, maintenance and repair.	NON-EXEMPT	2020
Alameda	ALA110046	17-01-0017	Oakland	Oakland Army Base Infrastructure Improvements	In Oakland: At former Oakland Army Base: Implementing Army Base Infrastructure Master Plan including TCIF funded OHIT improvements implemented by City of Oakland. For the related Port project, see	NON-EXEMPT	2030
Alameda	ALA110104	17-01-0001	MTC	Bay Bridge Park	Bay Bridge Park in Alameda County, in Oakland at the Oakland Touchdown of the new East Span of the Bay Bridge (Project previously titled "SFOBB Gateway Park")	NON-EXEMPT	2040
Alameda	ALA130001	17-01-0006	Fremont	Widen Kato Rd from Warren Avenue to Milmont Drive	In Fremont: Widen Kato Road from Warren Avenue to Milmont Drive. Widen Kato Road to four lanes and install bike lanes on both sides of the roadway and modify traffic signal at Kato Rd/Milmont Ave.	NON-EXEMPT	2040

County	TIP ID	RTP ID	Sponsor	Project Title	Project Descripion	Air Quality Descripion	Conformity Analysis Year
Alameda	ALA130005	17-01-0053		Dougherty Road widening	Dublin: Dougherty Road from Sierra Lane to North City Limit: Widen from 4 lanes to 6 lanes		2020
Alameda	ALA130006	17-01-0057	Dublin	Dublin Boulevard widening	In Dublin: Dublin Blvd between Sierra Court and Dublin Court: Widenfrom 4 lanes to 6 lanes.	NON-EXEMPT	2020
Alameda	ALA130014	17-01-0001	Oakland	7th Street West Oakland Transit Village, Phase II	In Oakland: On 7th Street between Wood Street and Peralta Street. Project includes road diet, bicycle lanes, sidewalk enhancement, pedestrian amenities, traffic signal mods, street and pedestrian lights,	NON-EXEMPT - Not Regionally Significant Project	2040
Alameda	ALA130015	17-01-0001	Oakland	Lake Merritt BART Bikeways	Oakland: Various Streets near the Lake Merritt BART Station: Implement road diets, install high quality bikeways and curb ramps, and resurface the street	NON-EXEMPT - Not Regionally Significant Project	2040
Alameda	ALA130017	17-01-0001	Oakland	Oakland - Peralta and MLK Blvd Streetscape Phase I	Oakland: Peralta St from 3rd St to 36th St and MLK Jr. Blvd. from West Grand to 40th St: Phase 1 components include bike lanes and racks, street lights, landscaping, new sidewalks and pedestrian	NON-EXEMPT - Not Regionally Significant Project	2040
Alameda	ALA130024	17-01-0001	Oakland	Lakeside Complete Streets and Road Diet	Oakland: Along Harrison Street and Lakeside Drive between 19th Street and Grand Avenue: implement road diet and install bike and pedestrian facilities	NON-EXEMPT - Not Regionally Significant Project	2040
Alameda	ALA130025	17-01-0004	Fremont	Fremont City Center Multi-Modal Improvements	Fremont: Capital Ave from State St to Fremont Blvd: Construct roadway extension; Various locations around Fremont City Center and Fremont BART Station: Implement multi-modal improvements to	NON-EXEMPT - Not Regionally Significant Project	2040
Alameda	ALA130026	17-01-0004	Berkeley	Shattuck Complete Streets and De-couplet	Berkeley: Shattuck Ave, Shattuck Square and Berkeley Square from Allston Way to University Ave intersection: Reconfigure travel lanes and parking, repair pavement and make other improvements	NON-EXEMPT - Not Regionally Significant Project	2040
Alameda	ALA130027	17-01-0004	Newark	Enterprise Drive Complete Streets and Road Diet	Newark: Enterprise Drive between Filbert Street and approximately 350 feet west of Wells Avenue adjacent to the Dumbarton Transit Oriented Development plan area: Implement Road Diet and rehabilitate	NON-EXEMPT - Not Regionally Significant Project	2040
Alameda	ALA130028	17-01-0004	Berkeley	Hearst Avenue Complete Streets	In Berkeley: Hearst St from Shattuck Ave to Gayley/La Loma: Implement access and safety improvements to Downtown Berkeley PDA for all modes, includes a road diet from Shattuck Ave to Euclid Ave	NON-EXEMPT - Not Regionally Significant Project	2040
Alameda	ALA130032	17-10-0005	BART	BART Metro Priority Track Elements	BART: In Lafayette, Dublin and Millbrae: Provide three critical track extensions in order to provide the BART system with additional operational flexibility and additional capacity, all within existing right of-		2030
Alameda	ALA130034	17-10-0058	ACTC	I-680 NB HOV/HOT Lane	Route I-680: from South of Auto Mall Parkway to State Route 84 in Alameda County, construct NB HOV/HOT Lane.	NON-EXEMPT	2030
Alameda	ALA150001	17-01-0029	ACTC	Route 84 widening, Pigeon Pass to I-680	In Alameda County: On SR-84 from Pigeon Pass to I-680 (PM 17.9/22.9): Widen roadway from 2 lanes to 4 lanes; On I-680 from SR 84 to north of Andrade Creek: Construct aux lane; On I-680: extend SB	NON-EXEMPT	2030
Alameda	ALA150003	17-01-0048	Dublin	Dublin Blvd North Canyons Pkwy Extension	Dublin: Between Dublin Boulevard and North Canyons Parkway: Build roadway extension	NON-EXEMPT	2030
Alameda	ALA150004	17-01-0060	AC Transit	AC Transit: East Bay Bus Rapid Transit	Alameda County: Along Broadway/ International/E 14th corridor from Oakland to San Leandro: Implement BRT including 34 stations, transit signal priority, level-boarding, shelters, off-board ticketing,	NON-EXEMPT	2020
Alameda	ALA150008	17-01-0001	ACTC	East Bay Greenway	Alameda County: Generally along the BART alignment from Lake Merritt BART station to South Hayward BART station: Install a trail facility consisting of Class I & Class IV bikeway facilities. Includes 2 road	NON-EXEMPT - Not Regionally Significant Project	2040
Alameda	ALA150022	17-01-0002	Hayward	City of Hayward Car Sharing Services	Hayward: Various locations: Obtain car sharing services in downtown Hayward and possible additional locations through a competitive RFP process.	NON-EXEMPT - Not Regionally Significant Project	2040

County	TIP ID	RTP ID	Sponsor	Project Title	Project Descripion	Air Quality Descripion	Conformity Analysis Year
Alameda	ALA150042		•	Oakland: Telegraph Ave Bike/Ped Imps and Road Diet	HSIP7-04-014: In Oakland: Telegraph Ave from 29th to 45th St: Install crosswalk enhancements, painted bulb-outs, and painted median refuges; from 29th to 41st St: Implement road diet with buffered	NON-EXEMPT - Not Regionally Significant Project	2040
Alameda	ALA150043	17-01-0004	Oakland	Oakland: Shattuck and Claremont Bike/Ped Imps		NON-EXEMPT - Not Regionally Significant Project	2040
Alameda	ALA150047	17-01-0004	Oakland	Oakland: Telegraph Avenue Complete Streets	In Oakland, on Telegraph Avenue between 20th St and 41st St, implement complete street project inc. road diet, buffered bike lanes, ped crossing improvements, bulbouts, bus boarding islands, traffic	NON-EXEMPT - Not Regionally Significant Project	2040
Alameda	ALA170001	17-01-0020	ACTC	State Route 262 (Mission Blvd) Improvements	In Fremont: Mission Blvd/I-680 IC: widen Mission Blvd to 3 lanes each direction through IC, rebuild the NB and SB I-680 on and off ramps	NON-EXEMPT	2030
Alameda	ALA170004	17-01-0041	ACTC	I-880/West Winton Avenue Interchange	In Hayward: At I-880/West Winton Avenue I/C: Reconstruct I/C including reconfiguration of eastbound to southbound on ramp and new connection to Southland Mall Drive	NON-EXEMPT	2030
Alameda	ALA170005	17-01-0021	ACTC	I-880/Whipple Road Interchange Improvements	In Union City/Hayward: at I-880/Whipple Rd Interchange: Implement full interchange improvements including northbound off-ramp, surface street improvements and realignment, and bike/ped	NON-EXEMPT	2030
Alameda	ALA170006	17-10-0052	BAIFA	ALA-880 Express Lanes	In Alameda/Santa Clara Counties: On I-880 from Hegenberger to Dixon Landing (Southbound) and Dixon Landing to Lewelling (Northbound); Convert HOV lanes to express lanes. Project also references	NON-EXEMPT	2020
Alameda	ALA170008	17-01-0028	ACTC	I-580/680 Interchange HOV/HOT Widening	Alameda County: On I-580 between Hacienda Dr. and San Ramon/Foothill Road and on I-680 between Stoneridge Dr. and Amado: Widen to add one HOV/HOT lane for WB 580 to SB 680 and NB 680 to EB	NON-EXEMPT	2030
Alameda	ALA170009	17-10-0058	ACTC	Widen I-680 NB and SB for EL from SR-84 to Alcosta	Alameda County: Northbound I-680 from Route 84 to Alcosta Boulevard: Widen for express lanes	NON-EXEMPT	2030
Alameda	ALA170010	17-10-0057	ACTC	I-880 NB HOV/HOT: North of Hacienda to Hegenberger	Alameda County: I-880 in the northbound direction from north of Hacienda Ave to Hegenberger Road: Widen to provide one HOV/express lane	NON-EXEMPT	2030
Alameda	ALA170011	17-10-0033	MTC	Bay Bridge Forward - West Grand HOV/Bus Only Lane	In Oakland: Grand Avenue on-ramp: Convert shoulder to Bus/HOV only lane	NON-EXEMPT - Not Regionally Significant Project	2040
Alameda	ALA170042	17-01-0008	ACE	ACE Platform Extensions	ACE System: At Pleasanton, Livermore, Vasco, Tracy, and Manteca stations: Extend existing ACE platforms to accommodate longer train sets	NON-EXEMPT - Not Regionally Significant Project	2040
Alameda	ALA170043	17-01-0004	Oakland	Oakland - 14th Street Safe Routes in the City	In Oakland: On 14th St between Brush St and Oak St: Reduce travel lanes from 4 to 2, add paved Class IV protected bicycle lanes; transit boarding islands; improve ped facilities including refuges, crossings,	NON-EXEMPT	2040
Alameda	ALA170044	17-10-0005	BART	Bay Fair Connection	BART: At and near Bay Fair Station: Modify station and approaches to add one or more additional tracks and one or more passenger platforms for improved train service and operational flexibility	NON-EXEMPT	2030
Alameda	ALA170045	17-01-0038	Dublin	I-580 Interchange Imps at Hacienda/Fallon Rd, Ph 2	In Dublin: (1) 1-580/Fallon Rd I/C Improvements (Phase 2): Reconstruct overcrossing to add lanes; (2) I-580 Hacienda Dr I/C Improvements: Reconstruct overcrossing to add lanes	NON-EXEMPT	2030
Alameda	ALA170046	17-01-0024	Hayward	I-880/A Street Interchange Reconstruction	Hayward: I-880/A St. I/C: Reconstruct interchange to widen A St from 5 to 6 lanes, add bike lanes, and provide additional lane capacity for potential future freeway widening, modify signals and	NON-EXEMPT	2030
Alameda	ALA978004	17-01-0047	ACTC	East-West Connector in Fremont & Union City	In Fremont & Union City: From I-880 to Route 238; Construct new 4- lane roadway and widen existing roadways. Project is phased	NON-EXEMPT	2030

County	TIP ID	RTP ID	Sponsor	Project Title	Project Descripion	Air Quality Descripion	Conformity Analysis Year
Alameda	ALA991081	17-01-0043	Oakland	42nd Ave. & High St. I-880 Access Improv.	Oakland: Widening and re-alignment of local streets in the vicinity of the I-880/42nd & High interchange. Includes modified traffic signals and intersection improvements.	NON-EXEMPT	2020
Contra Costa	CC-010023	17-02-0019	ССТА	I-680/SR 4 I/C Reconstruction - Phases1 & 2	At I-680/SR4: Reconstruct I-680/SR4 I/C, provide 2 lane direct connector from NB 680 to WB SR4 w/slip ramps at Pacheco Blvd, and 2 lane direct WB SR4 to SB I-680. Phases 1 and 2. Env Doc covers all	NON-EXEMPT	2030
Contra Costa	CC-030002	17-02-0039	Hercules	Hercules Intercity Rail Station	In Hercules: From I-80/SR-4 to the future train station: Extend John Muir Pkwy including Bayfront Bridge over Refugio Creek, Refugio Creek Restoration, North Channel Culvert, and multi-use trails, utilities,	NON-EXEMPT	2030
Contra Costa	CC-030004	17-02-0009	Martinez	Martinez Intermodal Station Parking Expansion	Martinez: At the Martinez Intermodal Station: Expand parking from 175 spaces to 600 spaces. Project includes adding a pedestrian and a vehicular bridge to access the parking lot.	NON-EXEMPT	2040
Contra Costa	CC-050025	17-02-0047	BART	E-BART - East Contra Costa Rail Extension	Pittsburg/Antioch: East Contra Costa County; Extend Rail Service from the Pittsburg/Bay Point Station into eastern Contra Costa County	NON-EXEMPT	2020
Contra Costa	CC-050028	17-02-0022	ССТА	I-680 SB HOV Lane Completion	Contra Costa County: I-680 from North Main Street to Livorna in the southbound direction: Construct a HOV lane	NON-EXEMPT	2020
Contra Costa	CC-050030	17-02-0004	CC County	Vasco Road Safety Improvements	Contra Costa County: Vasco Road from Walnut Blvd to the Alameda/Contra Costa County line: widen road and place concrete median barrier for 2.5 miles. Phase 1 completed a 1 mile widening segment.	NON-EXEMPT	2040
Contra Costa	CC-050076	17-02-0026	Richmond	I-80/Central Avenue Interchange Modification	I-80/Central Ave; Ph1 Construct new signals and CMS's to redirect I 80 WB on-ramp traffic during weekend peak periods to I-580. Ph2 connect Pierce to San Mateo to relocate signal at Pierce/Central Ave	- NON-EXEMPT	2030
Contra Costa	CC-070008	17-02-0007	Antioch	Laurel Road Extension	Antioch: On Laurel Road between Hillcrest and SR4 Bypass; Construct new 4 lane divided extension.	NON-EXEMPT	2040
Contra Costa	CC-070009	17-02-0007	Antioch	Slatten Ranch Road Extension	Antioch: On Slatten Ranch Road between Hillcrest Avenue to Wicklow Road; Construct new 4 lane road.	NON-EXEMPT	2040
Contra Costa	CC-070011	17-02-0030	Brentwood	SR4/Brentwood Boulevard Widening - North (Phase I)	Brentwood: Widen SR4/Brentwood Boulevard from 2 to 4 lanes; Phase I: From Havenwood Avenue to Homecoming Way, including widening of bridge over Marsh Creek. traffic signal modifications, and	NON-EXEMPT	2030
Contra Costa	CC-070022	17-02-0013	ССТА	I-680 NB HOV Lane Extension between N.Main & SR242	Walnut Creek/Pleasant Hill/Concord: On I-680 between N. Main St and SR242; Extend Northbound HOV lanes.	NON-EXEMPT	2030
Contra Costa	CC-070024	17-02-0016	Concord	SR 242 / Clayton Road Interchange Improvements	Concord. Construct NB on-ramp and SB off-ramp at the SR242/Clayton Rd Interchange	NON-EXEMPT	2030
Contra Costa	CC-070035	17-02-0021	ССТА	Reconstruct I-80/San Pablo Dam Rd Interchange	San Pablo: I-80/San Pablo Dam Rd I/C: Reconstruct I/C-relocating WB EI Portal on-ramp to the full I/C northwards, providing access to McBryde through a new road from SPDR I/C, and replacing Riverside	NON-EXEMPT	2030
Contra Costa	CC-070046	17-02-0005	El Cerrito	Del Norte Area TOD Complete Street Imps	El Cerrito del Norte BART Station Area: Complete Streets improvements to access, circulation and safety for bicyclists, pedestrians, local and regional bus, rapid bus, and automobile connections to BART	NON-EXEMPT	2040
Contra Costa	CC-070053	17-02-0023	CCTA	SR4: Balfour Road Interchange	Brentwood: Balfour Road/SR4; Construct new interchange.	NON-EXEMPT	2020
Contra Costa	CC-070062			Richmond Ferry Service	WETA: Implement new ferry transit service between Richmond and San Francisco.		2020
Contra Costa	CC-070063	17-02-0007	EB Reg Park Dis	Atlas Road - New Bridge and Roadway Extension	Richmond. Point Pinole Regional Shoreline; Extend Atlas road and construct new 2 lane road bridge with a separated ped/bike trail across UPRR tracks.	NON-EXEMPT	2040
Contra Costa	CC-070075	17-02-0014	CC County	Kirker Pass Road NB Truck Climbing Lanes	Unincorporated Contra Costa County: On Kirker Pass Road from Clearbrook Drive to approximately 1,000 feet beyond the crest of Kirker Pass Road; Construct northbound truck climbing lane and paved	NON-EXEMPT	2020

County	TIP ID	RTP ID	Sponsor	Project Title	Project Descripion	Air Quality Descripion	Conformity Analysis Year
Contra Costa	CC-070078	17-02-0007	Brentwood	John Muir Parkway Extension: Ph. II	Contra Costa County: John Muir Parkway northerly from Briones Valley Rd to a logical termini on Concord Avenue: Extend roadway(1 lane + 1 bike lane per direction).	NON-EXEMPT	2040
Contra Costa	CC-070081	17-02-0015	CC County	Byron Highway - Vasco Road Connection	Contra Costa County: between Byron Highway and Vasco Road: Construct an east-west connection road	NON-EXEMPT	2040
Contra Costa	CC-090019	17-02-0007	San Ramon	Bollinger Canyon Road Widening (Alcosta to SRVB)	San Ramon: Bollinger Canyon Road between Alcosta Blvd and San Ramon Valley Blvd: Widen from six to eight lanes. Project is phased.	NON-EXEMPT	2040
Contra Costa	CC-090023	17-02-0008	Concord	Concord Clayton Road/Treat Blvd Intersection Imps.	Concord: Clayton Rd and Treat Blvd: Constructing geometric improvements and upgrade traffic signal to improve operational efficiency and increase capacity	NON-EXEMPT	2040
Contra Costa	CC-090026	17-02-0032	Concord	Ygnacio Valley Road Widening	Concord: Ygnacio Valley Road from Michigan Boulevard to Cowell Road: widen from 4 lanes to 6 lanes	NON-EXEMPT	2030
Contra Costa	CC-130002	17-02-0047	BART	eBART Railroad Avenue Station	Pittsburg: on eBART corridor at Railroad AVe: Design and construction of station	NON-EXEMPT	2020
Contra Costa	CC-130005	17-02-0008	Pleasant Hill	Golf Club Rd Roundabout and Bike/Ped Improvements	Pleasant Hill: Golf Club Rd from CC Canal Regional Trail to east of Old Quarry Rd, Old Quarry Rd from Golf Club Rd to Chilpancingo Pkwy: Install bike/ped imprvmnts, construct roundabout, and rehab	NON-EXEMPT - Not Regionally Significant Project	2040
Contra Costa	CC-130006	17-02-0003	Concord	Concord BART Station Bike/Ped Access Improvements	Concord: Near the Downtown Concord BART Station: Implement bike/ped access improvements including road diets, buffered bike lanes (0.7 mi), Class 2 bike lanes (0.6 mi), and Class 3 bike routes (0.1	NON-EXEMPT - Not Regionally Significant Project	2040
Contra Costa	CC-130039	17-02-0005	Pittsburg	Pittsburg Multimodal Transit Station Access Imps.	In Pittsburg: At the Northeast corner of Railroad Ave and California Ave: Construct a Kiss-n-Ride lot, add a right-turn lane on California Ave and improve multi-modal access to eBART station.	NON-EXEMPT - Not Regionally Significant Project	2040
Contra Costa	CC-130043	17-10-0049	BAIFA	CC I-680 Southern Segment Express Lanes	In Contra Costa County: On I-680 between Alcosta Boulevard and Livorna Road (northbound) and between Alcosta Boulevard and Rudgear Road (southbound); Convert existing HOV lanes to express lanes.	NON-EXEMPT	2030
Contra Costa	CC-130046	17-02-0019	ССТА	I-680 / SR 4 Interchange Reconstruction - Phase 3	In Pacheco: At the I 680/Route 4 interchange: Widen SR4 in the median to provide a third lane in each direction from Morello Avenue to Port Chicago (SR242). Work includes widening of bridges within	NON-EXEMPT	2030
Contra Costa	CC-130047	17-02-0003	Richmond	37th Street Bicycle & Pedestrian Improvements	Richmond: On 37th St from Cerritto Ave to Center Ave: Install bike lanes and pedestrian countdown heads and upgrade traffic signals; On 37th from Barrett to Chanslor: Implement road diet with one lane	NON-EXEMPT - Not Regionally Significant Project	2040
Contra Costa	CC-150009	17-10-0015	CCTA	CCTA - Carshare 4 All	Contra Costa and Alameda Counties: Richmond, El Cerrito, and Oakland: The program will expand carshare access at transit locations. The expansion of round-trip carsharing services will reduce car	NON-EXEMPT - Not Regionally Significant Project	2040
Contra Costa	CC-150013	17-02-0010	ССТА	SR 4 Integrated Corridor Management	Contra Costa County: Along SR 4 between I-80 in Hercules to the SR 4/SR 160 Interchange in the City of Antioch: Implement Integrated Corridor Management along corridor.	NON-EXEMPT	2030
Contra Costa	CC-150017	17-02-0005	San Pablo	Rumrill Blvd Complete Streets Improvements	In San Pablo: Along Rumrill Boulevard between San Pablo Avenue to the North and Costa Avenue to the South; Complete Streets Improvements and road diet	NON-EXEMPT - Not Regionally Significant Project	2040
Contra Costa	CC-170001	17-02-0052	Danville	San Ramon Valley Blvd Lane Addition and Overlay	In Danville: On San Ramon Blvd between Jewel Terrace and Podva Rd; Lane addition and rehabilitate roadway.	NON-EXEMPT	2020
Contra Costa	CC-170002	17-10-0049	BAIFA	CC-680 Northern Segment Express Lane - Southbound	In Contra Costa County: On I-680 Southbound from Benicia- Martinez Toll Plaza to El Cerro; convert HOV to express lanes and add/modify express lane elements. Project also references RTP ID 230685	NON-EXEMPT	2030

County	TIP ID	RTP ID	Sponsor	Project Title	Project Descripion	Air Quality Descripion	Conformity Analysis Year
Contra Costa	CC-170003	17-10-0060	•	CC-680 Northern Segment Express Lane - Northbound	In Contra Costa County: On I-680 Northbound from Rudgear to Benicia-Martinez Bridge; convert HOV to express lanes, add express lane elements and provide operational improvements. Project also	NON-EXEMPT	2030
Contra Costa	CC-170015	17-02-0030	Brentwood	Brentwood Blvd. Widening Phase II	Brentwood: Brentwood Blvd. between Homecoming Way and Lone Tree Way: Widen existing roadway from 2 to 4 lanes	NON-EXEMPT	2030
Contra Costa	CC-170016	17-02-0033	CC County	Camino Tassajara Realignment	Contra Costa County: Camino Tassajara between Windemere Parkway and the County Line: Realign curves and widen to four lanes	NON-EXEMPT	2030
Contra Costa	CC-170017	17-02-0012	CCTA	I-680 NB Managed Lanes/Op Improvements-Walnut Crk	Walnut Creek: NB I-680 through 680/24 I/C: Complete Managed Lane; Between N. Main and Treat Blvd: Operational Improvements	NON-EXEMPT	2030
Contra Costa	CC-170018	17-02-0020	ССТА	SR-4 Operational Improvements Initial Phases	- Contra Costa County: On SR-4 between I-680 and Bailey Road: Implement operational improvements including adding general purpose and auxiliary lanes at various locations	NON-EXEMPT	2030
Contra Costa	CC-170019	17-02-0046	Oakley	Civic Center Railroad Platform Park & Ride Complex	Oakley: Main Street between 2nd Street and O'Hara Avenue: Build 2 parking lots for multi-modal park, ride, and transit activities. Lots will serve train riders for a future train platform which includes	NON-EXEMPT	2030
Marin	MRN050034	17-03-0006	TAM	US 101 HOV Lanes - Marin- Sonoma Narrows (Marin)	Marin and Sonoma Counties: From SR 37 in Novato to Old Redwood Highway in Petaluma; Convert expressway to freeway and widen to 6 lanes for HOV lanes.	NON-EXEMPT	2030
Marin	MRN070006	17-03-0011	Novato	Novato Boulevard Widening, Diablo to Grant	Novato: Novato Blvd between Diablo and Grant Ave.: Improvements to roadway including including widening existing two/three lanes to four lanes and adding turn lanes, bike lanes, curbs, and sidewalks.	NON-EXEMPT	2030
Marin	MRN110032	17-10-0024	San Anselmo	San Anselmo - Center Blvd Bridge Replace (27C0079)	San Anselmo: Center Blvd Bridge over San Anselmo Creek, at Sycamore Ave: Replace existing 2 lane bridge with 3 lane bridge	NON-EXEMPT - Not Regionally Significant Project	2040
Marin	MRN110035	17-10-0024	Marin County	Mountain View Rd Bridge Replacement - 27C0154	Marin County: On Mountain View Rd. over San Geronimo Creek (Bridge No. 27C0154) near the intersection with Sir Francis Drake Blvd: Replace existing one-lane bridge with a new two-lane bridge	NON-EXEMPT - Not Regionally Significant Project	2040
Marin	MRN130001	17-03-0014	GGBHTD	Larkspur Ferry Terminal Parking Garage	In Larkspur: At the Larkspur Ferry Terminal (LFT): Planning studies for a new three story parking structure	NON-EXEMPT	2040
Marin	MRN150006	17-03-0005	GGBHTD	GGBHTD: Bldg Ridership to Meet Capacity Campaign	Golden Gate Bridge, Highway and Transportation District: Systemwide: Begin several marketing campaigns in the next year focusing on promoting Golden Gate Transit and Golden Gate Ferry use	NON-EXEMPT - Not Regionally Significant Project	2040
Marin	MRN150009	17-10-0036	MTC	Richmond-San Rafael Bridge Access Improvements	In Contra Costa and Marin Counties: On I-580/Richmond-San Rafael Bridge: Convert existing shoulders to an automobile travel lane (EB) and a bike/ped path, construct bike/ped path in Contra Costa	NON-EXEMPT	2020
Napa	NAP110029	17-04-0004	American Canyon	Eucalyptus Drive Realignment Complete Streets	American Canyon: Eucalyptus Dr. from Theresa Rd to Hwy 29: Extend roadway and reconfigure intersection of Eucalyptus Dr and Hwy 29 and Eucalyptus Drive and Theresa Road. Create complete street	NON-EXEMPT - Not Regionally Significant Project	2040
Napa	NAP130006	17-04-0004	American Canyon	Devlin Road and Vine Trail Extension	American Canyon: Devlin Road from the southern terminus 2,500 feet south to Green Island Road: Construct roadway extension and Class I multipurpose path	NON-EXEMPT - Not Regionally Significant Project	2040
Napa	NAP170003	17-04-0006	NVTA	NVTA- Vine Transit Bus Maintenance Facility	Napa County: At an 8 acre site in south Napa County: Construct a new transit maintenance facility for Vine Transit operations	NON-EXEMPT	2040
Regional/Multi- County	MTC050027	17-10-0042	WETA	Ferry Service - Berkeley/Albany	WETA: Berkeley/Albany: Provide ferry service from Berkeley/Albany to San Francisco.	NON-EXEMPT	2030

County	TIP ID	RTP ID	Sponsor	Project Title	Project Descripion	Air Quality Descripion	Conformity Analysis Year
Regional/Multi- County				SF Ferry Terminal/Berthing Facilities	WETA: San Francisco: At the Ferry Terminal; Construct additional ferry docking/berthing facilities in the South Basin to improve ferry access and support WETA berthing/maintenance operational needs.	NON-EXEMPT	2030
Regional/Multi- County	REG070003	17-05-0030 \	WETA	Treasure Island Ferry Service	Treasurer Island: Implement new ferry transit service between Treasure Island and San Francisco/East Bay locations.	NON-EXEMPT	2030
Regional/Multi- County	REG090003	17-10-0013	МТС	Freeway Performance Initiative (FPI)	Regionwide: Design, implement and maintain ramp metering, Traffic Operation Systems (TOS), and other Freeway Performance Initiative (FPI) projects on major congested freeways throughout the region.	NON-EXEMPT	2040
Regional/Multi- County	REG090037	17-10-0006 E	BART	BART: Railcar Procurement Program	BART: Procure 790 Railcars (includes the replacement of 669 Railcars)	NON-EXEMPT	2030
Regional/Multi- County	REG130004	17-10-0054 E	BAIFA	Regional Express Lane Network	Region-wide: Program-level project costs to support the Regional Express Lane Network deployment including: Program costs (planning, coordination, & management); Centralized toll system costs;	NON-EXEMPT	2040
Regional/Multi- County	REG150001	17-01-0026 (	Caltrans	Oakland to San Jose Double Track (Segment 2A)	Between Oakland and San Jose: On UPRR Niles subdivision from MP 6 to MP 35, and the Coast subdivision MP 13 to MP 35, and on the Caltrain Right of Way MP 44 to MP 48: Construct a second mainline	NON-EXEMPT	2040
Regional/Multi- County	REG170004	17-10-0033	MTC	Bay Bridge Forward - Commuter Parking Initiative	Albany and Oakland: Establish commuter parking in East Bay at I-80/Buchanan Ave, I-880/High St, I-880/Fruitvale, including parking management technologies, to encourage carpool and express bus	NON-EXEMPT - Not Regionally Significant Project	2040
Regional/Multi- County	REG170005	17-10-0033	MTC	Bay Bridge Forward - Flexible On-Demand Transit	Region-Wide: Provide on-demand transit services between East Bay and San Francisco, including related supportive transportation demand management strategies.	NON-EXEMPT - Not Regionally Significant Project	2040
Regional/Multi- County	SON090002	17-03-0015	SMART	Sonoma Marin Area Rail Corridor	Between Sonoma and Marin Counties: Implement passenger rail service and non-motorized pathway on NWP rail line. Project also references RTP ID 22001	NON-EXEMPT	2020
Regional/Multi- County	VAR170003	17-10-0053 E	BAIFA	ALA/CC-80 and Bay Bridge Approach Express Lanes	In Alameda/Contra Costa counties; On I-80 from the Carquinez Bridge to Powell and the Bay Bridge Approaches; Convert HOV lanes to express lanes. Project also references RTP IDs 230657 and 240741	NON-EXEMPT	2030
Regional/Multi- County	VAR170013	17-10-0033	MTC	Bay Bridge Forward - Casual Carpool	In San Francisco and along I-80 corridor: Establish and improve casual carpool pick-up locations at key locations in San Francisco and along I-80 and in East Bay.	NON-EXEMPT - Not Regionally Significant Project	2040
San Francisco	SF-010015	17-10-0039	ГВЈРА	Transbay Term/Caltrain Downtown Ext - Ph.1	San Francisco: Transbay Transit Center; Replacement and expansion of the terminal at the present site.	NON-EXEMPT	2020
San Francisco	SF-010037	17-10-0038	SFMTA	SF Muni Third St LRT Phase 2 - New Central Subway	San Francisco: North-south alignment under 4th St. to Market, then under Geary to Stockton & under Stockton to Clay St; Extend the Light Rail line project includes procurement of four LRVs.	NON-EXEMPT	2030
San Francisco	SF-010038	17-05-0008	SF DPW	Bayview Transportation Improvements	In San Francisco: From US 101 to the Hunters Point Shipyard along: 25th, I280-Illinois; Cesar Chavez, US101-Illinois; Illinois, 25th Cargo; Cargo, Illinois-Jennings; Jennings, Cargo-Evans; Evans, Cesar	NON-EXEMPT	2040
San Francisco				Transbay Terminal/Caltrain Downtown Ext: Ph. 2	San Francisco: Transbay Terminal; Extend Caltrain commuter rail service from Fourth/Townsend to Transbay Transit Center.	NON-EXEMPT	2030
San Francisco	SF-070003	17-05-0042	SFMTA	Historic Streetcar Extension to Fort Mason	San Francisco: From Fisherman's Wharf through National Park Service lands in Aquatic Park to Fort Mason; Extend the E-line or the current F-line service.	NON-EXEMPT	2030
San Francisco	SF-070004	17-05-0021	SFMTA	Geary Bus Rapid Transit	Muni: On Geary Boulevard; Design and implement a BRT project.	NON-EXEMPT	2030
San Francisco	SF-070005	17-05-0033	SFMTA	Van Ness Avenue Bus Rapid Transit	Muni: On Van Ness Avenue from Mission to Lombard; Design and implement a BRT project. Project is phased. Project also references RTP IDs 240745 and 240471	NON-EXEMPT	2020

County	TIP ID	RTP ID	Sponsor	Project Title	Project Descripion	Air Quality Descripion	Conformity Analysis Year
San Francisco	SF-090004	17-05-0008	•	•	In San Francisco: Harney Way from US 101 to Jamestown:Improvements including right-of-way engineering, land acquisition for future widening of roadway, design, landscaping and sidewalk	NON-EXEMPT	2040
San Francisco	SF-090012	17-05-0013	SFMTA	Additional Light Rail Vehicles to Expand Muni Rail	SFMTA: Procure 24 expansion light rail vehicles (LRVs).	NON-EXEMPT	2040
San Francisco	SF-090016	17-05-0031	SFMTA	Transit Center in Hunters Point	Muni:Transit Center in Hunters Point; Construct 10 bays, Low-level platform, Operator restroom, bus shelters, Electrical ductbank for MUNI power, etc	NON-EXEMPT	2040
San Francisco	SF-090018	17-05-0010	SFMTA	Oakdale-Palou Interim High- Capacity Bus Corridor	Muni: Transit Preferential improvements for the Palou Avenue corridor, including bus bulbs, up to six traffic signals with transit signal priority, new bus shelters and pedestrian safety treatments.	NON-EXEMPT	2040
San Francisco	SF-090019	17-05-0031	SFMTA	Extended Trolleybus Service into Hunters Point	SFMTA: Procure 10 electric trolley vehicles and construct 1 mile overhead wire infrastructure to extend High-Capacity Bus Service from existing transit corridor in the Bayview to Hunters Point (24)	NON-EXEMPT	2040
San Francisco	SF-090020	17-05-0032	SFMTA	Geneva Harney BRT Infrastructure: Central Segment	SFMTA: From Executive Park/Harney Way under US 101 to SF/Daly City line on Geneva Avenue: Construct bus rapid transit facilities	NON-EXEMPT	2030
San Francisco	SF-090023	17-05-0032	SFMTA	Geneva Harney BRT Infrastructure: Eastern Segment	SFMTA: Bayview and Hunters Point: from Executive Park/Harney Way to Hunters Point Transit Center via Candlestick/Hunters Pt. Shipyard development: Construct extension of Geneva Harney BRT. Project	NON-EXEMPT	2030
San Francisco	SF-090032	17-05-0014	SFMTA	SFMTA: Muni Forward Capital Implementation Program	SFMTA: Design and construction of investments focused on reliability improvements, travel time reductions, and Muni route updates. This is a phased project.	NON-EXEMPT	2030
San Francisco	SF-110002	17-05-0008	SFMTA	Mission Bay/UCSF Multi-Modal Transportation Imps.	San Francisco: Mission Bay: street additions, connections, realignments, improvements and enhancements; widen I-280/Mariposa off-ramp; and construct a transit loop for the T-third light rail line.	NON-EXEMPT	2040
San Francisco	SF-110006	17-05-0027	SF DPW	Hunters Pt Shipyard and Candlestick Pt Local Roads	In San Francisco: Hunters Point Shipyard and Candlestick Point: Implement new local streets to support multi-modal mixed use development. The project is phased.	NON-EXEMPT	2040
San Francisco	SF-110045	17-05-0014	SFMTA	SFMTA: 8X Customer First Program	San Francisco: 8X line: Implement Transit Corridor Improvements including colorizing existing dedicated transit lanes, TSP, wayfinding improvements and transit arrival prediction sign, vehicle branding,	NON-EXEMPT	2030
San Francisco	SF-110049	17-05-0030	SF County TA	Treasure Island Congestion Pricing Program	San Francisco: Treasure Island: Implement Congestion Pricing Program. project is phased	NON-EXEMPT	2030
San Francisco	SF-130001	17-05-0016	SF DPW	SF- Better Market Street Transportation Elements	In San Francisco: Market St from Steuart St to Octavia Blvd: improve roadway, including resurfacing, sidewalk and transit boarding improvements, transit connections, traffic signals, transportation	NON-EXEMPT	2030
San Francisco	SF-130002	17-05-0037	SFMTA	Implement Parkmerced Street Network	In San Francisco: Implement Parkmerced Street Network (includes a new street network, traffic calming, pedestrian improvements, biking improvements, streetscape improvements, and transit/shuttle		2030
San Francisco	SF-130004	17-05-0030	SF County TA	Treasure Is/Yerba Buena Is Street Improvements	On Treasure Island: Implement Treasure Island/Yerba Buena Island street network Project includes a new street network, traffic calming, bike & pedestrian improvements, streetscape and transit/shuttle	I NON-EXEMPT	2030
San Francisco	SF-130005	17-05-0030	SF County TA	Treasure Island Pricing Mobility Improvements	In Treasure Island: Pricing Program Mobility Improvements including Transit Capital and maintenance improvements. The project is phased	NON-EXEMPT	2030

County	TIP ID	RTP ID	Sponsor	Project Title	Project Descripion	Air Quality Descripion	Conformity Analysis Year
San Francisco	SF-130006	17-05-0031		Southeast Waterfront Transportation Improvements	San Francisco: Between HP Shipyard and Candlestick Pt: improve roadways to facilitate 5-mile, multi-modal corridor, connecting project area with the Bayshore Intermodal Station. Project development and	NON-EXEMPT	2040
San Francisco	SF-130007	17-05-0008	SF DPW	HOPE SF Street Network - Hunters View	In San Francisco: Hunters View in Southeast: realign existing streets and add new streets at public housing sites to improve transit, walking, and biking. Project is phased.	NON-EXEMPT	2040
San Francisco	SF-130011	17-05-0004	SF DPW	SF- Second Street Complete Streets and Road Diet	In San Francisco: On Second Street between Market and King; Design and construct a complete streets project including the removal of a vehicular travel lane from Market to Townsend	NON-EXEMPT - Not Regionally Significant Project	2040
San Francisco	SF-130015	17-05-0004	SFMTA	Mansell Corridor Complete Streets	San Francisco: Mansell Ave from University to Brazil and Persia St from Brazil to Dublin: Implement complete streets improvements, including reduced, separated and relocated vehicular lanes, and bike/ped	NON-EXEMPT - Not Regionally Significant Project	2040
			SF County TA	SF Downtown Congestion Pricing	San Francisco: In the downtown area: Implement a demonstration value pricing (tolls and incentives) program	NON-EXEMPT	2030
San Francisco	SF-130019	17-05-0004	SFMTA	Eddy and Ellis Traffic Calming Improvement Project	San Francisco: On Eddy St between Leavenworth and Cyril Magnin and on Ellis St between Jones and Cyril Magnin: Convert one-way streets to two-way streets and implement pedestrian and traffic calming	NON-EXEMPT - Not Regionally Significant Project	2040
San Francisco	SF-130021	17-05-0008	Port of SF	Pier 70 19th Street & Illinois Street Sidewalk	San Francisco: 19th St from Illinois St to approximately 600' east: Construct new 19th St roadway and bike/ped improvements; On Illinois Street from 18th and 19th: construct new sidewalk and other	NON-EXEMPT - Not Regionally Significant Project	2040
San Francisco	SF-150008	17-05-0008	SF County TA	Quint-Jerrold Connector Road	San Francisco: From Oakdale Ave to Jerrold Ave: Provide an alternate access route between Oakdale and Jerrold Avenues and across the Caltrain tracks, to be coordinated with Caltrain's Quint Street Bridge	NON-EXEMPT - Not Regionally Significant Project	2040
San Francisco	SF-170001	17-05-0019	Port of SF	Mission Bay Ferry Terminal	San Francisco: At the eastern terminus of 16th St: Construct new ferry landing to service San Francisco Mission Bay and Central Waterfront as a part of the Bay area ferry transit system	NON-EXEMPT	2030
San Francisco	SF-170013	17-05-0008	SF DPW	HOPE SF Street Network - Sunnydale and Potrero	San Francisco: Sunnydale and Potrero neighborhoods: Construct new and realigned street networks throughout the two remaining HOPE SF sites, including traffic calming pedestrian and bike network, and	NON-EXEMPT	2040
San Francisco	SF-990004	17-05-0013	SFMTA	Islais Creek Motor Coach Facility	Muni: Islais Creek Motor Coach Facility; Develop a new operating division to replace the Kirkland motor coach operating facility when it is vacated for redevelopment. Phase 2 will construct a Maintenance	NON-EXEMPT	2040
San Francisco	SF-991030	17-05-0022	SF County TA	US 101 Doyle Drive Replacement	San Francisco: US 101 (Doyle Drive) from Lombard Street/Richardson Avenue to Route 1 Interchange; Replace/rehabilitate roadway.	NON-EXEMPT	2020
San Mateo	SM-050001	17-06-0034	Pacifica	SR 1 - Fassler to Westport Drive Widening	In Pacifica: Route 1 between Fassler Ave. & Westport Dr.; Add an additional lane in each direction.	NON-EXEMPT	2030
San Mateo	SM-050027	17-06-0010	Redwood City	US 101 / Woodside Interchange Improvement	Redwood City: US101/Woodside; Reconstruct and reconfigure interchange.	NON-EXEMPT	2030
San Mateo	SM-070008	17-07-0065	Caltrain	Caltrain South Terminal Phase II and III	Phase II of this project is to construct an additional mainline track and new signal controls just north of Diridon Station. Phase III is to install an additional mainline track and signal controls just south of	NON-EXEMPT	2040
San Mateo	SM-090004	17-06-0021	Brisbane	US 101/Candlestick Interchange	In San Mateo County: U.S. 101/Candlestick Point Interchange - Planning and environmental studies for interchange reconfiguration to allow for safer and better flow of traffic	NON-EXEMPT	2040
San Mateo	SM-090007	17-06-0040	Redwood City	Blomquist Street Extension	In Redwood City: On Blomquist Street; extend from Seaport Blvd to Bair Island Road. Project may be phased.	NON-EXEMPT	2030

County	TIP ID	RTP ID	Sponsor	Project Title	Project Descripion	Air Quality Descripion	Conformity Analysis Year
San Mateo	SM-090008	17-06-0017	San Carlos	US101/Holly Interchange modification	City of San Carlos: At Holly St./ 101 Interchange Modification; Widen east bound to north bound ramp to two lanes and eliminate north bound to west bound loop	NON-EXEMPT	2020
San Mateo	SM-090009			US 101 Aux lanes from Sierra Point to SF Cnty Line	San Mateo County: On US 101 from Sierra Point to SF County Line; Construct auxiliary lanes or managed lanes. Project also references RTP ID 240060 for managed lanes		2030
San Mateo	SM-090014	17-06-0009	CCAG	Improve US 101 operations near Rte 92	City of San Mateo:On US 101; Operational improvements near Route 92	NON-EXEMPT	2030
San Mateo	SM-090015	17-06-0023	Half Moon Bay	Route 1 improvements in Half Moon Bay	In Half Moon Bay: On Route 1; Improve safety on Route 1, including adding protected left and right turn lanes at Route 1, adding through lanes on Route 1 at signalized intersections, and constructing new		2030
San Mateo	SM-110002	17-06-0030	WETA	WETA: Redwood City Ferry Service	WETA: Redwood City; Environmental clearance and design of ferry transit service between Redwood City and San Francisco	NON-EXEMPT	2040
San Mateo	SM-110003	17-06-0011	SSF	US 101/Produce Avenue Interchange	South San Francisco: On US Highway 101 from Utah Avenue on the east side to the vicinity of Produce Avenue on the west side: Construct a local interchange	NON-EXEMPT	2030
San Mateo	SM-130021	17-06-0003	Burlingame	Carolan Ave Complete Streets and Road Diet	Burlingame: Carolan Ave between Broadway and Oak Grove Ave: Implement road diet by converting a 4-lane roadway into a 2-lane roadway with a center turn lane, Class II bike lanes, and intersection	NON-EXEMPT - Not Regionally Significant Project	2040
San Mateo	SM-150017	17-07-0075	CCAG	US 101 HOV/ HOT from Santa Clara to I-380	In San Mateo County: On US 101 between 2 miles south of the Santa Clara County Line (P.M. 50.6 in SCL) and I-380: Install an HOV/Express Lane. Project also references RTP ID 240466	NON-EXEMPT	2030
San Mateo	SM-170003	17-06-0036	San Bruno	SR-35 (Skyline Blvd) Widening from I-280 to Sneath	Widens Skyline Blvd. (SR 35) between I-280 and Sneath Lane. It is currently the last portion of what is otherwise a four lane roadway along Skyline Blvd. The project widens approximately 1.3 miles of the	NON-EXEMPT	2030
San Mateo	SM-170004	17-06-0004	Pacifica	Manor Drive Overcrossing and Milagra On Ramp	In Pacifica: Hwy 1 and Manor Drive I/C: Widen the existing overcrossing; Hwy 1 and Milagra: Construct a new on-ramp; Both intersections: install signals	NON-EXEMPT	2040
Santa Clara	BRT030001	17-07-0012	VTA	BART - Berryessa to San Jose Extension	BART: Extend BART from Berryessa Station to San Jose and Santa Clara. (Please see expanded project description for more details.)	NON-EXEMPT	2030
Santa Clara	SCL030006	17-07-0038	San Jose	US 101 / Blossom Hill I/C Reconst & Road Widening	San Jose: US-101/Blossom Hill Rd interchange; widen Blossom Hill Road and reconstruct interchange to provide an additional lane in each direction, including the bridge structure over US-101 plus other		2030
Santa Clara	SCL050009	17-07-0061	VTA	Capitol Expressway LRT Extension- Phase II	In the East Valley: The Capitol Avenue light rail line from the existing Alum Rock Transit Center to a rebuilt Eastridge Transit Center (2.6 miles): provide light rail extension	NON-EXEMPT	2030
Santa Clara	SCL070004	17-07-0027	San Jose	US 101 / Mabury New Interchange	In San Jose: US 101/Mabury interchange; Construct full interchange.	NON-EXEMPT	2030
Santa Clara	SCL090003	17-07-0005	San Jose	San Jose Charcot Avenue Extension Over I-880	San Jose: Charcot Avenue Extension over I-880; Extend new 2-lane roadway with bike lanes and sidewalks providing new multi-modal connection to the North San Jose employment center.	NON-EXEMPT	2040
Santa Clara	SCL090005	17-07-0005	San Jose	Coleman Avenue Widening from I-880 to Taylor St.		NON-EXEMPT	2040
Santa Clara	SCL090016	17-07-0022	VTA	New SR152 Alignment Study	Santa Clara/ San Benito counties: Complete PA&ED for new alignment of SR152 between US101 and SR156 in Santa Clara and San Benito counties.	NON-EXEMPT	2040
Santa Clara	SCL090017	17-07-0005	Santa Clara Co	Montague Expwy Widening - Trade Zone-I-680	In Santa Clara County: Widen Montague Expressway between Trade Zone and I-680.	NON-EXEMPT	2040
Santa Clara	SCL090019	17-07-0063	San Jose	San Jose International Airport People Mover	In San Jose: Planning studies and environmental for automated transit service that connects the San Jose Mineta International Airport to VTA's Gudalupe LRT, Caltrain and future BART stations as well as	NON-EXEMPT	2040

County	TIP ID	RTP ID	Sponsor	Project Title	Project Descripion	Air Quality Descripion	Conformity Analysis Year
Santa Clara	SCL090030	17-07-0074 V	·	SR 85 Express Lanes	In Santa Clara County: Implement roadway pricing on SR 85 carpool lane from US 101 in San Jose to US 101 in Mountain View.	NON-EXEMPT	2030
Santa Clara	SCL090040	17-07-0062 V	ΓΑ	LRT Extension to Vasona Junction	In Campbell: Extend the light-rail line from the existing Winchester Station to a new Vasona Junction Station, near Route 85.	NON-EXEMPT	2030
Santa Clara	SCL110002	17-07-0075 V	ΓΑ	Santa Clara County - US 101 Express Lanes	In Santa Clara County: From Cochrane Rd. in Morgan Hill to San Mateo County line in Palo Alto: Implement roadway pricing on US 101 carpool lane	NON-EXEMPT	2030
Santa Clara	SCL110005	17-07-0077 VT	ΓΑ	BART - Warm Springs to Berryessa Extension	In Santa Clara County: This project will extend BART from Warm Springs to the future Berryessa Station in San Jose, California.	NON-EXEMPT	2020
Santa Clara	SCL110006	17-07-0005 Sa	an Jose	San Jose - Autumn Street Extension	In San Jose: Autumn St between Julian Street and San Carlos Street: Widen, partially realign, and extend Autumn Street to adequately accommodate projected traffic demand.	NON-EXEMPT	2040
Santa Clara	SCL110007	17-07-0078 Sa	anta Clara Co	San Tomas Expressway Widening	In Santa Clara County: Widen San Tomas Expressway between El Camino Real and Williams Road including adding sidewalks.  Project is phased.	NON-EXEMPT	2040
Santa Clara	SCL110008	17-07-0070 VT	ГА	SR 237 Express Lanes: North 1s St to Mathilda Ave	t In Santa Clara County: On SR-237 from Mathilda Ave to North 1st St.: Implement roadway pricing carpool lane; On SR-237 from I-880 to Mathilda Avenue: Operational Improvements in terms of restriping	NON-EXEMPT	2030
Santa Clara	SCL110009	17-07-0013 V	ГА	El Camino Real Bus Rapid Transit	In Santa Clara County: Implement Bus Rapid Transit improvements on El Camino Real/The Alameda including: dedicated guideways, signal prioritization, low-floor boarding, ticket vending machines,	NON-EXEMPT	2030
Santa Clara	SCL110010	17-07-0059 VT	ГА	VTA: Stevens Creek Bus Rapid Transit	In Santa Clara County: Stevens Creek corridor: Implement Bus Rapid Transit improvements including dedicated guideways, signal prioritization, low-floor boarding, ticket vending machines, premium BRT	NON-EXEMPT	2030
Santa Clara	SCL130001	17-07-0033 V	ΓΑ	SR 237/US 101/Mathilda Interchange Modifications	In Sunnyvale: Modify US 101/Mathilda and SR 237/Mathilda interchanges to relieve congestion and improve local circulation.	NON-EXEMPT	2030
Santa Clara	SCL150018	17-10-0015 V	ГА	Peery Park Rides	In Sunnyvale: Peery Park area: Implement flexible transit service as part of a trip reduction strategy	NON-EXEMPT - Not Regionally Significant Project	2040
Solano	SOL030002	17-08-0015 Fa	airfield	Fairfield/Vacaville Intermodal Rail Station	In Fairfield: Capitol Corridor; Construct train station with passenger platforms, pedestrian undercrossing, highway overcrossing, park and ride lot,bike and other station facilities. Project is phased.	NON-EXEMPT	2030
Solano	SOL050009	17-08-0007 Di	xon	Parkway Blvd/UPRR Grade Separation	In Dixon: Parkway Blvd from Valley Glen Dr. to Pitt School Rd: Construct new 4 lane roadway and overcrossing of UPRR & Porter Rd; Pitt School Rd from south of Hillview Drive to Porter Rd: widen shoulders	NON-EXEMPT - Not Regionally Significant Project	2040
Solano	SOL070020	17-10-0061 ST	ГА	I-80/I-680/SR 12 Interchange Project	Fairfield: Improve I-80/I-680/Route 12 I/C(Ph 1), including connecting I-80 to SR 12 W, I-680 NB to SR 12W (Jameson Canyon), I-80 to I-680 (+ Express Lane Direct connectors), build local I/C and build	NON-EXEMPT	2030
Solano	SOL090001	17-10-0023 Va	acaville	I-505/Vaca Valley Off-Ramp and Intersection Imprv.		NON-EXEMPT	2040
Solano	SOL090015	17-08-0010 Sc	olano County	Redwood-Fairgrounds Dr Interchange Imps	Solano County: I-80/Redwood St. I/C and SR 37/Fairgrounds Dr. I/C: Implement I/C and safety improvements; Fairgrounds Dr. between Redwood St. and SR 37 (2.1 lane miles): Remove left turn lane and	NON-EXEMPT	2030

County	TIP ID	RTP ID	Sponsor	Project Title	Project Descripion	Air Quality Descripion	Conformity Analysis Year
Solano	SOL110001	17-10-0044	MTC	I-80 Express Lanes - Fairfield & Vacaville Ph I&II	I-80 in Solano County from Red Top Rd to I-505: Convert existing HOV to HOT & Construct new HOT lanes from Air Base Parkway to I-505. Project also references RTP ID 230660	NON-EXEMPT	2030
Solano	SOL110003	17-08-0012	STA	Jepson: Vanden Road from Peabody to Leisure Town	Jepson Parkway segment: Vanden Road project from Peabody Road to Leisure Town Road.	NON-EXEMPT	2030
Solano	SOL110004	17-08-0012	STA	Jepson: Walters Rd Ext - Peabody Rd Widening	Jepson Parkway segment: Walters Road Extension - Peabody Widening.	NON-EXEMPT	2030
Solano	SOL110005	17-08-0012	STA	Jepson: Leisure Town Road from Vanden to Commerce	Jepson Parkway segment: Leisure Town Road from Vanden Road to Commerce. Project is phased	NON-EXEMPT	2030
Solano	SOL110006	17-08-0012	STA	Jepson: Leisure Town Road (Commerce to New Ulatis)	Reconstruct and widen Leisure, from 900 feet South of Commerce Place to South of New Ulatis Creek	NON-EXEMPT	2030
Solano	SOL110007	17-08-0015	Fairfield	Fairfield Transportation Center - Phase 3	In Fairfield: Fairfield Transportation Center; Contruct second parking structure with approximately 600 automobile parking spaces and access improvements.	NON-EXEMPT	2030
Solano	SOL110009	17-08-0015	Vacaville	Vacaville Intermodal Station - Phase 2	In Vacaville: Construction of a 137 stall surface parking lot.	NON-EXEMPT	2030
Solano	SOL110037	17-08-0004	Vallejo	Sonoma Boulevard Improvements HSIP5-04-031	Vallejo: Sonoma Blvd between Georgia St and Florida St: Implement road diet - reduce travel lanes from 4 to 3, add a two- way left-turn lane or median, and add bike lanes	NON-EXEMPT - Not Regionally Significant Project	2040
Solano	SOL990018	17-08-0008	Vallejo	I-80 / American Canyon Rd overpass Improvements	Vallejo: American Canyon Road overpass at Hwy. 80; capacity and safety improvements.	NON-EXEMPT	2040
Sonoma	SON010001	17-09-0005	Caltrans	Son 101 HOV - SR 12 to Steele & Steele Lane I/C	In Santa Rosa: On 6th St. between Morgan St and Davis St: the construction of 280 feet of roadway with two new travel lanes and a westbound left turn lane; from SR 12 to Steele Lane: follow-up	NON-EXEMPT	2040
Sonoma	SON010019	17-09-0005	Son Co TA	Son 101 HOV - Steele Lane to Windsor (North)	Santa Rosa-Windsor: US 101 btw Steele Lane in Santa Rosa and Windsor River Road in Windsor; Widen from 4 to 6 lanes for High Occupancy Vehicle (HOV) lanes and implement landscaping.	NON-EXEMPT	2040
Sonoma	SON010024	17-09-0005	Son Co TA	Son 101 HOV - Redwood Hwy to Rohnert Park Expwy	Petaluma-Rohnert Park: US 101 Btw Old Redwood Hwy in Petaluma & Rohnert Park Expwy: widening roadway from 4 to 6 lanes for HOV and implement landscaping	NON-EXEMPT	2040
Sonoma	SON050001	17-09-0004	Sonoma County	Laughlin Bridge over Mark West Crk 20C0246	Mark West Creek Bridge: Laughlin Rd/Brickway Blvd Extension; Construct new 2 lane bridge.	NON-EXEMPT	2040
Sonoma	SON070004	17-09-0006	Son Co TA	US 101 Marin/Sonoma Narrows (Sonoma)	Marin and Sonoma Counties: From SR37 in Novato to Old Redwood Highway in Petaluma, convert expressway to freeway, construct NB auxillary lane between Lakeville Highway and East Washigton Street,	NON-EXEMPT	2030
Sonoma	SON090005	17-09-0004	Son Co TA	US 101 Airport I/C (North B)	In Sonoma County: Replace Airport Blvd overcrossing and reconstruct interchange with US 101. Improve operations between Airport and Fulton. Construct soundwalls. (Project is the second phase of the	NON-EXEMPT	2040
Sonoma	SON130017	17-09-0003	Santa Rosa	Santa Rosa Cmplt Sts Road Diet on Transit Corridor		NON-EXEMPT - Not Regionally Significant Project	2040
Sonoma	SON150006	17-09-0010	Santa Rosa	US 101 Hearn Ave Interchange	Santa Rosa: US 101/Hearn Avenue over-crossing/interchange: Replace the US 101/Hearn Avenue over-crossing/interchange with a new over crossing/interchange including bike lanes, sidewalks, and re-	NON-EXEMPT	2030
Sonoma	SON150010	17-10-0015	Son Co TA	Santa Rosa Car Share	Santa Rosa: Various locations: Establish nine car share vehicles at four pods.	NON-EXEMPT - Not Regionally Significant Project	2040

County	TIP ID	RTP ID	Sponsor	Project Title	Project Descripion	Air Quality Descripion	Conformity Analysis Year
Alameda	ALA010003		Alameda County	Crow Canyon Safety Improvements	Alameda County: On Crow Canyon Road: from I-580 north to the Alameda/Contra Costa County line; Safety improvements, shoulder widening and curve realignment.	EXEMPT (40 CFR 93.126) - Shoulder	2040
Alameda	ALA010034	17-10-0026	AC Transit	AC Transit: Facilities Upgrade	AC Transit: Agency's facilities & equipment upgrades.	EXEMPT (40 CFR 93.126) - Reconstruction or renovation of transit buildings and structures (e.g., rail or bus buildings, storage and maintenance facilities, stations, terminals, and ancillary structures)	2040
Alameda	ALA010052	17-01-0003	Newark	Central Avenue Railroad Overpass at UPRR	Newark: On Central Avenue at the Union Pacific Railroad tracks; Construct grade separation. No new lanes. Project is phased	EXEMPT (40 CFR 93.126) - Railroad/highway crossing	2040
Alameda	ALA010056	17-01-0008	ACE	ACE Track Improvements.	ACE: From Stockton to San Jose: Corridor improvements for signaling, grade crossing, track and other cost associated	EXEMPT (40 CFR 93.126) - Rehabilitation or reconstruction of track structures, track, and trackbed in existing rights-of-way	2040
Alameda	ALA030002	17-01-0003	Alameda County	Alameda: Vasco Road Safety Improvements	Livermore: On Vasco Road from 1,000' South of Dalton Ave to CC County line; Realign roadway, provide standard shoulder widths, install median barriers and add truck-climbing lanes. (Total length of	EXEMPT (40 CFR 93.126) - Truck climbing lanes outside the urbanized area	2040
Alameda	ALA030030	17-10-0026	LAVTA	LAVTA: Preventive Maintenance	LAVTA: Preventive Maintenance Program for Agency Fleet.	EXEMPT (40 CFR 93.126) - Rehabilitation of transit vehicles	2040
Alameda	ALA050035	17-01-0001	Alameda County	Cherryland/Ashland/CastroValley /Fairview SidwlkImp	Cherryland, Ashland, Castro Valley, Fairview, San Lorenzo and other Unincorporated Areas of Alameda County: Sidewalk improvements in the vicinity of Schools within unincorporated Alameda County area.	EXEMPT (40 CFR 93.126) - Bicycle and pedestrian facilities	2040
Alameda	ALA050079	17-01-0040	Berkeley	I-80 Gilman Interchange Reconfiguration	Berkeley: On Gilman Avenue at I-80; Reconfigure interchange providing dual roundabout at the entrance & exits from I-80 as well as the Eastshore Highway and West Frontage Road.	EXEMPT (40 CFR 93.127) - Changes in vertical and horizontal alignment	2030
Alameda	ALA070009	17-01-0030	ACTC/Oak/Ala	Oakland/Alameda Freeway Access Project	Oakland: Between Oak Street and Union Street; Reconfigure interchange and intersections to improve connections between I-880, the Posey and Webster tubes and the downtown Oakland area.	EXEMPT (40 CFR 93.127) - Changes in vertical and horizontal alignment	2030
Alameda	ALA070039	17-01-0001	Oakland	Oakland Waterfront Bay Trail	Oakland: From Emeryville border to San Leandro border; Construct new segments of the Bay Trail.	EXEMPT (40 CFR 93.126) - Bicycle and pedestrian facilities	2040
Alameda	ALA070054	17-01-0018	Port of Oakland	California Inter-regional Rail Intermodal Study	Port of Oakland: Study to determine the feasibility of a freight rail shuttle system between the Port and inland points in the Central Valley.	EXEMPT (40 CFR 93.126) - Engineering to assess social, economic, and environmental effects of the proposed action or alternatives to that action	2020
Alameda	ALA090022	17-10-0024	Alameda County	Estuary Bridges Seismic Retrofit and Repairs	Oakland: Seismic retrofit and repairs of 3 Oakland Estuary bridges	EXEMPT (40 CFR 93.126) - Widening narrow pavements or reconstructing bridges (no additional travel lanes)	2040
Alameda	ALA090023	17-10-0024	Alameda County	Fruitvale Ave Roadway Bridge Retrofit	Alameda County: Retrofit Fruitvale Roadway Bridge a lifeline facility	EXEMPT (40 CFR 93.126) - Widening narrow pavements or reconstructing bridges (no additional travel lanes)	2040
Alameda	ALA090065	17-10-0026	BART	BART: Fare Collection Equipment	BART: Systemwide: Acquire and install fare collection equipment.	EXEMPT (40 CFR 93.126) - Purchase of operating equipment for vehicles (e.g., radios, fareboxes, lifts, etc.)	2040
Alameda	ALA090068	17-01-0004	BART	MacArthur BART Plaza Remodel	Oakland: MacArthur BART Station: Renovate the entry plaza	EXEMPT (40 CFR 93.126) - Reconstruction or renovation of transit buildings and structures (e.g., rail or bus buildings, storage and maintenance facilities, stations, terminals, and ancillary structures)	2040
Alameda	ALA110008	17-10-0026	AC Transit	AC Transit State of Good Repair Program	AC Transit: The project is intended to bring AC Transit's revenue fleet up to a SGR by implementing new SGR process and software in order to reduce operating costs.	EXEMPT (40 CFR 93.126) - Rehabilitation of transit vehicles	2040
Alameda	ALA110032	17-01-0004	BART	Downtown Berkeley BART Plaza/Transit Area Imps.	In Berkeley: Area around Downtown Berkeley BART Station: Streetscape improvements; design/construction of custom bus shelter, canopy design for 5 secondary BART entries and construction of one;	EXEMPT (40 CFR 93.126) - Bicycle and pedestrian facilities	2040

County	TIP ID	RTP ID	Sponsor	Project Title	Project Descripion	Air Quality Descripion	Conformity Analysis Year
Alameda	ALA110033	17-01-0003		•	Alameda County: Countywide SR2S Program including education & outreach in various K-12 schools, ridesharing, & project development.		
Alameda	ALA110072	17-01-0004	Oakland	Lake Merritt Improvement Project	In Oakland: Adjacent to Lake Merritt: Reconfigure roadways and construct paths, walls, structures, lighting, parking and landscaping; no added capacity	EXEMPT (40 CFR 93.126) - Bicycle and pedestriar facilities	2040
Alameda	ALA110099	17-10-0026	ACE	ACE Preventative Maintenance	ACE Rail - Preventative maintenance activities for ACE service and associated equipment, functions, and facilities.	EXEMPT (40 CFR 93.126) - Operating assistance to transit agencies	2040
Alameda	ALA110115	17-01-0001	BART	Bicycle Lockers at Capitol Corridor Stations	Capitol Corridor Joint Powers Authority (CCJPA): at Capitol Corridor Stations: Establish a bicycle storage standard for design(s), function, and procurement for secure bicycle storage	EXEMPT (40 CFR 93.126) - Bicycle and pedestrian facilities	n 2040
Alameda	ALA110120	17-10-0011	Livermore	Livermore TOD Study at I- 580/SR84	In Livermore: Near I-580/SR84 I/C: Create a community-based transit-oriented development plan for local land uses and access improvements to complement a planned Phase 1 extension of the BART	EXEMPT (40 CFR 93.126) - Planning and technical studies	2040
Alameda	ALA130002	17-10-0026	AC Transit	AC Transit: Procure (27) 60' Artic Hybrid Buses	AC Transit: Purchase 27 60-foot diesel-electric hybrid articulated buses with dual-side doors for BRT service to replace older 60-foot articulated buses	EXEMPT (40 CFR 93.126) - Purchase of new buses and rail cars to replace existing vehicles or for minor expansions of the fleet	2040
Alameda	ALA130003	17-01-0001	Oakland	Lake Merritt to Bay Trail Bike/Ped Bridge	Oakland: Over Embarcadero and UPRR tracks under I880 between the Estuary and Lake Merritt along the Channel: Construct ADA accessible bicycle pedestrian bridge to link Bay Trail to Lake Merritt.	EXEMPT (40 CFR 93.126) - Bicycle and pedestrian facilities	2040
Alameda	ALA130007	17-01-0062	BART	BART to Livermore Extension - Develop EIR/EIS	BART - Develop Draft Environmental Impact Report/Environmental Impact Statement (DEIR/EIS) for the BART to Livermore Extension Project (Proposed Project).	EXEMPT (40 CFR 93.126) - Planning and technical studies	2040
Alameda	ALA130008	17-10-0022	San Leandro	San Leandro Boulevard Preservation	San Leandro: San Leandro Blvd from Williams St to Hudson Ln: Pavement Preservation	EXEMPT (40 CFR 93.126) - Pavement resurfacing and/or rehabilitation	2040
Alameda	ALA130009	17-01-0004	Pleasanton	Pleasanton Complete Streets	Pleasanton: Valley Avenue from Bernal Ave to Hopyard Road and Hopyard Road from Black Avenue to Del Val Parkway: rehabilitate and resurface pavement and installing pedestrian improvements including	EXEMPT (40 CFR 93.126) - Pavement resurfacing and/or rehabilitation	2040
Alameda	ALA130011	17-10-0026	Livermore	Livermore Relocation and Restoration of R/R Depot	In Livermore: Relocation and rehabilitation of the Historic Depot building to a site adjacent to the UPRR tracks and the Downtown parking structure/LAVTA's Transit Center. No loss of existing transit hub	EXEMPT (40 CFR 93.126) - Reconstruction or renovation of transit buildings and structures (e.g., rail or bus buildings, storage and maintenance facilities, stations, terminals, and ancillary structures)	2040
Alameda	ALA130012	17-10-0022	Dublin	Dublin Boulevard Preservation	In Dublin: Dublin Boulevard between San Ramon Road and Village Parkway, Dublin Boulevard between San Ramon Road and Village Parkway: Pavement preservation	EXEMPT (40 CFR 93.126) - Pavement resurfacing	2040
Alameda	ALA130013	17-10-0022	Hayward	Hayward - Industrial Boulevard Preservation	Hayward: Industrial Boulevard from Clawiter Road to 659 ft south of Depot Road: Pavement rehabilitation	EXEMPT (40 CFR 93.126) - Pavement resurfacing and/or rehabilitation	2040
Alameda	ALA130016	17-01-0004	Oakland	Oakland Complete Streets	In Oakland: Various federal aid eligible streets: Resurfacing and preventive maintenance including installation of ADA-compliant curb ramps, and installation (or reinstallation) of bikeway facilities	EXEMPT (40 CFR 93.126) - Pavement resurfacing and/or rehabilitation	2040
Alameda	ALA130018	17-10-0022	Alameda County	Alameda Co-Various Streets and Roads Preservation	Unincorporated Alameda County: Various roadways including Grove Way,Lake Chabot Rd,A St,Vasco Rd, and Liberty St: Rehabilitate pavement	EXEMPT (40 CFR 93.126) - Pavement resurfacing and/or rehabilitation	2040
Alameda	ALA130019	17-01-0004	Piedmont	Piedmont Complete Streets (CS)		EXEMPT (40 CFR 93.126) - Pavement resurfacing and/or rehabilitation	2040
Alameda	ALA130021	17-10-0022	Emeryville	Emeryville - Hollis Street Preservation	Emeryville: Hollis Street north of Powell Street, Hollis Street (63rd Street to Ocean Avenue), Hollis Street (65th Street to 66th Street), Hollis Street (66th Street to north of 67th Street [City Limits]): Rehabilitate	EXEMPT (40 CFR 93.126) - Pavement resurfacing and/or rehabilitation	2040

County	TIP ID	RTP ID	Sponsor	Project Title	Project Descripion	Air Quality Descripion	Conformity Analysis Year
Alameda	ALA130022	17-01-0004		Alameda City Complete Streets	City of Alameda: Various Locations: Rehabilitate pavement and make minor improvements to stormwater, bike/ped, and transit facilities	EXEMPT (40 CFR 93.126) - Pavement resurfacing and/or rehabilitation	2040
Alameda	ALA130030	17-01-0001	MTC	Improved Bike/Ped Access to East Span of SFOBB	In Oakland: In the vicinity of the East Span of the San Francisco-Oakland Bay Bridge: Construct improved bicycle and pedestrian access. Project is phased.	EXEMPT (40 CFR 93.126) - Bicycle and pedestrian facilities	2040
Alameda	ALA130035	17-01-0001	Berkeley	Bay Trail Shoreline Access Staging Area Project	City of Berkeley: Berkeley Marina, construct segment 3 of Bay Trail Extension, construct new public restroom, and renovate existing public parking area and windsurf staging area.	EXEMPT (40 CFR 93.126) - Bicycle and pedestrian facilities	2040
Alameda	ALA150002	17-01-0003	Alameda County	Niles Canyon Rd (SR 84)/Pleas- Sunol Rd Inter. Imps	In Sunol Area: At Niles Canyon Rd(SR 84), Pleasanton Sunol Rd and Paloma Rd intersection: intersection improvements at the four corners includeing installation of a traffic signal, shoulder improvements	EXEMPT (40 CFR 93.127) - Intersection signalization projects at individual intersections	2040
Alameda	ALA150005			LeConte Elementary Safe Routes to School Imps	Berkeley: Shattuck Ave between Ward St and Russell St: Pedestrian crossing improvements near LeConte School.	EXEMPT (40 CFR 93.126) - Bicycle and pedestrian facilities	
Alameda			Alameda County	Be Oakland, Be Active	Oakland: Citywide: Promote walking and cycling in 41 of Oakland Unified School District's most disdavantaged schools.	EXEMPT (40 CFR 93.126) - Grants for training and research programs	2040
Alameda	ALA150007	17-01-0001		Cross Alameda Trail (includes SRTS component)	City of Alameda: between Webster St and Sherman St: construct a new trail with an on-street portion.	EXEMPT (40 CFR 93.126) - Bicycle and pedestrian facilities	
Alameda	ALA150009	17-01-0003	Livermore	Livermore Marylin Avenue Safe Routes to School	Livermore: Marylin Avenue Elementary School: Safe Routes to School infrastructure improvements surrounding Marylin Avenue Elementary School.	EXEMPT (40 CFR 93.126) - Bicycle and pedestrian facilities	2040
Alameda	ALA150010	17-01-0001	Oakland	International Boulevard Improvement Project	Oakland: International Boulevard and East 12th Street corridor from 1st Avenue to Durant Avenue: Install pedestrian scale lighting along the corridor, repair sidewalk damage, and install curb ramps.	EXEMPT (40 CFR 93.126) - Lighting improvements	2040
Alameda	ALA150011	17-01-0004	Albany	Complete Streets for San Pablo Ave/Buchanan St.	Albany: San Pablo Ave and Buchanan St: Implement Complete Streets elements including curb extensions, high visibility crosswalks, medians, pedestrian signals and gateway improvements	EXEMPT (40 CFR 93.126) - Bicycle and pedestrian facilities	2040
Alameda	ALA150012	17-01-0007	Oakland	Laurel Access to Mills, Maxwell Park and Seminary	Oakland: MacArthur Boulevard from High St to Simmons St: Implement bicycle and pedestrian improvements	EXEMPT (40 CFR 93.127) - Intersection channelization projects	2040
Alameda	ALA150014	17-10-0026	LAVTA	LAVTA: Bus Purchase-Low Floor	LAVTA: 40' Hybrids: Replace 4 2002-Low Floor Diesel Vehicles with 4 40' Hybrids.	EXEMPT (40 CFR 93.126) - Purchase of new buses and rail cars to replace existing vehicles or for minor expansions of the fleet	2040
Alameda	ALA150015	17-10-0026	LAVTA	LAVTA: Bus Purchase-Over the Road	LAVTA: 40' Hybrids: Replace 4 2002- over the road Diesel vehicles with 4 40' Hybrids.	EXEMPT (40 CFR 93.126) - Purchase of new buses and rail cars to replace existing vehicles or for minor expansions of the fleet	2040
Alameda	ALA150016	17-10-0026	LAVTA	LAVTA: Bus Purchase-7 Hybrids	LAVTA: 35' Hybrids: Replace 7 2003- Diesel vehicles with 1 40' Hybrid and 6 35' Hybrids	EXEMPT (40 CFR 93.126) - Purchase of new buses and rail cars to replace existing vehicles or for minor expansions of the fleet	2040
Alameda	ALA150017	17-10-0026	LAVTA	LAVTA: 5 40' Hybrbrids	LAVTA: 40' Hybrids: Replace 5 2000 40'Diesel Vehicles with 5 40' Hybrids	EXEMPT (40 CFR 93.126) - Purchase of new buses and rail cars to replace existing vehicles or for minor expansions of the fleet	2040
Alameda	ALA150019	17-01-0007	LAVTA	Dublin Blvd Transit Performance Initiative	LAVTA: Dublin Blvd: Project includes implementing Adaptive Signal Control at 27 intersections, Transit Signal Priority, signal coordination, key bus stop improvements, updated customer interface portal,	•	2040
Alameda	ALA150020	17-01-0007	AC Transit	AC Transit: South County Corridors	AC Transit: South Alameda County Major Corridors: Travel time improvements including Adaptive Traffic Control Systems, corridorwide Transit Signal Priority, signal coordination and relocation of key bus	EXEMPT (40 CFR 93.128) - Traffic signal synchronization projects	2040
Alameda	ALA150021	17-10-0024	Caltrans	SFOBB Maintenance Complex Ph 3 Training Facility	Near Oakland, at the San Francisco Oakland Bay Bridge Toll Plaza Building. Reconstruct maintenance complex training facilities.	EXEMPT (40 CFR 93.126) - Reconstruction or renovation of transit buildings and structures (e.g., rail or bus buildings, storage and maintenance facilities, stations, terminals, and ancillary structures)	2040

County	TIP ID	RTP ID	Sponsor	Project Title	Project Descripion	Air Quality Descripion	Conformity Analysis Year
Alameda	ALA150023	17-01-0002	Oakland	Oakland Car Share and Outreach Program	Oakland: Citywide: Oakland's car sharing program will extend dedicated car sharing spaces into public right of way and conduct outreach to disadvantaged communities and low-income groups	EXEMPT (40 CFR 93.126) - Continuation of ride- sharing and van-pooling promotion activities at current levels	2040
Alameda	ALA150024	17-01-0003	Oakland	Oakland: High/Ygnacio/Courtland Bike/Ped Imprvmnts	In Oakland: Intersection of High Street, Courtland Avenue and Ygnacio Avenue: Implement improvements for pedestrian and bicyclist safety	EXEMPT (40 CFR 93.126) - Bicycle and pedestrian facilities	2040
Alameda	ALA150025	17-01-0003	Oakland	Oakland Safe Routes to Schools Various Locations	In Oakland: At six school locations: Implement crossing and access improvements for pedestrians and bicyclist	EXEMPT (40 CFR 93.126) - Bicycle and pedestrian facilities	2040
Alameda	ALA150026	17-01-0003	Alameda County	Safe Routes to School, Unincorporated Alameda Co.	In Unincorporated Alameda County: Various schools: Bicycle and pedestrian education for children walking and biking to school.	EXEMPT (40 CFR 93.126) - Grants for training and research programs	2040
Alameda			Alameda County	Ashland Avenue Bicycle/Ped Improvements	Ashland, Unincorporated Alameda County: Ashland Avenue between E.Lewelling Blvd and East 14th St: Widen sidewalk, Install Class II Bicycle lanes and ped lighting		
Alameda	ALA150029	17-01-0002	UCBerkeley	UC Berkeley Parking Price Auction Study	Berkeley: UC Berkeley: Conduct study to determine the real value of parking of current parking permit holders who pay a discounted rate relative to commercially available parking	EXEMPT (40 CFR 93.126) - Planning and technical studies	2040
Alameda	ALA150030	17-01-0008	BART	Ladders of Opportunity - Careers in Transit	BART: Implement new Transit Career Ladders Training Program to improve training access for traditionally underrepresented individuals by developing streamlined pathways into transportation	EXEMPT (40 CFR 93.126) - Grants for training and research programs	2040
Alameda	ALA150031	17-10-0026	LAVTA	LAVTA: Replacement (11) 40' Hybrid Buses	LAVTA: Purchase 11 40' hybrid buses to replace diesel buses that have exceeded their useful life	EXEMPT (40 CFR 93.126) - Purchase of new buses and rail cars to replace existing vehicles or for minor expansions of the fleet	2040
Alameda	ALA150032	17-10-0026	LAVTA	LAVTA: Replacement (9) 30' Hybrid Buses	LAVTA: Purchase nine (9) 30' hybrid buses to replace diesel buses that have exceeded their useful life	EXEMPT (40 CFR 93.126) - Purchase of new buses and rail cars to replace existing vehicles or for minor expansions of the fleet	2040
Alameda	ALA150033	17-10-0026	LAVTA	LAVTA: Service Vehicles (2) Trucks	LAVTA: Purchase two service trucks for use in maintenance yard and along the Wheels bus lines.	EXEMPT (40 CFR 93.126) - Purchase of support vehicles	2040
Alameda	ALA150035	17-10-0028	LAVTA	LAVTA: Farebox Replacement	LAVTA: New Buses: Install farebox devices compliant with Clipper technology	EXEMPT (40 CFR 93.126) - Purchase of operating equipment for vehicles (e.g., radios, fareboxes, lifts, etc.)	
Alameda	ALA150036	17-10-0026	LAVTA	LAVTA: Service Vehicles (3) Road Supervisor	LAVTA: Purchase 3 vehicles for road supervisors' use when providing roadside assistance to the fixed-route fleet. These vehicle will be outfitted with tools and equipment necessary to perform	EXEMPT (40 CFR 93.126) - Purchase of support vehicles	2040
Alameda	ALA150037	17-10-0026	LAVTA	LAVTA: Service Vehicles (4) shift trade	LAVTA: Purchase 4 vehicles for road supervisors' use when providing roadside assistance to the fixed-route fleet. These vehicles will be outfitted with tools and equipment necessary to perform	EXEMPT (40 CFR 93.126) - Purchase of support vehicles	2040
Alameda	ALA150038	17-10-0026	AC Transit	AC Transit: Purchase (10) Double-Deck Diesel Buses	AC Transit: Purchase (10) Double-Deck Diesel Buses to replace buses in existing fleet	EXEMPT (40 CFR 93.126) - Purchase of new buses and rail cars to replace existing vehicles or for minor expansions of the fleet	2040
Alameda	ALA150039	17-10-0026	AC Transit	AC Transit: Purchase (10) 40' Buses-Fuel Cell ZEB	AC Transit: Replace 10 40ft urban diesel buses with Zero-emission fuel cell buses		2040
Alameda	ALA150040	17-10-0026	AC Transit	AC Transit: Replace (10) 40ft Urban Buses-Diesels	AC Transit: Replace 10 (of 102 in sub-fleet) 40ft urban diesel buses with diesels		2040
Alameda	ALA150041	17-10-0026	AC Transit	AC Transit: Replace (29) 60' Artic Buses - Diesels	AC Transit: Replace 29 60ft artic urban diesel buses with diesels	EXEMPT (40 CFR 93.126) - Purchase of new buses and rail cars to replace existing vehicles or for minor expansions of the fleet	2040
Alameda	ALA150044	17-01-0004	Oakland	19th St BART to Lake Merritt Urban Greenway	In Oakland: Between Broadway and Harrison Street: Improvements include sidewalk widening and bulbouts, ped crossing improvements, bikelanes, new traffic signals and signal mods, street/ped lighting,		2040

County	TIP ID	RTP ID	Sponsor	Project Title	Project Descripion	Air Quality Descripion	Conformity Analysis Year
Alameda	ALA150045	17-10-0026	•	AC Transit: PM - Exchange for 40ft Fuel Cell ZEB	AC Transit: Preventive maintenance program, including maintenance of buses and facilities. Project is in exchange for local funds to replace 10 (of 102 in sub-fleet) 40ft urban diesel buses with Zero-	EXEMPT (40 CFR 93.126) - Rehabilitation of transit vehicles	2040
Alameda	ALA150046	17-10-0026	Union C Transit	Union City Transit Rehab Two (2) Transit Buses	Union City Transit: Rehabilitate two (2) compressed natural gas (CNG) buses from 2008 that are now at their mid-life service expectancy. The vehicles have the potential to serve the transit agency longer	EXEMPT (40 CFR 93.126) - Rehabilitation of transit vehicles	2040
Alameda	ALA150048	17-01-0001	Berkeley	9th St Bicycle Blvd Extension Pathway Ph II	In Berkeley: Between the 9th Street Bicycle Boulevard (south of Heinz Avenue) and Murray Street: Install a shared-use path	EXEMPT (40 CFR 93.126) - Bicycle and pedestrian facilities	2040
Alameda	ALA150049	17-01-0002	Berkeley	goBerkeley Residential Shared Parking Pilot	In Berkeley: In residential areas adjacent to Southside/Telegraph and Elmwood goBerkeley program areas: Implement parking pricing pilot; In pilot areas: Implement TDM strategies and outreach focused on	EXEMPT (40 CFR 93.126) - Grants for training and research programs	2040
Alameda	ALA150050	17-01-0002	Oakland	Oakland Parking and Mobility Management Project	Oakland: Montclair and select areas of Downtown: Implement demand-responsive parking management and transportation demand management initiatives	EXEMPT (40 CFR 93.126) - Grants for training and research programs	2040
Alameda	ALA150051	17-01-0008	LAVTA	Wheels Individualized Marketing Program		EXEMPT (40 CFR 93.126) - Operating assistance to transit agencies	2040
Alameda	ALA150052	17-10-0033	AC Transit	AC Transit: SFOBB Forward	AC Transit: Rehab 14 buses and purchase 5 new double-decker buses to expand transbay service. Includes 1 year of operating funding.	EXEMPT (40 CFR 93.126) - Purchase of new buses and rail cars to replace existing vehicles or for minor expansions of the fleet	2040
Alameda	ALA170002	17-01-0037	ACTC	I-80/Ashby Avenue Interchange Improvements	Alameda County: I-80/Ashby IC: Reconstruct the interchange including constructing new bridge, two roundabouts and bike/ped improvements	EXEMPT (40 CFR 93.127) - Interchange reconfiguration projects	2030
Alameda	ALA170003	17-10-0028	Union C Transit	Union City Transit: Single Point Login Terminals	Union City Transit: Systemwide Revenue Transit Vehicles: Implement Single Point Login Terminals, Including Equipment and Programming for Clipper Card.	EXEMPT (40 CFR 93.126) - Purchase of operating equipment for vehicles (e.g., radios, fareboxes, lifts etc.)	2040
Alameda	ALA170007	17-10-0023	MTC	Regional Planning Activities and PPM - Alameda	Alameda: Regional Planning Activities and Planning, Programming and Monitoring (PPM)	EXEMPT (40 CFR 93.126) - Planning and technical studies	
Alameda	ALA170012	17-01-0003	MTC	Bay Bridge Forward-Commuter Parking Access Imps.	Albany and Oakland: Adjacent to Park and Ride lots at I-80/Buchanan Ave, I-880/High St, I-880/Fruitvale; Bicycle/pedestrian/bus stop improvements to facilitate safer access to and from lots; toll credits	EXEMPT (40 CFR 93.126) - Bicycle and pedestrian facilities	2040
Alameda	ALA170013	17-01-0007	Union C Transit	Union City Transit Travel Time Improvements	Union City: South Alameda County Major Corridors: Travel time improvements including Adaptive Traffic Control Systems, corridorwide Transit Signal Priority, signal coordination and relocation of key bus	EXEMPT (40 CFR 93.128) - Traffic signal synchronization projects	2040
Alameda	ALA170014	17-10-0026	Union C Transit	Union City Paratransit Van Procurement	Union City Transit: Replace six (6) Union City Paratransit vans	EXEMPT (40 CFR 93.126) - Purchase of new buses and rail cars to replace existing vehicles or for minor expansions of the fleet	2040
Alameda	ALA170015	17-10-0026	Union C Transit	Union City Transit: Replace Paratransit Sedan	Union City Transit: Replace one (1) Union City Paratransit sedan with one (1) van	EXEMPT (40 CFR 93.126) - Purchase of new buses and rail cars to replace existing vehicles or for minor expansions of the fleet	2040
Alameda	ALA170027	17-10-0026	AC Transit	AC Transit: Purchase 10 Double- Decker Buses	AC Transit: Purchase 10 Double-Decker Buses for transbay service	EXEMPT (40 CFR 93.126) - Purchase of new buses and rail cars to replace existing vehicles or for minor expansions of the fleet	2040
Alameda	ALA170028	17-10-0026	AC Transit	AC Transit: Purchase 18 40ft Hybrid-Electric Buses	AC Transit: Purchase 18 40-ft Hybrid-Electric Buses to keep AC Transit's fleet in a state of good repair	EXEMPT (40 CFR 93.126) - Purchase of new buses and rail cars to replace existing vehicles or for minor expansions of the fleet	2040
Alameda	ALA170029	17-10-0026	AC Transit	AC Transit: Preventive Maintenance (Swap)	AC Transit: Preventive Maintenance (federal funding is provided for this project in exchange for AC Transit's commitment to Replace 9 40' Urban Buses - Battery using local funds)	EXEMPT (40 CFR 93.126) - Rehabilitation of transit vehicles	2040
Alameda	ALA170030	17-10-0026	AC Transit	AC Transit: Preventive Maintenance (Deferred Comp)	AC Transit: Preventive Maintenance (funding is incentive for delaying bus purchases)	EXEMPT (40 CFR 93.126) - Rehabilitation of transit vehicles	2040

County	TIP ID	RTP ID Sponsor	Project Title	Project Descripion	Air Quality Descripion	Conformity Analysis Year
Alameda	ALA170032		AC Transit: Purchase 19 60-ft Artic Urban Buses	AC Transit: Purchase 19 60-ft Articulated Urban Buses	EXEMPT (40 CFR 93.126) - Purchase of new buses and rail cars to replace existing vehicles or for minor expansions of the fleet	2040
Alameda	ALA170039	17-01-0002 Union C Transit	Union City: ADA Paratransit Operating Subsidy	Union City Transit: ADA Paratransit Operating Assistance	EXEMPT (40 CFR 93.126) - Operating assistance to transit agencies	2040
Alameda	ALA170040	17-10-0013 MTC	I-880 Integrated Corridor Management	Alameda County: I-880 corridor from I-880/I-980 IC to I-880/Davis St. IC: Install intelligent transportation system (ITS) infrastructure to facilitate the active management of traffic that naturally diverts	EXEMPT (40 CFR 93.126) - Traffic control devices and operating assistance other than signalization	2040
Alameda	ALA170041	17-10-0026 AC Transit	AC Transit: 5 Battery Electric Bus purchase	AC Transit: Purchase 5 New Flyer battery electric buses with 5 depot charging stations and installation. Includes consulting PM support from CTE.	EXEMPT (40 CFR 93.126) - Purchase of new buses and rail cars to replace existing vehicles or for minor expansions of the fleet	2040
Alameda	ALA990052	17-10-0026 AC Transit	AC Transit: Paratransit Van Replacement	AC Transit: Amortized cost of replacing vans used for AC Transit paratransit service. Vans are operated and replaced by paratransit contractor. FTA funds programmed annually in lieu of programming for		2040
Alameda	ALA990076	17-01-0002 AC Transit	AC Transit: ADA Paratransit Assistance	AC Transit: ADA Paratransit Operating Subsidy.	EXEMPT (40 CFR 93.126) - Operating assistance to transit agencies	2040
Alameda	ALA990077	17-01-0002 LAVTA	LAVTA: ADA Paratransit Operating Subsidy	LAVTA: ADA Paratransit Operating Subsidy	EXEMPT (40 CFR 93.126) - Operating assistance to transit agencies	2040
Contra Costa	CC-030001	17-02-0005 AC Transit	AC Transit: Richmond Prkwy Transit Center	Richmond: Adjacent to I-80 at the Richmond Parkway Transit Center; rehabilitation park and ride facility, traffic light installation and restriping on Blume Dr	EXEMPT (40 CFR 93.127) - Intersection signalization projects at individual intersections	2040
Contra Costa	CC-030025	17-10-0026 WCCTA	WCCTA: Preventive Maintenance Program	WestCat: Operating assistance to aid agency with preventive maintenance activities of its fleet.	EXEMPT (40 CFR 93.126) - Operating assistance to transit agencies	2040
Contra Costa	CC-030035	17-02-0001 ECCTA	Tri-Delta: ADA Operating Assistance	Tridelta: Operating assistance to fund ADA Set Aside requirement	EXEMPT (40 CFR 93.126) - Operating assistance to transit agencies	2040
Contra Costa	CC-050075	17-10-0022 Danville	Crow Canyon/Camino Tassajara Intersection Imps	Danville: Camino Tassajara, fr Sycamore Valley Rd to Eastern Town limits & Crow Canyon, fr Camino Tassajara to Southern town limits: pavement rehab incl. signal, drainage, spot Sidewalk, curb/gutter &	EXEMPT (40 CFR 93.126) - Pavement resurfacing and/or rehabilitation	2040
Contra Costa	CC-070013	17-02-0035 Brentwood	Lone Tree Way Undercrossing	Brentwood: On Lone Tree Way at the UPRR track; Construct 6-lane grade separation undercrossing.	EXEMPT (40 CFR 93.126) - Railroad/highway crossing	2030
Contra Costa	CC-070033	17-02-0003 EB Reg Park Dis	Conta Costa Parks Bike/Ped Trail Improvements	Contra Costa County: Various County Parks; Various bicycle and pedestrian trail improvements. Construction will be done in different phases.	EXEMPT (40 CFR 93.126) - Bicycle and pedestrian	2040
Contra Costa	CC-070065	17-02-0005 Oakley	Main Street (Previously SR4) Realignment in Oakley	Oakley: On Main St (previously State Route 4) from west of Vintage Parkway to east of 2nd St; Realign roadway, sidewalks, curb, gutters, etc. including traffic calming and signals. No additional automobile	EXEMPT (40 CFR 93.127) - Intersection signalization projects at individual intersections	2040
Contra Costa	CC-070067	17-02-0003 CCTA	Mokelumne Trail Bike/Ped Overcrossing	Brentwood: Construct a pedestrian and bicycle overcrossing near the Mokelumne Trail at State Route 4 in Brentwood.	EXEMPT (40 CFR 93.126) - Bicycle and pedestrian facilities	2040
Contra Costa	CC-070092	17-10-0026 ECCTA	ECCTA: Transit Bus Replacements	Tri-Delta Transit Replacement Revenue Vehicles and associated farebox equipment	EXEMPT (40 CFR 93.126) - Purchase of new buses and rail cars to replace existing vehicles or for minor expansions of the fleet	2040
Contra Costa	CC-090001	17-02-0008 Danville	Diablo Road Imps Green Valley to Avenida Neuva	On Diablo Road: add EB left turn pocket at Clydesdale Dr; drainage improvements; replacement of 1300 LF retaining wall between Green Valley Rd and Clydesdale Dr; overlay; replace guardrail.		2040
Contra Costa	CC-110007	17-02-0003 Richmond	Richmond Transit Village: Nevin Imps BART-19th	On Nevin Ave bet 19th St and the BART Station, ped and bicycle street enhancements incl reconstruction of east entrance to the BART station, wide sidewalk, curb ramps, enhanced crosswalks, lighting,	EXEMPT (40 CFR 93.126) - Bicycle and pedestrian facilities	2040
Contra Costa	CC-110066	17-02-0017 CCTA	SR 239 - New State Highway Study	SR 239 between SR4 in Brentwood and I-205 in Tracy: Conduct environmental and design studies to create a new alignment for SR239 and develop corridor improvements from Brentwood to Tracy.	EXEMPT (40 CFR 93.126) - Planning activities conducted pursuant to titles 23 and 49 U.S.C	2040

County	TIP ID	RTP ID	Sponsor	Project Title	Project Descripion	Air Quality Descripion	Conformity Analysis Year
Contra Costa	CC-110082	17-02-0043		Walnut Creek BART TOD Access Improvements	Walnut Creek: In the vicinity of the Walnut Creek BART Station: construct public access improvements that are part of the proposed transit-oriented development	EXEMPT (40 CFR 93.126) - Bicycle and pedestrian facilities	2040
Contra Costa	CC-110083			Replace Diesel Trolleys with Electric TrolleyBuses	CCCTA: Replace four diesel trolleys with electric trolleys and install the associated infrastructure	EXEMPT (40 CFR 93.126) - Purchase of new buses and rail cars to replace existing vehicles or for minor expansions of the fleet	2040
Contra Costa	CC-110084	17-02-0003	CC County	Canal Road Bicycle and Pedestrian Facilites	CC County: Canal Rd from Bailey Rd to Loftus Rd: Construct east and west bound bike lanes and close sidewalk gaps (2,350 ft in total length) on the north side of Canal Rd, other improvements include	EXEMPT (40 CFR 93.126) - Bicycle and pedestrian facilities	2040
Contra Costa	CC-110099	17-10-0026	CCCTA	CCCTA - Replace 15 40' Buses	CCCTA: replace 15 40' Heavy Duty Diesel Transit Buses.	EXEMPT (40 CFR 93.126) - Purchase of new buses and rail cars to replace existing vehicles or for minor expansions of the fleet	2040
Contra Costa	CC-110100	17-10-0026	CCCTA	CCCTA - Replace 18 40' Buses	CCCTA: Replace 18 40' Heavy Duty Diesel Over the Road Buses that have reached the end of their useful life.	EXEMPT (40 CFR 93.126) - Purchase of new buses and rail cars to replace existing vehicles or for minor expansions of the fleet	2040
Contra Costa	CC-130001	17-02-0020	CC County	Bailey Road-State Route 4 Interchange	In Bay Point: At the Bailey Road-State Route 4 interchange; modify ramps and Bailey Road to improve bicycle and pedestrian circulation. Project is phased.	EXEMPT (40 CFR 93.127) - Interchange reconfiguration projects	2030
Contra Costa	CC-130003	17-02-0003	CC County	Bailey Road Bike and Pedestrian Improvements	Bay Point: Bailey Rd from Willow Pass Rd to SR 4: Improve bicycle and pedestrian accessibility. Improvements will expand sidewalks and construct uniform bike lanes to create a corridor conducive to all	EXEMPT (40 CFR 93.126) - Bicycle and pedestrian facilities	2040
Contra Costa	CC-130004	17-10-0022	CC County	Contra Costa County Various Streets & Road Preserv	CC County: Pleasant Hill Road (northbound Rancho View Dr to Reliez Valley Rd), Vasco Road (Walnut Blvd to Frisk Creek Bridge), and Byron Highway(Brentwood Blvd to Marsh Creek Rd): pavement	EXEMPT (40 CFR 93.126) - Pavement resurfacing and/or rehabilitation	2040
Contra Costa	CC-130011	17-02-0005	Concord	Detroit Avenue Bicycle and Pedestrian Improvements	Concord: Detroit Ave between Clayton Rd and Monument Blvd: Complete Streets improvements including bike lanes and bike routes; pavement rehabilitation; street lighting improvements; sidewalk gap	EXEMPT (40 CFR 93.127) - Intersection signalization projects at individual intersections	2040
Contra Costa	CC-130012	17-10-0022	Concord	Concord Various Street Preservation	Concord: Concord Blvd (Port Chicago Hwy to 6th Street) and Arnold Industrial Way (Port Chicago Hwy to approximately 1100 ft westerly) Grind and replace the top 2.5" of asphalt concrete and upgrade	EXEMPT (40 CFR 93.126) - Pavement resurfacing and/or rehabilitation	2040
Contra Costa	CC-130013	17-02-0008	Concord	Concord New and Upgraded Signals at Various Loc	Concord: Various Locations: Upgrade existing traffic signals, install new traffic signals, and related improvements including ADA upgrades. Includes installing an actuated Bike/Ped Traffic Signal at Oak	EXEMPT (40 CFR 93.127) - Intersection signalization projects at individual intersections	2040
Contra Costa	CC-130015	17-10-0022	Pinole	Pinole - San Pablo Avenue Preservation	Pinole: San Pablo Avenue from Pinole Shores Drive to Sunnyview	EXEMPT (40 CFR 93.126) - Pavement resurfacing and/or rehabilitation	2040
Contra Costa	CC-130020	17-10-0022	Moraga	Moraga Various Streets and Roads Preservation	Moraga: Moraga Road from St Marys Road to Draeger Drive:	EXEMPT (40 CFR 93.126) - Pavement resurfacing and/or rehabilitation	2040
Contra Costa	CC-130023	17-10-0022	Danville	Danville Various Streets and Roads Preservation	Danville: Sycamore Valley Road from Camino Ramon to San Ramon Valley Boulevard including the bus loop within the adjoining Park-and-Ride Lot, and El Cerro Boulevard from El Pintado Road to La Gonda	EXEMPT (40 CFR 93.126) - Pavement resurfacing and/or rehabilitation	2040
Contra Costa	CC-130024	17-02-0003	El Cerrito	Ohlone Greenway Station Area Bike/Ped Improvements	El Cerrito: On Ohlone Greenway at El Cerrito del Norte & Plaza BART Stations & at intersections of Hill, Cutting, Central & Fairmount, widen path & improve ped & bike facilities; at three nodes along length	EXEMPT (40 CFR 93.126) - Bicycle and pedestrian facilities	2040
Contra Costa	CC-130025	17-10-0022	Martinez	Martinez Various Streets and Roads Preservation	Martinez: Various Streets and Roads: Rehab and perform preventative pavement maintenance to roadways and modify curb ramps to meet current ADA standards	EXEMPT (40 CFR 93.126) - Pavement resurfacing and/or rehabilitation	2040

County	TIP ID	RTP ID	Sponsor	Project Title	Project Descripion	Air Quality Descripion	Conformity Analysis Year
Contra Costa	CC-130026	17-10-0022	<u> </u>	Richmond Local Streets and Roads Preservation	Richmond: Various Streets and Roads: Rehabilitate pavement and install curb ramps	EXEMPT (40 CFR 93.126) - Pavement resurfacing and/or rehabilitation	2040
Contra Costa	CC-130027	17-02-0005	CC County	Port Chicago Hwy/Willow Pass Rd Bike Ped Upgrades	Bay Point: Near the intersection of Port Chicago Hwy and Willow Pass Rd: Install bike lane, sidewalk, curb and gutter, bike/ped access improvements, and intersection channelization	EXEMPT (40 CFR 93.127) - Intersection channelization projects	2040
Contra Costa	CC-130029	17-02-0003	Pleasant Hill	Boyd Road/Elinora Drive SRTS Sidewalk Installation	Pleasant Hill: Along north side of Boyd Road (between Horten Ct and Liahona Ct) and east side of Elinora Dr (between Gladys Dr to Gregory Ln): Install concrete sidewalk, new curb/gutter, driveway conform,	EXEMPT (40 CFR 93.126) - Bicycle and pedestrian facilities	2040
Contra Costa	CC-130030	17-10-0022	Clayton	Clayton Various Streets Preservation	Clayton: Keller Ridge Dr from Eagle Peak Ave to Elk Dr.: Rehabilitate roadway	EXEMPT (40 CFR 93.126) - Pavement resurfacing and/or rehabilitation	2040
Contra Costa	CC-130031	17-10-0022	Oakley	Oakley Various Streets and Roads Preservation	Oakley: Various streets and roadways: Rehabilitate roadway including striping	EXEMPT (40 CFR 93.126) - Pavement resurfacing and/or rehabilitation	2040
Contra Costa	CC-130032	17-02-0003	San Pablo	San Pablo Avenue Bicycle and Ped Improvements	San Pablo and Richmond: On San Pablo Avenue between Rumrill Blvd and Hilltop Drive: Construct sidewalks and bicycle lanes, modify existing signals to accommodate new striping (no additional	EXEMPT (40 CFR 93.126) - Bicycle and pedestrian facilities	2040
Contra Costa	CC-130033	17-10-0022	Walnut Creek	Walnut Creek - North Main Street Preservation	t Walnut Creek: North Main Street from San Luis Road to Geary Road: Rehabilitate roadway and upgrade traffic signal equipment to detect bicycles	EXEMPT (40 CFR 93.126) - Pavement resurfacing and/or rehabilitation	2040
Contra Costa	CC-130037	17-02-0003	Moraga	Moraga Rd SRTS Bicycle and Ped Improvements	In Moraga: On Moraga Road between Campolindo High School and St. Mary's Road: Install pedestrian and bicycle facilities, including trails, sidewalks, crossings and bicycle facilities.	EXEMPT (40 CFR 93.126) - Bicycle and pedestrian facilities	2040
Contra Costa	CC-130038	17-02-0003	Danville	Vista Grande Street Pedestrian Improvements/SR2S	Danville: Vista Grande Street between Camino Tassajara and Diablo Road/Vista Grande Elmentary School: Construct separated asphalt concrete pathway and safety enhancements to provide direct ped/bike	EXEMPT (40 CFR 93.126) - Bicycle and pedestrian facilities	2040
Contra Costa	CC-130040	17-10-0022	Hercules	Hercules-Refugio Valley Road Pavement Preservation	In Hercules: Refugio Valley Road from Sycamore Avenue to Redwood Road: Resurface roadway	EXEMPT (40 CFR 93.126) - Pavement resurfacing and/or rehabilitation	2040
Contra Costa	CC-130045	17-02-0003	CCCTA	CCCTA: Access Improvements Implementation	CCCTA: Various bus stops system-wide: Implement bicycle and pedestrian access improvements identified in County Connection's Access Improvement Study.	EXEMPT (40 CFR 93.126) - Bicycle and pedestrian facilities	2040
Contra Costa	CC-130049	17-02-0003	EB Reg Park Dis	Breuner Marsh Restoration and Public Access	City of Richmond: Breuner Marsh at Point Pinole Regional Shoreline Park: Implement public access improvements including a staging area and associated bicyle and pedestrian access improvements	EXEMPT (40 CFR 93.126) - Bicycle and pedestrian facilities	2040
Contra Costa	CC-130050	17-02-0003	EB Reg Park Dis	SF Bay Trail, Pinole Shores to Bay Front Park	Pinole: Between Pinole Shores and Bayfront Park, approximately 0.5-mile: Construct a section of the San Francisco Bay Trail. Project is phased	EXEMPT (40 CFR 93.126) - Bicycle and pedestrian facilities	2040
Contra Costa	CC-150001	17-10-0026	WCCTA	WestCAT: Replacement of (10) Paratransit Cut-Aways	WestCat: Paratransit vans: Replace (10) 2008 29ft cutaway style Paratransit Vans with (10) similar style vans	EXEMPT (40 CFR 93.126) - Purchase of new buses and rail cars to replace existing vehicles or for minor expansions of the fleet	2040
Contra Costa	CC-150002	17-02-0009	WCCTA	WestCAT: Purchase of (10) Radio systems	WestCat: Radio systems: Purchase of (10) Radio systems for (10) Cut Away Van's	EXEMPT (40 CFR 93.126) - Purchase of operating equipment for vehicles (e.g., radios, fareboxes, lifts, etc.)	2040
Contra Costa	CC-150003	17-02-0009	WCCTA	WestCAT: Purchase of (2) Electronic Fareboxes	WestCat: Fareboxes: Purchase of (2) Fast Fare Electronic Fareboxes	EXEMPT (40 CFR 93.126) - Purchase of operating equipment for vehicles (e.g., radios, fareboxes, lifts, etc.)	2040
Contra Costa	CC-150004	17-10-0026	WCCTA	WestCAT: Replace (1) 2003 40ft Revenue Vehicle	WestCAT: Replace (1) 2003 40 foot revenue vehicle with similar (1) 40 foot revenue vehicle	EXEMPT (40 CFR 93.126) - Purchase of new buses and rail cars to replace existing vehicles or for minor expansions of the fleet	2040
Contra Costa	CC-150005	17-10-0026	WCCTA	WestCAT: Replace (1) 40ft Rev. Vehicle with 43ft	WestCat: Replace (1) 2003 40 foot Revenue Vehicle with (1) 43 foot Double Decker vehicle	EXEMPT (40 CFR 93.126) - Purchase of new buses and rail cars to replace existing vehicles or for minor expansions of the fleet	2040
Contra Costa	CC-150006	17-10-0026	CCCTA	CCCTA: Replace 18 30' Buses	CCCTA: Replace 18 30' Heavy Duty Diesel buses that have reached the end of their useful life, four (4) of the diesel buses will be replaced with four (4) electric buses.	EXEMPT (40 CFR 93.126) - Purchase of new buses and rail cars to replace existing vehicles or for minor expansions of the fleet	2040

County	TIP ID	RTP ID	Sponsor	Project Title	Project Descripion	Air Quality Descripion	Conformity Analysis Year
Contra Costa	CC-150007	17-10-0026	•	CCCTA: Replace 13 35' Buses	CCCTA: Replace 13 35' Heavy Duty Diesel Buses that have reached the end of their useful life. □	EXEMPT (40 CFR 93.126) - Purchase of new buses and rail cars to replace existing vehicles or for minor expansions of the fleet	2040
Contra Costa	CC-150008	17-10-0026	CCCTA	CCCTA: Replace 3 Paratransit Vans	CCCTA: Replace 3 paratransit vans that have reached the end of their useful life.	EXEMPT (40 CFR 93.126) - Purchase of new buses and rail cars to replace existing vehicles or for minor expansions of the fleet	2040
Contra Costa	CC-150010	17-02-0003	CC County	CC County - Rio Vista Elementary Ped Connection	Contra Costa County: On Pacifica Avenue between Mariners Cove Drive and Wharf Drive: Install sidewalks, bike lanes, flashing beacons, speed feedback sign, retaining wall and drainage improvements and	EXEMPT (40 CFR 93.126) - Bicycle and pedestrian facilities	2040
Contra Costa	CC-150011	17-02-0003	Pleasant Hill	Contra Costa Blvd. Improvement (Beth to Harriet)	HSIP5-04-015 In Pleasant Hill: On Contra Costa Blvd between Beth Drive and Harriet Drive: Installation of new sidewalk, bike lanes, traffic signal, landscaping and street lighting.	EXEMPT (40 CFR 93.126) - Bicycle and pedestrian facilities	2040
Contra Costa	CC-150012	17-02-0009	CCCTA	REMIX Software Implementation Project		EXEMPT (40 CFR 93.126) - Purchase of office, shop, and operating equipment for existing facilities	2040
Contra Costa	CC-150014	17-10-0026	WCCTA	WestCAT: Replace (1) 1998 40 f Vehicle	t WCCTA: Replace (1) 1998 Revenue Vehicle with (1) 40 ft Revenue Vehicle	EXEMPT (40 CFR 93.126) - Purchase of new buses and rail cars to replace existing vehicles or for minor expansions of the fleet	2040
Contra Costa	CC-150015	17-02-0009	WCCTA	WestCAT: Purchase (1) Fast Fare Electronic Farebox	WestCAT: Purchase and Install (1) FastFare Electronic Farebox for (1) 40 ft Revenue Vehicle	EXEMPT (40 CFR 93.126) - Purchase of operating equipment for vehicles (e.g., radios, fareboxes, lifts etc.)	2040
Contra Costa	CC-150016	17-02-0003	Richmond	The Yellow Brick Road in Richmond's Iron Triangle	Richmond: Various locations outlined in the the Yellow Brick Road Plan: Implement bike/ped improvements	EXEMPT (40 CFR 93.126) - Bicycle and pedestrian facilities	2040
Contra Costa	CC-150018	17-02-0008	Walnut Creek	Walnut Creek-Parking Guidance System Pilot	Walnut Creek: Downtown core area: Implement Parking Guidance System connected to all public parking in downtown core area.	EXEMPT (40 CFR 93.126) - Directional and informational signs	2040
Contra Costa	CC-150019	17-10-0026	BART	Concord Yard Wheel Truing Facility	BART: Concord Yard: Construct a wheel truing facility which will house a dual-guage wheel truing machine to service both BART and eBART vehicle wheels.	EXEMPT (40 CFR 93.126) - Purchase of office, I shop, and operating equipment for existing facilities	2040
Contra Costa	CC-150020	17-02-0001	ECCTA	ECCTA: Non-ADA Paratransit to FR Incentive Program	ECCTA: Systemwide: Use outreach, travel training and fare incentives to move non-ADA paratransit users to FR service	EXEMPT (40 CFR 93.126) - Operating assistance to transit agencies	2040
Contra Costa	CC-150021	17-02-0009	WCCTA	WestCAT - AVL System with APC Element.	Western Contra Costa Transit Authority (WestCAT): Systemwide: Purchase and install a new AVL system including automatic passenger counting (APC)	EXEMPT (40 CFR 93.126) - Purchase of operating equipment for vehicles (e.g., radios, fareboxes, lifts etc.)	2040
Contra Costa	CC-150022	17-10-0033	WCCTA	WCCTA: Purchase of (2) Double Decker buses	WCCTA: Purchase (2) Double Decker vehicles to expand service on the Lynx Transbay Service, by adding additional capacity to trips	EXEMPT (40 CFR 93.126) - Purchase of new buses and rail cars to replace existing vehicles or for minor expansions of the fleet	2040
Contra Costa	CC-170004	17-10-0023	MTC	Regional Planning Activities and PPM - CC County	Contra Costa: Regional Planning Activities and Planning, Programming and Monitoring (PPM)	EXEMPT (40 CFR 93.126) - Planning activities conducted pursuant to titles 23 and 49 U.S.C	2040
Contra Costa	CC-170006	17-10-0026	WCCTA		WestCAT: Replace (2) 2002 40 ft Revenue Vehicles with similar vehicles	EXEMPT (40 CFR 93.126) - Purchase of new buses and rail cars to replace existing vehicles or for minor expansions of the fleet	2040
Contra Costa	CC-170007	17-02-0009	WCCTA	WestCAT: Purchase 2 Fast Fare Electronic Fareboxes	WestCAT: Purchase and Install (2) FastFare Electronic Fareboxes	EXEMPT (40 CFR 93.126) - Purchase of operating equipment for vehicles (e.g., radios, fareboxes, lifts etc.)	2040
Contra Costa	CC-170014	17-02-0003	San Ramon	Iron Horse Trail Bike and Pedestrian Overcrossings	In San Ramon: At the intersections of Bollinger Canyon Road and the Iron Horse Trail and Crow Canyon Road and the Iron Horse Trail: Construct two bicycle/pedestrian overcrossings	EXEMPT (40 CFR 93.126) - Bicycle and pedestrian facilities	2040
Contra Costa	CC-990045	17-02-0001	WCCTA	WestCat: ADA Paratransit Operating Subsidy	WestCAT: ADA Paratransit Operating Subsidy	EXEMPT (40 CFR 93.126) - Operating assistance to transit agencies	2040
Contra Costa	CC-99T001	17-10-0027	СССТА	CCCTA: ADA Paratransit Assistance	CCCTA: ADA Paratransit Assistance to transit agency.	EXEMPT (40 CFR 93.126) - Operating assistance to transit agencies	2040
Marin	MRN010035	17-10-0026	GGBHTD	ACIS Radio Communications System	GGBHTD: Replace radio communications system on agency's bus fleet.	EXEMPT (40 CFR 93.126) - Purchase of operating equipment for vehicles (e.g., radios, fareboxes, lifts etc.)	2040

County	TIP ID	RTP ID	Sponsor	Project Title	Project Descripion	Air Quality Descripion	Conformity Analysis Year
Marin		17-10-0026		GGBHTD: Fixed Guideway Connectors	Golden Gate Ferry: Systemwide: Replace/rehab fixed guideway connectors such as floats, floating barges, ramps, and gangways	EXEMPT (40 CFR 93.126) - Reconstruction or renovation of transit buildings and structures (e.g., rail or bus buildings, storage and maintenance facilities, stations, terminals, and ancillary structures)	2040
Marin	MRN050014	17-03-0001	TAM	Central Marin Ferry Access Improvements	Central Marin: From the southern terminus of the Cal Park Hill path connecting to the east/west path adjacent to E. Sir Francis Drake Blvd.	EXEMPT (40 CFR 93.126) - Bicycle and pedestrian facilities	2040
Marin	MRN050018	17-10-0009	GGBHTD	Golden Gate Bridge Seismic Retrofit, Phase 3B	SF/Marin County: Golden Gate Bridge; Seismic retrofit of the Golden Gate Bridge - construction of suspension span, south pier and fender.	EXEMPT (40 CFR 93.126) - Widening narrow pavements or reconstructing bridges (no additional travel lanes)	2040
Marin	MRN050019	17-10-0009	GGBHTD	Golden Gate Bridge-Suicide Deterrent SafetyBarrier	Golden Gate Bridge: Build suicide deterrent system. Including design & Environmental analysis, plus analysis of alternatives & wind tunnel tests to ensure the feasibility of designs and build deterrent	EXEMPT (40 CFR 93.126) - Safer non-Federal-aid system roads	2040
Marin	MRN050025	17-10-0026	GGBHTD	GGBHTD: Facilities Rehabilitation	GGBHTD: Systemwide: Rehabilitate agency's maintenance and operating facilities and replace heavy duty operating and maintenance equipment.	EXEMPT (40 CFR 93.126) - Reconstruction or renovation of transit buildings and structures (e.g., rail or bus buildings, storage and maintenance facilities, stations, terminals, and ancillary structures)	2040
Marin	MRN050033	17-03-0001	Marin County	Non-motorized Transp. Pilot Program - Marin County	Marin County; Various locations; Lump sum Non-motorized Transportation Pilot Program. Project is consistent with 40 CFR Part 93.126, 127, 128, Exempt Tables 2 & 3.	EXEMPT (40 CFR 93.126) - Bicycle and pedestrian facilities	2040
Marin	MRN070002	17-10-0022	Mill Valley	Mill Valley - Miller Avenue Rehabilitation	HSIP5-04-009 - Mill Valley: Miller Avenue between Sunnyside Ave and Almonte Blvd: Pavement resurfacing, reconstruction of bicycle lanes, modifications to traffic islands, and improvements to sidewalk	EXEMPT (40 CFR 93.126) - Pavement resurfacing and/or rehabilitation	2040
Marin	MRN070009	17-03-0001	San Rafael	San Rafael - Non-motorized Transport Pilot Program	San Rafael: Construct infrastructure, network planning, & educational programs to ascertain whether bicycling and walking can result in greater share of overall trips and reduce SOV usage.	EXEMPT (40 CFR 93.126) - Bicycle and pedestrian facilities	2040
Marin	MRN070017	17-03-0001	TAM	TAM - Non-motorized Transportation Pilot Program	Marin County: Construct infrastructure, network planning, & educational programs to ascertain whether bicycling and walking can result in greater share of overall trips and reduce SOV usage.	EXEMPT (40 CFR 93.126) - Bicycle and pedestrian facilities	2040
Marin	MRN070019	17-03-0001	Marin County	Marin Parklands Visitor Access, Phase 2	Marin Parklands: Pacific Way bridge at Big Lagoon: Reconstruct bridge and widen to add bike lanes. No added motor-vehicle capacity	EXEMPT (40 CFR 93.126) - Bicycle and pedestrian facilities	2040
Marin	MRN090049	17-03-0001	Marin County	Non-motorized Transp. Projects - Marin County	Marin County; Various locations; Bicycle & pedestrian improvement projects	EXEMPT (40 CFR 93.126) - Bicycle and pedestrian facilities	2040
Marin	MRN110010	17-03-0001	Sausalito	Sausalito - Bridgeway/US 101 Off Ramp Bicycle Imps	Sausalito: Highway 101 Off Ramp/Bridgeway/Gate 6 Intersection: Improve bicycle traffic	EXEMPT (40 CFR 93.126) - Bicycle and pedestrian facilities	2040
Marin	MRN110033	17-03-0001	Marin County	Miller Creek Road Bike Lanes and Ped Improvements	In Marin County:On Miller creek road, Add Class 2 Bicycle Lanes by restriping road and intersection improvements at Miller Creek and Marinwood Avenue to enhance pedestrian and cyclist safety	EXEMPT (40 CFR 93.126) - Bicycle and pedestrian facilities	2040
Marin	MRN110034	17-10-0025	TAM	Highway 101 Landscaping for Gap Closure Project	In Marin County, On Highway 101, Landscaping for the Gap Closure Project.	EXEMPT (40 CFR 93.126) - Plantings, landscaping, etc	2040
Marin	MRN110040	17-10-0026	MCTD	MCTD Preventive Maintenance	Marin Transit: Systemwide: Bus Transit Preventative maintenance	EXEMPT (40 CFR 93.126) - Rehabilitation of transit vehicles	2040
Marin	MRN110041	17-10-0027	MCTD	Marin Transit Low Income Youth Pass Program	Marin Transit: Provide low-income youth free bus passes. Other local funds are made available for this project by applying STP/CMAQ funding available through the TPI program to MRN110040	EXEMPT (40 CFR 93.126) - Continuation of ridesharing and van-pooling promotion activities at current levels	2040
Marin	MRN110045	17-10-0026	GGBHTD	GGBHTD: Replace 7 - 40' Diesel Buses	GGBHTD: Replace seven (7) 40' Diesel Buses	EXEMPT (40 CFR 93.126) - Purchase of new buses and rail cars to replace existing vehicles or for minor expansions of the fleet	2040

County	TIP ID	RTP ID	Sponsor	Project Title	Project Descripion	Air Quality Descripion	Conformity Analysis Year
Marin	MRN110047			MCTD: ADA Paratransit Assistance	MCTD: ADA Paratransit Assistance to transit agency.	EXEMPT (40 CFR 93.126) - Operating assistance to transit agencies	2040
Marin	MRN130004	17-10-0022	San Rafael	San Rafael Various Streets and Roads Preservation	San Rafael: Point San Pedro Rd from 600' north of Biscayne Dr to Riviera Dr and Del Presidio Blvd from Manual T. Freitas Parkway to Las Gallinas Ave: Resurface roadway	EXEMPT (40 CFR 93.126) - Pavement resurfacing	2040
Marin	MRN130005	17-03-0016	San Rafael	San Rafael Transit Center Pedestrian Access Imps.	San Rafael: In the vicinity of the Bettini Transit Center and the future SMART station: Upgrade existing traffic signal equipment to be compliant with rail and improve pedestrian facilities	EXEMPT (40 CFR 93.127) - Intersection signalization projects at individual intersections	2040
Marin	MRN130006	17-10-0022	Ross	Bolinas Avenue and Sir Francis Drake Intersection	Ross: On Sir Francis Drake Blvd from Winship Ave through the 100	EXEMPT (40 CFR 93.126) - Pavement resurfacing and/or rehabilitation	2040
Marin	MRN130007	17-03-0004	Marin County	North Civic Center Drive Improvements	In San Rafael: On Civic Center Drive from Merrydale Overcrossing/Scettrini Drive to Judge Haley Drive: Construct bike/ped improvements	EXEMPT (40 CFR 93.127) - Intersection channelization projects	2040
Marin	MRN130009	17-03-0005	Fairfax	Parkade Circulation and Safety Improvements	Fairfax: Between Sir Francis Drake Boulevard, Pacheco Avenue, Claus Drive and Broadway: Improve bicycle, pedestrian, transit, and vehicular circulation and safety around and through the Parkade in	EXEMPT (40 CFR 93.127) - Bus terminals and transfer points	2040
Marin	MRN130010	17-10-0022	Marin County	Donahue Street Road Rehabilitation Project	Marin County: Donahue St from Drake Ave. to Bridge Blvd. and Bridge Blvd. from Donahue St. to Bridgeway: Rehabilitate roadway; Donahue St. at Terners Dr. and at Bridge Blvd: Upgrade traffic signal	EXEMPT (40 CFR 93.126) - Pavement resurfacing and/or rehabilitation	2040
Marin	MRN130011	17-10-0022	Novato	DeLong Avenue and Ignacio Boulevard Resurfacing	Novato: At the DeLong Avenue and Ignacio Boulevard interchanges: Reconstruct the bridge deck approaches with appropriate conforms and improved pavement surfaces to improve vehicular, pedestrian	EXEMPT (40 CFR 93.126) - Pavement resurfacing and/or rehabilitation	2040
Marin	MRN130012	17-03-0001	Mill Valley	Bayfront Park Recretional Bay Access Pier Rehab	Mill Valley: Bayfront Park: Construct trail connector to Bay Trail and waterfront including a reconstruction of the pier	EXEMPT (40 CFR 93.126) - Bicycle and pedestrian facilities	2040
Marin	MRN130013	17-03-0001	San Anselmo	Sunny Hill Ridge and Red Hill Trails	In San Anselmo: Near Sunny Hill and Red Hill: Construct three miles of hiking trails	EXEMPT (40 CFR 93.126) - Bicycle and pedestrian facilities	2040
Marin	MRN130014	17-03-0001	Marin County	Mill Valley-Sausalito Pathway Preservation	Marin County: Mill Valley-Sausalito multiuse pathway from East Blithedale Avenue to Almonte Boulevard in Mill Valley: Rehabilitate multi-use path	EXEMPT (40 CFR 93.126) - Bicycle and pedestrian facilities	2040
Marin	MRN130015	17-03-0005	GGBHTD	GGBHTD - Transit Systems Enhancements	GGBHTD: Systemwide: systems, technology and communication enhancements to transit fleet and facilites.	EXEMPT (40 CFR 93.126) - Construction or renovation of power, signal, and communications systems	2040
Marin	MRN150003	17-03-0005	MCTD	MCTD: On Board Vehicle Equipment	MCTD: Farebox: Install fareboxes on 62 paratransit vehicles and Dial-A-Ride vehicles. Replace fareboxes on 18 fixed route vehicles vehicles	EXEMPT (40 CFR 93.126) - Purchase of operating equipment for vehicles (e.g., radios, fareboxes, lifts, etc.)	2040
Marin	MRN150004	17-10-0015	TAM	TAM - Car Share Canal	Marin County: Car Share CANAL is a Pilot Project to Integrate Transit, focused on Environmental Justice, Mobility, Immigration Support and Climate Protection Education. This is a non infrastructure project.	EXEMPT (40 CFR 93.126) - Continuation of ride- sharing and van-pooling promotion activities at current levels	2040
Marin	MRN150005	17-10-0026	GGBHTD	MS Sonoma Ferry Boat Refurbishment	GGBHTD: MS Sonoma: Refurbish 38-year old ferry vessel	EXEMPT (40 CFR 93.126) - Rehabilitation of transit vehicles	2040
Marin	MRN150007	17-10-0027	GGBHTD	GGBHTD: On-Board Bus and Ferry Surveys	GGBHTD: Systemwide: Conduct survey of bus and ferry passengers to collect ridership and socioeconomic data, required to support equity analyses for Title VI for fare or major service changes.	EXEMPT (40 CFR 93.126) - Grants for training and research programs	2040
Marin	MRN150008	17-03-0001	San Rafael	Grand Avenue Bicycle Pedestrian Improvements	San Rafael: Grand Ave accross the San Rafael Canal: Construct bridge and sidewalk improvements for bicyclists and pedestrians	EXEMPT (40 CFR 93.126) - Bicycle and pedestrian facilities	2040
Marin	MRN150010	17-10-0026	MCTD	MCTD - Relocate Transit Maintenance Facility	In North Eastern Marin County: Relocate contractor maintenance facilities in a centralized location, including bus parking and three maintenance bays.	EXEMPT (40 CFR 93.126) - Construction of new bus or rail storage/maintenance facilities categorically excluded in 23 CFR part 771	2040
Marin	MRN150011	17-10-0026	MCTD	MCTD- Replace 2 Shuttle Vehicles	MCTD: Replace two fixed route shuttle buses that are beyond their useful life.	EXEMPT (40 CFR 93.126) - Purchase of new buses and rail cars to replace existing vehicles or for minor expansions of the fleet	2040

County	TIP ID	RTP ID	Sponsor	Project Title	Project Descripion	Air Quality Descripion	Conformity Analysis Year
Marin		17-10-0026	•	MCTD - Replace 13 -40ft Buses	MCTD: Replace 13 40ft vehicles that are beyond their useful life	EXEMPT (40 CFR 93.126) - Purchase of new buses and rail cars to replace existing vehicles or for minor expansions of the fleet	2040
Marin	MRN150013	17-10-0026	MCTD	MCTD - Emergency Radio System	MCTD: Replace radio system on fixed route shuttles and rural service to meet emergency radio requirements.	EXEMPT (40 CFR 93.126) - Purchase of operating equipment for vehicles (e.g., radios, fareboxes, lifts etc.)	
Marin	MRN150014	17-10-0026	GGBHTD	GGBHTD Ferry Major Components Rehab	GGBHTD: Systemwide: Ferry Rehab, replace major ferry components such as navigation systems, dry-dock, hull, interior, life saving equipment, propulsion and other ferry components.	EXEMPT (40 CFR 93.126) - Rehabilitation of transit vehicles	2040
Marin	MRN150015	17-10-0026	GGBHTD	GGBHTD Ferry Propulsion Systems Replacement	GGBHTD: Systemwide: Ferry propulsion systems: replacement of power distribution systems, propellers, engines, generators, gear boxes, etc. for Golden Gate Ferry vessels.	EXEMPT (40 CFR 93.126) - Rehabilitation of transit vehicles	2040
Marin	MRN150016	17-10-0022	Novato	Vineyard Road Improvements	Novato: Vineyard Road from Wilson Avenue to Sutro Avenue: Perform pavement rehabilitation, install bicycle lanes, and property owner-funded frontage improvements	EXEMPT (40 CFR 93.126) - Pavement resurfacing and/or rehabilitation	2040
Marin	MRN170001	17-10-0023	MTC	Regional Planning Activities and PPM - Marin	Marin: Regional Planning Activities and Planning, Programming and Monitoring (PPM)	EXEMPT (40 CFR 93.126) - Planning activities conducted pursuant to titles 23 and 49 U.S.C	2040
Marin	MRN170003	17-10-0026	MCTD	MCTD: Replace Paratransit Vehicles	MCTD: Replace 19 Paratransit Vehicles	EXEMPT (40 CFR 93.126) - Purchase of new buses and rail cars to replace existing vehicles or for minor expansions of the fleet	2040
Marin	MRN170004	17-10-0026	MCTD	MCTD: Replace Paratransit Vehicles with Vans	MCTD: Replace two Paratransit Vehicles with Vans and purchase a third vehicle as a non-revenue support vehicle	EXEMPT (40 CFR 93.126) - Purchase of new buses and rail cars to replace existing vehicles or for minor expansions of the fleet	2040
Marin	MRN170009	17-10-0026	GGBHTD	GGBHTD: Replace Paratransit Vehicles	GGBHTD: Replace 8 paratransit vehicles	EXEMPT (40 CFR 93.126) - Purchase of new buses and rail cars to replace existing vehicles or for minor expansions of the fleet	2040
Marin	MRN170011	17-03-0001	TAM	North-South Greenway Gap Closure	Marin County: Northern Segment: US101 off-ramp over Corte Madera Creek and along Old Redwood Highway to US101 overcrossing: widen to add bike/ped path. Southern Segment: From Northern	EXEMPT (40 CFR 93.126) - Bicycle and pedestrian facilities	2040
Marin	MRN970016	17-10-0009	GGBHTD	Golden Gate Bridge Seismic Retrofit, Ph: 1-3A	San Francisco /Marin Counties: Golden Gate Bridge; Seismic retrofit of the Golden Gate Bridge - construction on north and south approach viaducts, and Ft. Point Arch.	EXEMPT (40 CFR 93.126) - Widening narrow pavements or reconstructing bridges (no additional travel lanes)	2040
Marin	MRN990017	17-10-0026	GGBHTD	Ferry channel & berth dredging	Golden Gate Ferry: From San Francisco to Marin County; Dredge ferry channel and berth.	EXEMPT (40 CFR 93.126) - Reconstruction or renovation of transit buildings and structures (e.g., rail or bus buildings, storage and maintenance facilities, stations, terminals, and ancillary structures)	2040
Napa	NAP030004	17-10-0027	NVTA	NVTA: ADA Operating Assistance	Napa: ADA operating assistance for paratransit service	EXEMPT (40 CFR 93.126) - Operating assistance to transit agencies	2040
Napa	NAP030005	17-04-0006	NVTA	Napa: Bus Stop Improvements	Napa Vine: Various bus stop improvements throughout the Napa County transit service areas. Add City/County Bus Passenger Amenities especially ADA Bus Stop Improvements.	EXEMPT (40 CFR 93.126) - Construction of small passenger shelters and information kiosks	2040
Napa	NAP090003	17-04-0009	NVTA	SR 12/29/221 Soscol Junction Interchange Study	In Napa County, study alternatives to construct new southbound Route 221 to southbound Route 29 flyover (including auxilary lane to Route 12/Route 29). TIP project is for ENV and PSE only.	EXEMPT (40 CFR 93.126) - Planning and technical studies	2020
Napa	NAP090005	17-10-0026	NVTA	NVTA: Replace Rolling Stock	NVTA: Replace rolling stock for fixed-route, paratransit, and community shuttle fleet.	EXEMPT (40 CFR 93.126) - Purchase of new buses and rail cars to replace existing vehicles or for minor expansions of the fleet	2040
Napa	NAP090008	17-10-0026	NVTA	NVTA Equipment Replacement and Upgrades	NVTA: Napa Vine service area: Replacement and upgrades to transit equipment	EXEMPT (40 CFR 93.126) - Purchase of office, shop, and operating equipment for existing facilities	2040
Napa	NAP110014	17-04-0001	NVTA	Napa Valley Vine Trail Design and Construction	Napa County: Various locations: Design and construction of individual segments of Vine Trail.	EXEMPT (40 CFR 93.126) - Bicycle and pedestrian facilities	2040

County	TIP ID	RTP ID	Sponsor	Project Title	Project Descripion	Air Quality Descripion	Conformity Analysis Year
Napa			Napa County	Silverado Trail Phase H Rehab	County of Napa: On Silverado Trail from Howell Mtn to Zinfandel (Phase H); rehabilitate roadway retaining existing Class II bicycle lanes	EXEMPT (40 CFR 93.126) - Pavement resurfacing and/or rehabilitation	2040
Napa	NAP110026	17-10-0024	Napa County	Hardin Rd Bridge Replacement - 21C0058	Napa County: On Harding Rd at Maxwell Creek, 1.6M SE of Pope Cyn Rd: Replace existing one lane bridge with new 2-lane bridge to meet standards	EXEMPT (40 CFR 93.126) - Projects that correct, improve, or eliminate a hazardous location or feature	2040
Napa	NAP110027	17-10-0024	Napa County	Loma Vista Dr Bridge Replacement - 21C0080	Napa County: Loma Vista Dr over Soda Creek, 1.4 miles north of Silverado Trail: replace existing one lane bridge with new two lane bridge to meet standards	EXEMPT (40 CFR 93.126) - Projects that correct, improve, or eliminate a hazardous location or feature	2040
Napa	NAP110028	17-04-0005	Napa	California Boulevard Roundabouts	City of Napa: At at First Street/ California Blvd. and Second Street/ California Blvd: Construct roundabouts Caltrans: Construct roundabout at Northbound off-ramp of SR 29 and First Street	EXEMPT (40 CFR 93.127) - Intersection channelization projects	2040
Napa	NAP130003	17-10-0022	Napa County	Airport Boulevard Rehabilitation	In Napa County: On Airport Boulevard between SR 29 and Napa County Airport: Rehabilitate roadway and retrofit curb ramps at 3 intersections, retaining existing Class II bicycle lanes.	EXEMPT (40 CFR 93.126) - Pavement resurfacing and/or rehabilitation	2040
Napa	NAP130004	17-04-0001	Napa	Highway 29/Napa Creek Bicycle Path Upgrade	Napa: On the North side of Napa Creek under Highway 29: Construct a Class 1 bicycle and pedestrian path	EXEMPT (40 CFR 93.126) - Bicycle and pedestrian facilities	2040
Napa	NAP130007	17-04-0002	Caltrans	Hwy 29 Grayson Ave. Signal Construction	In St. Helena: At the intersection of Hwy 29 and Grayson Ave: Install three way signal with ADA ramp upgrades	EXEMPT (40 CFR 93.127) - Intersection signalization projects at individual intersections	2040
Napa	NAP130008	17-04-0001	Yountville	Hopper Creek Pedestrian Bridge and Path Project	Yountville: Along Hopper Creek from Oak Circle Open Space to Mission St: Construct multi-use pathway and a pedestrian bridge across Hopper Creek	EXEMPT (40 CFR 93.126) - Bicycle and pedestrian facilities	2040
Napa	NAP130009	17-10-0022	Napa County	Silverado Trail Phase G Rehab	County of Napa: On Silverado Trail from Calistoga to Larkmead (Phase G); rehabilitate roadway retaining existing Class II bicycle lanes	EXEMPT (40 CFR 93.126) - Pavement resurfacing and/or rehabilitation	2040
Napa	NAP130010	17-04-0002	Napa County	Silverado Trail Yountville-Napa Safety Improvement	In Napa County: On Silverado Trail at Yountville Crossroad: Construct intersection safety improvements; On Silverado Trail between Yountville and Napa: Install rumble strips	EXEMPT (40 CFR 93.127) - Intersection channelization projects	2040
Napa	NAP150001	17-04-0002	Calistoga	SR 128 and Petrified Forest Intersection Imp	In Calistoga: On SR 128 and Petrified Forest Road, convert 4-way stop controlled intersection to a traffic signal.	EXEMPT (40 CFR 93.127) - Intersection signalization projects at individual intersections	2040
Napa	NAP150003	17-04-0001	NVTA	Napa Valley Vine Trail Calistoga St. Helena Seg.	In Napa County: From Calistoga to St. Helena: Construct multi-use trail	EXEMPT (40 CFR 93.126) - Bicycle and pedestrian facilities	2040
Napa	NAP170001	17-10-0023	MTC	Regional Planning Activities and PPM - Napa	Napa: Regional Planning Activities and Planning, Programming and Monitoring (PPM)	EXEMPT (40 CFR 93.126) - Planning activities conducted pursuant to titles 23 and 49 U.S.C	2040
Napa	NAP170002	17-10-0022	Napa County	Napa County: 2014 Earthquake Pavement Repair	In Napa County: On various federal-aid system roads: Repair pavement damage caused by 2014 earthquake.	EXEMPT (40 CFR 93.126) - Emergency relief (23 U.S.C. 125)	2040
Napa	NAP970010	17-10-0027	NVTA	Napa Vine Operating Assistance		EXEMPT (40 CFR 93.126) - Operating assistance to transit agencies	2040
Regional/Multi- County	BRT030004	17-10-0005	BART	BART Train Control Renovation	BART: Replace obsolete elements and subsystems of the train control system.	EXEMPT (40 CFR 93.126) - Reconstruction or renovation of transit buildings and structures (e.g., rail or bus buildings, storage and maintenance facilities, stations, terminals, and ancillary structures)	2030
Regional/Multi- County	BRT030005	17-10-0005	BART	BART: Traction Power System Renovation	BART: System wide: Replace obsolete elements and subsystems of the traction power system to maintain and improve reliability and safety	EXEMPT (40 CFR 93.126) - Reconstruction or renovation of transit buildings and structures (e.g., rail or bus buildings, storage and maintenance facilities, stations, terminals, and ancillary structures)	2030
Regional/Multi- County	BRT97100B	17-10-0026	BART	BART: Rail, Way and Structures Program	BART: Systemwide; Replace worn out mainline rail and make other timely reinvestments in way.	EXEMPT (40 CFR 93.126) - Rehabilitation or reconstruction of track structures, track, and trackbed in existing rights-of-way	2040
Regional/Multi- County	BRT99T01B	17-10-0005	BART	BART:ADA Paratransit Capital Accessibility Improve	BART: At various stations: Capital Access Improvements Program including, station elevator improvements, installation of hands-free emergency telephones, and tactile stair tread replacement	EXEMPT (40 CFR 93.126) - Operating assistance to transit agencies	2030

County	TIP ID	RTP ID	Sponsor	Project Title	Project Descripion	Air Quality Descripion	Conformity Analysis Year
Regional/Multi- County	CC-130048	17-10-0005 E	BART	BART Station Modernization Program	All BART Stations: Implement station access improvements, upgrade of lighting, elevator, escalator, stairs, railings, station agent booth, roof, walls, painting, and noise reduction.	EXEMPT (40 CFR 93.126) - Reconstruction or renovation of transit buildings and structures (e.g., rail or bus buildings, storage and maintenance facilities, stations, terminals, and ancillary structures)	2030
Regional/Multi- County	MTC050001	17-10-0015 N	/TC	Bay Area Commuter Benefits Program	San Francisco Bay Area: Region wide: Implement the Bay Area Commuter Benefits Program. Toll credits applied in lieu of match	EXEMPT (40 CFR 93.126) - Continuation of ride- sharing and van-pooling promotion activities at current levels	2040
Regional/Multi- County	MTC050020	17-10-0029 N	MTC	Real-time Transit Information Program	San Francisco Bay Area: Regionwide; Provide real-time transit information to riders at transit stops or via telephone, wireless or internet communication.	EXEMPT (40 CFR 93.126) - Directional and informational signs	2040
Regional/Multi- County	MTC050021	17-10-0015 N	ИТС	Safe Routes to Transit	Regionwide: Grants to fund infrastructure projects that improve bike/ped access to transit stations. Including signs, multi-use trails and bike parking.	EXEMPT (40 CFR 93.126) - Bicycle and pedestrian facilities	2040
Regional/Multi- County	REG050020	17-10-0026 E	BART	BART Car Exchange (Preventive Maintenance)	BART: Preventive maintenance program, including maintenance of rail cars and other system components in exchange for local funds to the BART car replacement reserve.	EXEMPT (40 CFR 93.126) - Rehabilitation of transit vehicles	2040
Regional/Multi- County				GL: JARC FY 09 - FY 10 - Large UA		EXEMPT (40 CFR 93.126) - Operating assistance to transit agencies	2040
Regional/Multi- County	REG090039	17-10-0022 N	MTC	Regional Streets and Roads Program	Regionwide: Regional Streets and Roads Program including providing assistance to Bay Area agencies to implement & maintain computerized pavement management system (PMS), implementing PTAP	EXEMPT (40 CFR 93.126) - Planning activities conducted pursuant to titles 23 and 49 U.S.C	2040
Regional/Multi- County	REG090042	17-10-0029 N	ИТС	511 Traveler Information	Regionwide: Provides multimodal, accurate, reliable, and accessible traveler information on multiple dissemination platforms; serves as the go-to source during major disruptions and emergencies; and	EXEMPT (40 CFR 93.126) - Directional and informational signs	2040
Regional/Multi- County	REG090044	17-10-0013 N	/ITC-SAFE	Incident Management Program	Regionwide: Manage congestion by implementing strategies to enhance mobility and safety, and reduce the impacts of traffic incidents, including advanced transportation management technologies and	EXEMPT (40 CFR 93.126) - Traffic control devices and operating assistance other than signalization	2040
Regional/Multi- County	REG090045	17-10-0028 N	/ITC	Clipper Fare Collection System	San Francisco Bay Area: Regionwide; Design, build, operate and maintain the Clipper fare collection system. Note: Translink became Clipper on 6/16/10.	EXEMPT (40 CFR 93.126) - Purchase of operating equipment for vehicles (e.g., radios, fareboxes, lifts, etc.)	2040
Regional/Multi- County	REG090046	17-10-0013 N	итс	Regional Arterial Operations & Signal Timing Prog	Regional: Develop plans to guide arterial investments, and provide project management and traffic engineering/tech assistance (including procuring traffic signal & comm. equipment and	EXEMPT (40 CFR 93.126) - Traffic control devices and operating assistance other than signalization	2040
Regional/Multi- County	REG090051	17-10-0026 C	Caltrain	Caltrain: Revenue Vehicle Rehab Program	Caltrain: Systemwide: Provide overhauls and repairs/replacements to key components of the Caltrain rolling stock to maintain it in a state of good repair.	EXEMPT (40 CFR 93.126) - Rehabilitation of transit vehicles	2040
Regional/Multi- County	REG090054	17-10-0026 V	VETA	WETA: Ferry Channel & Berth Dredging	WETA: Various service areas: Dredge ferry channel, ferry basin and berth	EXEMPT (40 CFR 93.126) - Rehabilitation or reconstruction of track structures, track, and trackbed in existing rights-of-way	2040
Regional/Multi- County	REG090055	17-10-0026 V	VETA	WETA: Ferry Propulsion System Replacement	WETA: Ongoing: A mid-life overhaul is scheduled when a ferry reaches approximately 12.5 years of service life. Equipment service hours and specific vessel needs may affect the timing of the projects.	EXEMPT (40 CFR 93.126) - Rehabilitation of	2040
Regional/Multi- County	REG090057	17-10-0026 V	VETA	WETA: Ferry Major Component Rehab/Replacement	WETA: Ferry vessels are required to undergo periodic haul-out and rehabilitation work to remain in working order over their 25-year life.	· · · · · · · · · · · · · · · · · · ·	2040
Regional/Multi- County	REG090065	17-10-0015 N	MTC	Climate Initiatives Program Public Education	Climate Initiatives Program: Regionwide, community-based social marketing campaign & support for programs to encourage sustainable transportation behavioral changes to reduce criteria pollutants and	EXEMPT (40 CFR 93.126) - Grants for training and research programs	2040

County	TIP ID	RTP ID	Sponsor	Project Title	Project Descripion	Air Quality Descripion	Conformity Analysis Year
Regional/Multi- County	REG090067	17-10-0026 \	WETA	WETA: Fixed Guideway Connectors	WETA: Various locations: This project will replace/rehab fixed guideway connectors such as floats, floating barges, ramps and gangways throughout the system.	EXEMPT (40 CFR 93.126) - Reconstruction or renovation of transit buildings and structures (e.g., rail or bus buildings, storage and maintenance facilities, stations, terminals, and ancillary structures)	2040
Regional/Multi- County				Regional Bicycle Sharing Program	Regionwide: various locations: Implement a bikesharing program	EXEMPT (40 CFR 93.126) - Bicycle and pedestrian facilities	2040
Regional/Multi- County	REG110011	17-10-0015 N	MTC	Electric Vehicle Funding Strategies	Region-wide: Support the deployment of electric vehicles in the Bay Area including approaches such as infrastructure, outreach, and other supportive strategies.	renovation of power, signal, and communications systems	2040
Regional/Multi- County				WETA: Facilities Rehabilitation	WETA: Various Locations: Rehabilitate ferry facilities in order to maintain existing transit services.	EXEMPT (40 CFR 93.126) - Reconstruction or renovation of transit buildings and structures (e.g., rail or bus buildings, storage and maintenance facilities, stations, terminals, and ancillary structures)	2040
Regional/Multi- County	REG110028	17-10-0011 N	MTC	GL: FY10 JARC Mobility Management	GL: Mobility Management. Various mobility management projects in the SFO, Concord and San Jose large urbanized areas. Project is consistent with 40 CFR Part 93.126, 127, 128, Exempt Tables 2 & 3.	EXEMPT (40 CFR 93.126) - Operating assistance to transit agencies	2040
Regional/Multi- County	REG110030	17-10-0008 (	Caltrain	Caltrain Positive Train Control System	CBOSS/PTC is an advanced train control system that allows for automated collision prevention, improved manual collision prevention, and improved headways. The FRA has mandated PTC be in place by	EXEMPT (40 CFR 93.126) - Construction or renovation of power, signal, and communications systems	2030
Regional/Multi- County	REG110032	17-10-0011 N	MTC	GL: JARC FY11-FY12 Large UA	GL: JARC FY11-FY12 Large UA. Various JARC projects in large urbanized areas. Project is consistent with 40 CFR Part 93.126, 127, 128, Exempt Tables 2 & 3.	EXEMPT (40 CFR 93.126) - Operating assistance to transit agencies	2040
Regional/Multi- County	REG110039	17-10-0011 N	MTC	GL: 5307 JARC Set-aside FY13- FY14 Large UA	GL: 5307 JARC Set-aside FY13 Large UA. Various 5307 (former JARC) projects in large urbanized areas. Project is consistent with 40 CFR Part 93.126, 127, 128, Exempt Tables 2 & 3.	EXEMPT (40 CFR 93.126) - Operating assistance to transit agencies	2040
Regional/Multi- County	REG110041	17-10-0027 (	Caltrans	GL: FTA Non-Urbanized Formula Program	GL: FTA Section 5311 Non-Urbanized Formula Program, Non-ITS portion. Projects include capital and operating assistance, capital and preventive maintenance. Projects consistent with 40 CFR Part 93.126,	EXEMPT (40 CFR 93.126) - Operating assistance to transit agencies	2040
Regional/Multi- County	REG110042	17-10-0011 (	Caltrans	GL: Elderly & Persons with Disability Program	Region-Wide: Eld. & persons with Disabilities. Prog Lump Sum Listing; Project incl. Veh. replacements, minor expansion & office equip. Consist with 40 CFR Part 93.126, 127, 128 Exempt Tables 2 & 3.	EXEMPT (40 CFR 93.126) - Purchase of new buses and rail cars to replace existing vehicles or for minor expansions of the fleet	2040
Regional/Multi- County	REG110044	17-10-0026	ACE	ACE Positive Train Control	ACE System-wide: Install an advanced train control system that allows for automated collision prevention, improved manual collision prevention, and improved headways.	EXEMPT (40 CFR 93.126) - Construction or renovation of power, signal, and communications systems	2040
Regional/Multi- County	REG130001	17-10-0024 N	MTC	Toll Bridge Maintenance	Region-wide: Seven state-owned toll bridges: routine maintenance of bridge facilities	EXEMPT (40 CFR 93.126) - Widening narrow pavements or reconstructing bridges (no additional travel lanes)	2040
Regional/Multi- County	REG130002	17-10-0024 N	MTC	Toll Bridge Rehabilitation Program	Bay Area: On 7 state-owned toll bridges: Rehabilitation program	EXEMPT (40 CFR 93.126) - Widening narrow pavements or reconstructing bridges (no additional travel lanes)	2040
Regional/Multi- County	REG130003	17-10-0030 N	MTC-SAFE	FSP and Call Box Program	Regionwide: Manage congestion by preventing and/or addressing minor & major highway incidents/events including FSP and Call Box.	EXEMPT (40 CFR 93.126) - Traffic control devices and operating assistance other than signalization	2040
Regional/Multi- County				Transit Oriented Affordable Housing	Bay Area Region: Establish a land acquisition and land banking financing fund to maximize the production of affordable housing near transit stations	EXEMPT (40 CFR 93.126) - Grants for training and research programs	
Regional/Multi- County	REG150002	17-10-0027(	Caltrans	GL: FTA 5311 Rural Area FY15	GL: FTA Section 5311 Rural Area Program, Non-ITS portion. Projects include capital and operating assistance. Projects consistent with 40 CFR Part 93.126 Exempt Table 2	EXEMPT (40 CFR 93.126) - Operating assistance to transit agencies	2040

County	TIP ID	RTP ID	Sponsor	Project Title	Project Descripion	Air Quality Descripion	Conformity Analysis Year
Regional/Multi- County	REG150003	17-10-0011	Caltrans	GL: Elderly&Persons with Disability Prog FY13-FY14	Region-Wide: Elderly & persons with Disabilities. Prog Lump Sum Listing; Project incl. Veh. replacements, minor expansion & office equip. Consist with 40 CFR Part 93.126 Exempt Table 2	EXEMPT (40 CFR 93.126) - Purchase of new buses and rail cars to replace existing vehicles or for minor expansions of the fleet	2040
Regional/Multi- County	REG150004	17-10-0011	MTC	GL: Lifeline Cycle 4 5307 JARC	GL: 5307 JARC Set-aside FY13 Small UA and FY14-FY16 Large and Small UA. Various 5307 (former JARC) projects in large and small urbanized areas. Project is consistent with 40 CFR Part 93.126 Exempt	EXEMPT (40 CFR 93.126) - Operating assistance to transit agencies	2040
Regional/Multi- County	REG150005	17-10-0011	BART	Transit-Oriented Development Pilot Planning Progra	Oakland and San Francisco: Develop a comprehensive TOD	EXEMPT (40 CFR 93.126) - Planning and technical studies	2040
Regional/Multi- County	REG150006	17-10-0032	Caltrain	Caltrain Station Management Toolbox	Caltrain: Systemwide: Develop tools to plan for transit-oriented development and multi-modal access improvements along the corridor. (Other Federal funds are FTA TOD Planning Program funds)	EXEMPT (40 CFR 93.126) - Planning and technical studies	2040
Regional/Multi- County	REG170001	17-10-0023	MTC	Regional Planning Activities and PPM - MTC	Regional: Regional Planning Activities and Planning, Programming and Monitoring (PPM)	EXEMPT (40 CFR 93.126) - Planning activities conducted pursuant to titles 23 and 49 U.S.C	2040
Regional/Multi- County	REG170002	17-10-0013	MTC	Transportation Management Systems	Regionwide: Implement a collective approach to freeway operations and management, including field devices that monitor travel conditions and disseminate information; response to freeway incidents; and	EXEMPT (40 CFR 93.126) - Traffic control devices and operating assistance other than signalization	2040
Regional/Multi- County	REG170003	17-10-0029	MTC	511 Carpool and Vanpool Programs	Regional: Operate Carpool and Vanpool Programs. Toll credits applied in lieu of match; non-federal funds are non-participating	EXEMPT (40 CFR 93.126) - Continuation of ride- sharing and van-pooling promotion activities at current levels	2040
Regional/Multi- County	REG170006	17-10-0015	MTC	Spare the Air Youth	Regional: Education and Outreach: Program designed to reduce greenhouse gas emissions and vehicle miles traveled through education and encouragement programs for youth and families.	EXEMPT (40 CFR 93.126) - Grants for training and research programs	2040
Regional/Multi- County	REG170007	17-10-0013	MTC	MTC - Incident Management Program	Regionwide: Manage congestion by implementing strategies to enhance mobility and safety, and reduce the impacts of traffic incidents, including advanced transportation management technologies and	EXEMPT (40 CFR 93.126) - Traffic control devices and operating assistance other than signalization	2040
Regional/Multi- County	REG170008	17-01-0002	BART	BART Integrated Carpool to Transit Access Program	BART: Program to better integrate carpool access to public transit by matching carpools through an app. The app facilitates carpool matching, payment, and parking space reservation at the BART station.	EXEMPT (40 CFR 93.126) - Continuation of ride- sharing and van-pooling promotion activities at current levels	2040
Regional/Multi- County	REG170009	17-10-0005	BART	BART Train Seat Modification	BART: On up to 360 existing BART cars: Remove 7 seats to provide immediate relief for passengers in the peak period commute hours	EXEMPT (40 CFR 93.126) - Rehabilitation of transit vehicles	2030
Regional/Multi- County	SM-050041	17-10-0026	Caltrain	Caltrain: Signal/Communication Rehab. & Upgrades	Caltrain: Systemwide: Rehabilitate existing signal system and upgrade/replace communication equipment.	EXEMPT (40 CFR 93.126) - Construction or renovation of power, signal, and communications systems	2040
Regional/Multi- County	VAR130002	17-10-0027	MTC	GL: JARC FY12 Small UA & Rural	GL: JARC FY12 Small UA & Rural. Various JARC projects in small urbanized areas and nonurbanized areas. Project is consistent with 40 CFR Part 93.126, 127, 128, Exempt Tables 2 & 3.	EXEMPT (40 CFR 93.126) - Operating assistance	2040
Regional/Multi- County	VAR130003	17-10-0027	MTC	GL: New Freedom FY12 Small UA & Rural	Regional: Various Cycle 7 (FY12) New Freedom projects in small urbanized and rural areas.	EXEMPT (40 CFR 93.126) - Operating assistance to transit agencies	2040
Regional/Multi- County	VAR130005	17-10-0027	MTC	GL: New Freedom FY12 Large UA	GL: New Freedom FY2012 Large UA. Various Cycle 5 (FY12) New Freedom projects in large urbanized areas	EXEMPT (40 CFR 93.126) - Operating assistance to transit agencies	2040
Regional/Multi- County	VAR150001	17-10-0027	MTC	GL: FTA 5311 Rural Area FY16	GL: FTA Section 5311 Rural Area Program, Non-ITS portion. Projects include capital and operating assistance. Projects consistent with 40 CFR Part 93.126 Exempt Table 2	EXEMPT (40 CFR 93.126) - Operating assistance to transit agencies	2040
Regional/Multi- County	VAR150002	17-10-0023	Caltrans	GL: Pavement Resurf and/or Rehab-Fed Discretionary	Regionwide: Projects are consistent with 40 CFR Part 93.126 Exempt Tables 2 categories - Pavement resurfacing and/or rehabilitation	EXEMPT (40 CFR 93.126) - Pavement resurfacing and/or rehabilitation	2040

County	TIP ID	RTP ID	Sponsor	Project Title	Project Descripion	Air Quality Descripion	Conformity Analysis Year
Regional/Multi- County	VAR150003	17-05-0001	Caltrans	GL: Bike and Ped Facilities - Fed Discretionary	Regionwide: Projects are consistent with 40 CFR Part 93.126 Exempt Tables 2 categories - Bicycle and pedestrian facilities (both motorized and Non-motorized)	EXEMPT (40 CFR 93.126) - Bicycle and pedestrian facilities	2040
Regional/Multi- County	VAR170001	17-06-0001	Caltrans	GL: Safety Improvements - SRTS	GL: Projects are consistent with 40 CFR Part 93.126 Exempt Tables 2 and Table 3 categories - Shoulder imprvmts, increasing sight dist, traffic control devices, signals, Pavement marking, Lighting	EXEMPT (40 CFR 93.126) - Bicycle and pedestrian facilities	2040
Regional/Multi- County	VAR170002	17-10-0025	Caltrans	GL: Highway Safety Improvement Program	GL: Safety Imprv - Highway Safety Improvement Program. Projects are consistent with 40 CFR Part 93.126 Exempt Tables 2 and Table 3 categories.	, , ,	2040
Regional/Multi- County	VAR170004	17-10-0025	Caltrans	GL: Pavement Resurfacing/Rehab SHS - Highway Maint	GL: Pavement Resurf/Rehab State Highway System - Highway Maintenance. Projects are consistent with 40 CFR Part 93.126 Exempt Tables 2 and Table 3 categories - Pavement resurfacing and/or	EXEMPT (40 CFR 93.126) - Pavement resurfacing and/or rehabilitation	2040
Regional/Multi- County	VAR170005	17-10-0013	Caltrans	GL: Safety Improvements - SHOPP Mobility Program	Regionwide: Various Locations: Projects are consistent with 40 CFR Part 93.126 Exempt Tables 2 and Table 3 categories	EXEMPT (40 CFR 93.126) - Traffic control devices and operating assistance other than signalization	2040
Regional/Multi- County	VAR170006	17-10-0025	Caltrans	GL: Pavement Resurf./Rehab - SHOPP Roadway Presv.	Regionwide: Various Locations: Projects consistent with 40CFR93.126 Exempt Tables 2 categories - Pavement resurfacing and/or rehabilitation, Emergency relief (23 U.S.C. 125), Widening narrow	EXEMPT (40 CFR 93.126) - Pavement resurfacing and/or rehabilitation	2040
Regional/Multi- County	VAR170007	17-10-0025	Caltrans	GL: Safety Imprv SHOPP Collision Reduction	Regionwide: Various Locations: Projects are consistent with 40 CFR Part 93.126 Exempt Tables 2 and Table 3 categories	EXEMPT (40 CFR 93.126) - Guardrails, median barriers, crash cushions	2040
Regional/Multi- County	VAR170008	17-10-0025	Caltrans	GL: Emergency Repair - SHOPP Emergency Response	Regionwide: Various Locations: Projects are consistent with 40 CFR Part 93.126 Exempt Tables 2 categories	EXEMPT (40 CFR 93.126) - Emergency relief (23 U.S.C. 125)	2040
Regional/Multi- County	VAR170009	17-10-0025	Caltrans	GL: Safety Improvements - SHOPP Mandates	Regionwide: Various Locations: Projects are consistent with 40 CFR Part 93.126 Exempt Tables 2 and Table 3 categories	EXEMPT (40 CFR 93.126) - Bicycle and pedestrian facilities	2040
Regional/Multi- County	VAR170010	17-10-0024	Caltrans	GL: Bridge Rehab and Reconstruction - SHOPP	Regionwide: Various Locations: Projects are consistent with 40 CFR Part 93.126 Exempt Tables 2 categories - Widening narrow pavements or reconstructing bridges (no additional travel lanes).	EXEMPT (40 CFR 93.126) - Widening narrow pavements or reconstructing bridges (no additional travel lanes)	2040
Regional/Multi- County	VAR170011	17-10-0025	Caltrans	GL: Shoulder Imprv - SHOPP Roadside Preservation	Regionwide: Various Locations: Projects are consistent with 40 CFR Part 93.126 Exempt Tables 2 categories - Fencing, Safety roadside rest areas	EXEMPT (40 CFR 93.126) - Plantings, landscaping, etc	2040
Regional/Multi- County	VAR170012	17-10-0024	Caltrans	GL: Bridge Rehab/Recon Local Hwy Bridge Program	GL: Local Bridge Rehab/Recon Local Highway Bridge Program(HBP) or Highway Bridge Replacement and Rehabilitation	EXEMPT (40 CFR 93.126) - Widening narrow pavements or reconstructing bridges (no additional travel lanes)	2040
Regional/Multi- County	VAR170014	17-10-0033	MTC	Bay Bridge Forward - Integrated Bridge Corridor	Alameda County: Deploy ITS that integrate with SFOBB toll bridge metering lights system and Smart I-80 to improve traffic flow and information dissemination for users of the I-80, I-580, and I-880 bridge	EXEMPT (40 CFR 93.126) - Traffic control devices and operating assistance other than signalization	2040
Regional/Multi- County	VAR170015	17-10-0025	Caltrans	GL: Pvmt Resurf/Rehab State Hwy Sys - SHOPP Minor	GL: Pavement Resurf/Rehab State Hwy System - SHOPP Minor. Projects are consistent with 40 CFR Part 93.126 Exempt Tables 2 and Table 3 categories	EXEMPT (40 CFR 93.126) - Pavement resurfacing and/or rehabilitation	2040
Regional/Multi- County	VAR170016	17-09-0001	Caltrans	GL: Recreational Trails Program	U	EXEMPT (40 CFR 93.126) - Bicycle and pedestrian facilities	2040
Regional/Multi- County	VAR170017	17-10-0025	Caltrans	GL: Railroad-Highway Crossing	GL: Railroad/Highway Crossings. Projects are consistent with 40 CFR 93.126 Exempt Tables 2 categories - Railroad/highway crossing	EXEMPT (40 CFR 93.126) - Railroad/highway crossing	2040
San Francisco	SF-030013	17-10-0026	SFMTA	SFMTA: Wayside Fare Collection Equipment	Muni: Replacement of life-expired fare collection equipment.	EXEMPT (40 CFR 93.126) - Purchase of operating equipment for vehicles (e.g., radios, fareboxes, lifts, etc.)	2040
San Francisco	SF-050014	17-05-0010	BART	BART/MUNI Direct Connection Platform	BART/MUNI: Powell Street Station: Provide a direct connection between BART & MUNI.	EXEMPT (40 CFR 93.126) - Bicycle and pedestrian facilities	2040

County	TIP ID	RTP ID	Sponsor	Project Title	Project Descripion	Air Quality Descripion	Conformity Analysis Year
San Francisco	SF-050024	17-10-0026	SFMTA	SFMTA:Train Control & Trolley Signal Rehab/Replace	SFMTA: Rehabilitate or replace elements of the Wayside/Central Train Control & trolley Signal Systems.	EXEMPT (40 CFR 93.126) - Rehabilitation or reconstruction of track structures, track, and trackbed in existing rights-of-way	2040
San Francisco	SF-050034	17-10-0026	SFMTA	Light Rail Vehicle Overhaul Program	Muni: Systematic overhaul of all light rail vehicles components in agency fleet.	EXEMPT (40 CFR 93.126) - Rehabilitation of transit vehicles	2040
San Francisco	SF-070009	17-05-0002	Port of SF	Embarcadero Corridor Transportation Improvements	San Francisco: Embarcadero corridor (China Basin & Fisherman''s Wharf); Improvements to transit services including signage, parking management strategies, bike/ped improvements & other outreach	EXEMPT (40 CFR 93.126) - Directional and informational signs	2040
San Francisco	SF-070027	17-05-0023	SF County TA	Yerba Buena Island (YBI) Ramp Improvements	San Francisco: On east side of the Yerba Buena Island Tunnel at SFOBB; Rehabilitate existing deficient bridges on the west side of the Island.	EXEMPT (40 CFR 93.127) - Interchange reconfiguration projects	2020
San Francisco	SF-070029	17-10-0017	ТВЈРА	Transbay Transit Center - TIFIA Loan Debt Service	San Francisco, Transbay Transit Center: TIFIA Loan debt service for Phase 1 & 2. Update annual debt service amounts based on TIFIA loan agreement.	EXEMPT (40 CFR 93.126) - Planning and technical studies	2040
San Francisco	SF-070030	17-05-0012	SFMTA	SFGO-Corridor Management	Focused on the US 101 /Van Ness and Market Street corridors; Install new communications network and advanced traffic signal control systems with elements citywide.	EXEMPT (40 CFR 93.128) - Traffic signal synchronization projects	2040
San Francisco	SF-070045	17-10-0026	SFMTA	SFMTA: Trolley Coach Replacement	SFMTA: Replace 60, 1994 60' articulated Trolley Coaches with either Motor Coaches or Trolley Coaches.	EXEMPT (40 CFR 93.126) - Purchase of new buses and rail cars to replace existing vehicles or for minor expansions of the fleet	2040
San Francisco	SF-090011	17-05-0028	SF County TA	Oakdale Caltrain Station	San Francisco: Oakdale near Palou: Planning, preliminary engineering, and environmental work for a new Caltrain station and transit service adjustments to serve station.	EXEMPT (40 CFR 93.126) - Planning activities conducted pursuant to titles 23 and 49 U.S.C	2040
San Francisco	SF-090031	17-10-0026	SFMTA	SF Muni - Preventive Maintenance	SF Muni - Preventive Maintenance	EXEMPT (40 CFR 93.126) - Purchase of new buses and rail cars to replace existing vehicles or for minor expansions of the fleet	2040
San Francisco	SF-090035	17-10-0026	SFMTA	SFMTA: Paratransit Vehicle Replacements	SFMTA: Paratransit service across San Francisco; preserve service and replace 67 paratransit vehicles	EXEMPT (40 CFR 93.126) - Purchase of new buses and rail cars to replace existing vehicles or for minor expansions of the fleet	2040
San Francisco	SF-110005	17-10-0022	SF DPW	Great Highway Restoration	San Francisco: Great Highway: From Sloat to Skyline Hwy: Ph 1. Restore and stabilize roadway, stop bluff slides, and protect infrastructure. Phase 2. Implement road diet by closing remaining SB lane and	EXEMPT (40 CFR 93.126) - Pavement resurfacing and/or rehabilitation	2040
San Francisco	SF-110010	17-10-0026	SFMTA	SFMTA Transportation Asset Management System	San Francisco: SFMTA wil implement an Enterprise Asset Management (EAM) system to inventory all of its major assets. By using an EAM system, SFMTA will be able to store data on age, condition, and	EXEMPT (40 CFR 93.126) - Planning and technical studies	2040
San Francisco	SF-110011	17-05-0002	SF County TA	Integrated Public-Private Partnership TDM Program	San Francisco: Implement pilot TDM strategies: (a) parking cashout programs and TDM related approaches, and (b) Muni Partners shuttle coordination and expansion. Includes program evaluation.	EXEMPT (40 CFR 93.126) - Continuation of ride- sharing and van-pooling promotion activities at current levels	2040
San Francisco	SF-110037	17-05-0002	SFMTA	Linked Priced Electric Bikesharing	In San Francisco and select Bay Area cities: Apply ITS technology and differential pricing with the colocation of shared electric bicycles within City CarShare's existing systems	EXEMPT (40 CFR 93.126) - Bicycle and pedestrian facilities	2040
San Francisco	SF-110044	17-05-0010	BART	Regional Real-Time Transit Information at BART	In downtown Oakland and downtown San Francisco: at six key intermodal BART stations: add additional real time transit information displays	EXEMPT (40 CFR 93.126) - Directional and informational signs	2040
San Francisco	SF-110050	17-10-0026	SFMTA	SFMTA: Replace 58 40' Neoplan Buses	SFMTA: Replace 58 40' Neoplan Buses originally in service in 2002 with 58 40' hybrid buses.	EXEMPT (40 CFR 93.126) - Purchase of new buses and rail cars to replace existing vehicles or for minor expansions of the fleet	2040
San Francisco	SF-110053	17-10-0026	WETA	WETA: Replace Ferry Vessels	WETA: Fund the replacement of all existing ferry vessels for WETA when the vessels reach the end of their useful life of 25 years.	EXEMPT (40 CFR 93.126) - Purchase of new buses and rail cars to replace existing vehicles or for minor expansions of the fleet	2040
San Francisco	SF-130003	17-05-0015	SFMTA	19th Ave. & Parkmerced M-Line Realignment Study	In San Francisco: Planning and conceptual design to extend light rail corridor into Parkmerced development project, add three new light rail stations and facilities. Add rail track and operator support	EXEMPT (40 CFR 93.126) - Planning and technical studies	2040

County	TIP ID	RTP ID	Sponsor	Project Title	Project Descripion	Air Quality Descripion	Conformity Analysis Year
San Francisco	SF-130008		SF County TA	•	I San Francisco: On US 101 from SF/SM County line to I-280 interchange and on I-280 from US 101 interchange to 6th Street offramp: Convert an existing mixed traffic lane and/or shoulder/excess ROW in	EXEMPT (40 CFR 93.126) - Planning and technical studies	2030
San Francisco	SF-130010	17-05-0030	SF County TA	Construct Treasure Island Bus Terminal Facility	San Francisco: Treasure Island: Construct Treasure Island Bus Terminal Facility	EXEMPT (40 CFR 93.127) - Bus terminals and transfer points	2030
San Francisco	SF-130014	17-05-0004	SF DPW	SF- Broadway Chinatown Complete Streets	In San Francisco: On Broadway between Columbus and the Broadway Tunnel; Design and construct a complete street project.	EXEMPT (40 CFR 93.126) - Bicycle and pedestrian facilities	2040
San Francisco	SF-130018	17-05-0003	SFDPH	SF SRTS Non-Infrastructure Program	In San Francisco: Countywide: Expansion of the existing San Francisco SRTS education and outreach program.	EXEMPT (40 CFR 93.126) - Grants for training and research programs	2040
San Francisco	SF-130020	17-10-0026	SFMTA	SFMTA: Purchase 60 foot expansion motor coaches	SFMTA: Purchase 35 60 foot expansion motor coaches	EXEMPT (40 CFR 93.126) - Purchase of new buses and rail cars to replace existing vehicles or for minor expansions of the fleet	2040
San Francisco	SF-130022	17-05-0001	SFMTA	Twin Peaks Connectivity Planning	San Francisco: on Twin Peaks: Develop a conceptual design that will improve access for people who walk or bicycle on Twin Peaks.	EXEMPT (40 CFR 93.126) - Planning and technical studies	2040
San Francisco	SF-150001	17-05-0003	SF DPW	John Yehall Chin Safe Routes to School	In San Francisco: 4 intersections near 350 Broadway Street: Construct curb extensions and a raised crosswalk.□	EXEMPT (40 CFR 93.126) - Bicycle and pedestrian facilities	2040
San Francisco	SF-150002	17-05-0003	SFMTA	San Francisco Safer Streets Campaign	San Francisco: Citywide: Provide high-visibility enforcement and education to reduce injuries and fatalities, caused by vehicles speeding, to people who walk and bicycle, and increase the number	EXEMPT (40 CFR 93.126) - Bicycle and pedestrian facilities	2040
San Francisco	SF-150003	17-05-0003	SFDPH	San Francisco Safe Routes to School (ATP)	of people  San Francisco: Citywide: Implement effective policy, education, enforcement and outreach strategies to increase walking, biking, transit, and carpooling for ALL students in school years 2015-17.	EXEMPT (40 CFR 93.126) - Grants for training and research programs	2040
San Francisco	SF-150004	17-05-0001	SFMTA	SFMTA Station-Area Ped and Bicycle Access Imp.	San Francisco: Citywide within fixed guideway station area radii (per FTA eligibility): Improvements to pedestrian and bicycle access to the transportation stop/station.	EXEMPT (40 CFR 93.126) - Bicycle and pedestrian facilities	2040
San Francisco	SF-150005	17-10-0026	SFMTA	SFMTA - Replacement of 40' Motor Coaches	SFMTA: 40' Neoplan Buses: Replace 40' Neoplan Buses originally in service in 2002 with (85) 40'hybrid buses.	EXEMPT (40 CFR 93.126) - Purchase of new buses and rail cars to replace existing vehicles or for minor expansions of the fleet	2040
San Francisco	SF-150006	17-10-0026	SFMTA	SFMTA Replacement of 60' Motor Coaches	SFMTA: 60' Neoplan Buses: Replace 98 60' Neoplan Buses diesel buses originally in service in 2002 with 98 60' hybrid buses.	EXEMPT (40 CFR 93.126) - Purchase of new buses and rail cars to replace existing vehicles or for minor expansions of the fleet	2040
San Francisco	SF-150007	17-10-0026	SFMTA	SFMTA Farebox Replacement	SFMTA: Systemwide: Refurbish or purchase existing fareboxes and necessary support equipment to improve reliability, functionality, and the overall customer experience.		2040
San Francisco	SF-150009	17-05-0001	SFMTA	San Francisco Citywide Bicycle Wayfinding	San Francisco: Citywide: Implement an effective bicycle wayfinding signage system throughout San Francisco. This system will increase ridership by improving both the comfort of riding and the ability to	EXEMPT (40 CFR 93.126) - Bicycle and pedestrian facilities	2040
San Francisco	SF-150011	17-05-0003	SFMTA	San Francisco Vision Zero Safety Investment	San Francisco: along the Van Ness Corridor: Implement pedestrian and safety improvements including pedestrian bulbouts, pedestrian scale lighting, pedestrian countdown signals, ADA curb ramps, and	EXEMPT (40 CFR 93.126) - Bicycle and pedestrian facilities	2040
San Francisco	SF-150012	17-05-0002	SF County TA	San Francisco Travel Smart Rewards Pilot Program	In San Francisco: Undertake a pilot program to mitigate congestion on BART by incentivizing riders to shift travel times	EXEMPT (40 CFR 93.126) - Grants for training and research programs	2040
San Francisco	SF-150013	17-05-0009	SF County TA	SB I-280 Off-Ramp at Ocean Ave Realignment	San Francisco: I-280/Ocean Avenue Interchange: Realign the southbound I-280 off-ramp to Ocean Avenue into a T intersection with a new signal on Ocean Avenue	EXEMPT (40 CFR 93.127) - Interchange reconfiguration projects	2040
				SFMTA 30' Motor Coach Mid- Life Overhaul	SFMTA: Approximately 86 hybrid coaches: Perform midlife overhauls	EXEMPT (40 CFR 93.126) - Rehabilitation of transit vehicles	2040
San Francisco	SF-150015	17-10-0026	SFMTA	SFMTA: Replacement of 40' Trolley Coaches	SFMTA: Replace approximately 21 40' ETI electric trolley buses originally in service in 2002 with 21 40' electric trolley buses.	EXEMPT (40 CFR 93.126) - Purchase of new buses and rail cars to replace existing vehicles or for minor expansions of the fleet	2040

County	TIP ID	RTP ID Sponsor	Project Title	Project Descripion	Air Quality Descripion	Conformity Analysis Year
San Francisco	SF-150016	17-05-0003 SF DPW	Lombard Street Vision Zero Project	In San Francisco: On Lombard/US-101 between Broderick St and Franklin St; Install curb extensions and other pedestrian safety and transit features. Project is phased.	EXEMPT (40 CFR 93.126) - Traffic control devices and operating assistance other than signalization	2040
San Francisco	SF-150017	17-05-0003 SFDPH	SF Safe Routes to School 2017- 2019	San Francisco: Citywide: Implement a pilot proposal that includes innovative educational, encouragement, and evaluation activities and deliverables to increase safe walking and biking by schoolchildren	EXEMPT (40 CFR 93.126) - Grants for training and research programs	2040
San Francisco	SF-170002	17-10-0023 MTC	Regional Planning Activities and PPM - SF County	San Francisco: Regional Planning Activities and Planning, Programming and Monitoring (PPM)	EXEMPT (40 CFR 93.126) - Planning activities conducted pursuant to titles 23 and 49 U.S.C	2040
San Francisco	SF-170003	17-10-0033 MTC	Bay Bridge Forward- Sterling/Bryant St Managed Lane	Sterling/Bryant St. and Regionwide: Pilot Vehicle Occupancy Detection (VOD) technology and increased CHP enforcement at Sterling and other pilot sites, support planned HOV lanes to bridge; convert HOV	EXEMPT (40 CFR 93.126) - Traffic control devices and operating assistance other than signalization	2040
San Francisco	SF-170004	17-10-0026 SFMTA	SFMTA: Replacement of 40' Trolley Coaches	SFMTA: Purchase 40' replacement trolley coaches for the existing aging coaches.	EXEMPT (40 CFR 93.126) - Purchase of new buses and rail cars to replace existing vehicles or for minor expansions of the fleet	2040
San Francisco	SF-170005	17-10-0026 SFMTA	SFMTA: Replacement of 60' Trolley Coaches	SFMTA: Purchase 60' replacement trolley coaches for the existing aging coaches.	EXEMPT (40 CFR 93.126) - Purchase of new buses and rail cars to replace existing vehicles or for minor expansions of the fleet	2040
San Francisco	SF-170006	17-05-0001 SFMTA	SFMTA: Station-area Ped and Bike Access Improvemnt	San Francisco: Citywide: Reconfigure station areas to provide pedestrians and bicyclists more space to improve access	EXEMPT (40 CFR 93.126) - Bicycle and pedestrian facilities	2040
San Francisco	SF-95037B	17-10-0026 SFMTA	SF Muni Rail Replacement Program	SFMTA: Systemwide - Phased design and replacement of trackway and related systems serving light rail and cable car lines.	EXEMPT (40 CFR 93.126) - Rehabilitation or reconstruction of track structures, track, and trackbed in existing rights-of-way	2040
San Francisco	SF-970073	17-10-0026 SFMTA	SFMTA: Cable Car Vehicle Renovation Program	San Francisco: Rehabilitate up to four Cable Car vehicles in one year - two undergoing reconstruction, one in major overhaul, and one in minor overhaul.	EXEMPT (40 CFR 93.126) - Rehabilitation of transit vehicles	2040
San Francisco	SF-970170	17-10-0026 SFMTA	SFMTA: Trolley Overhead Recon. Program	San Francisco: LRT: Phased design and replacement of the overhead wires and related traction power system serving light rail and trolley coach lines.	EXEMPT (40 CFR 93.126) - Reconstruction or renovation of transit buildings and structures (e.g., rail or bus buildings, storage and maintenance facilities, stations, terminals, and ancillary structures)	2040
San Francisco	SF-990003	17-10-0026 SFMTA	Global Positioning System	Muni: Global Positioning System, Central Control, and Radio system replacement project.	EXEMPT (40 CFR 93.126) - Construction or renovation of power, signal, and communications systems	2040
San Francisco	SF-990022	17-05-0002 SFMTA	SFMTA: ADA Paratransit operating support	Muni: ADA Paratransit Operating Subsidy.; provides funding for increased van/taxi services to people with disabilities who are prevented from using Muni's fixed route services.	EXEMPT (40 CFR 93.126) - Operating assistance to transit agencies	2040
San Francisco	SF-99T002	17-10-0026 SFMTA	Cable Car Traction Power & Guideway Rehab	SFMTA: Cable Car Traction Power and Guideway Rehab; Repair various guideway and infrastructure & make improvements to the cable car system.	EXEMPT (40 CFR 93.126) - Rehabilitation or reconstruction of track structures, track, and trackbed in existing rights-of-way	2040
San Mateo	SF-010028	17-10-0008 Caltrain	Caltrain Electrification	Caltrain: From San Francisco to Gilroy: Electrification of the caltrain corridor from San Francisco to Tamien, including caternary poles, wires, power supply, track and signals, and Electric Multiple Units	EXEMPT (40 CFR 93.126) - Construction or renovation of power, signal, and communications systems	2030
San Mateo	SM-010002	17-06-0033 Half Moon Bay	SR 92 Shoulder Widening & Curve Correction	Half Moon Bay: Rte 92 btw eastern city limits and Pilarcitos Creek; Widen shoulders, straighten curves and improve vertical sight distances. No additional travel lanes.	EXEMPT (40 CFR 93.126) - Shoulder improvements	2030
San Mateo	SM-010047	17-06-0014 Menlo Park	US 101 / Willow Road Interchange Reconstruction	Menlo Park: US 101 at Willow Road Interchange; Reconstruct and reconfigure interchange (No additional travel lanes).	EXEMPT (40 CFR 93.127) - Changes in vertical and horizontal alignment	2020
San Mateo	SM-010054	17-10-0026 Caltrain	San Mateo Bridges Replacement		EXEMPT (40 CFR 93.126) - Railroad/highway crossing	2040
San Mateo	SM-030023	17-10-0026 SamTrans	SAMTRANS: Preventive Maintenance	SamTrans: Preventative maintenance program for agency fleet.	EXEMPT (40 CFR 93.126) - Rehabilitation of transit vehicles	2040

County	TIP ID	RTP ID	Sponsor	Project Title	Project Descripion	Air Quality Descripion	Conformity Analysis Year
San Mateo	SM-03006B	17-10-0026		Caltrain: Systemwide Track Rehab & Related Struct.	Caltrain: Systemwide: Rehabilitate and replace existing track, track structures and related civil infrastructure	EXEMPT (40 CFR 93.126) - Rehabilitation or reconstruction of track structures, track, and trackbed in existing rights-of-way	2040
San Mateo	SM-050005	17-10-0026	BART	BART: Preventive Maintenance	BART: Systemwide; Preventive Maintenance	EXEMPT (40 CFR 93.126) - Rehabilitation of transit vehicles	2040
San Mateo	SM-050040	17-10-0027	Caltrain	Caltrain: ADA Operating Set- aside	Caltrain: ADA Paratransit Operating assistance set-aside	EXEMPT (40 CFR 93.126) - Operating assistance to transit agencies	2040
San Mateo	SM-050051	17-06-0003	SamTrans	SR 82 - El Camino Real Grand Boulevard Initiative	El Camino Real Corridor: Ped. & transit facility enhancements, streetscape improvements including medians, wider sidewalks, bike routes & improved linkages to transit hubs & downtown.	EXEMPT (40 CFR 93.126) - Bicycle and pedestrian facilities	2040
San Mateo	SM-050053	17-06-0001	Millbrae	US 101 Millbrae Ave Bike/Ped Bridge	Millbrae: Across US 101 north of and adjacent to the existing Millbrae Avenue bridge; Construct a new 10-ft wide Class 1 mixed-use bike/ped overcrossing.	EXEMPT (40 CFR 93.126) - Bicycle and pedestrian facilities	2040
San Mateo	SM-070002	17-06-0006	CCAG	San Mateo Countywide ITS Improvements	San Mateo County: County-wide; ITS improvements at various locations in San Mateo County.	EXEMPT (40 CFR 93.126) - Traffic control devices and operating assistance other than signalization	2040
San Mateo	SM-070004	17-06-0003	East Palo Alto	Bay Rd Bicycle/Ped Improvements Phase II & III	E. Palo Alto: On Bay Rd btw Clarke/Illinois & Tara Rd (Ph II) & btw Tara Rd & Bay Trail (Ph. III);Improvements including resurface, streetscape, bike lanes, & other improvements.HPP #706 (remainder	EXEMPT (40 CFR 93.126) - Pavement resurfacing and/or rehabilitation	2040
San Mateo	SM-070006	17-06-0005	East Palo Alto	US 101 University Ave Interchange Improvements	E. Palo Alto: On University Ave across US 101 btw Woodland Ave and Donahoe St; Construct Bike Lane, modify NB and SB off-ramps and intersections with overcrossing with no new lanes for off-ramps. HPP	EXEMPT (40 CFR 93.126) - Bicycle and pedestrian facilities	2040
San Mateo	SM-070029	17-06-0016	CCAG	Dumbarton Bridge to US101 Connection Study	East Palo Alto: Dumbarton Bridge at US 101; Study of various connections between the Dumbarton Bridge and Highway 101. SAFETEA Earmark HPP #3062 (\$400K)	EXEMPT (40 CFR 93.126) - Planning and technical studies	2040
San Mateo	SM-070049	17-10-0026	SamTrans	Facility/Equipment Rehabilitation/Replacement	SAMTRANS: Operating/maintenance facility/equip rehabilitation/replacement, including the provision of facility improvements for admin, maintenance, and operations at the Central Administrative facility,	EXEMPT (40 CFR 93.126) - Purchase of operating equipment for vehicles (e.g., radios, fareboxes, lifts, etc.)	2040
San Mateo	SM-110012	17-06-0003	San Bruno	San Bruno Transit Corridor Pedestrian Imps	San Bruno: El Camino Real from San Bruno Avenue to Sneath Lane, San Bruno Avenue from El Camino Real to Huntington Avenue and Huntington Avenue from San Bruno Avenue to Sneath Lane. Streetscape	EXEMPT (40 CFR 93.126) - Bicycle and pedestrian facilities	2040
San Mateo	SM-110022	17-06-0002	CCAG	San Mateo County SR2S Program	San Mateo County: Countywide: Provide modularized safe routes to school programs and projects that focuses on education, encouragement, evaluation and enforcement components to all interested	EXEMPT (40 CFR 93.126) - Grants for training and research programs	2040
San Mateo	SM-110047	17-06-0019	Caltrans	SR92/El Camino Real (SR82) Ramp Modifications	San Mateo: At the SR92/El Camino Real (SR82) interchange: Modify existing on/off rampsto improve the ingress and egress of the interchange.	EXEMPT (40 CFR 93.127) - Interchange reconfiguration projects	2020
San Mateo	SM-110054	17-10-0026	SamTrans	Reconfiguration of San Carlos Transit Center	<u> </u>	EXEMPT (40 CFR 93.126) - Reconstruction or renovation of transit buildings and structures (e.g., rail or bus buildings, storage and maintenance facilities, stations, terminals, and ancillary structures)	2040
San Mateo	SM-110062	17-10-0026	SamTrans	Samtrans - Replace 62 1998 Gillig Buses	Samtrans: Replace 62-40' 1998 Gillig Buses, which have exceeded their useful life.	EXEMPT (40 CFR 93.126) - Purchase of new buses and rail cars to replace existing vehicles or for minor expansions of the fleet	2040
San Mateo	SM-110064	17-06-0001	San Mateo	North Central Pedestrian Improvement Program	North Central San Mateo: Various locations south of Cypress Avenue: pedestrian infrastructure improvements including new curb ramps, crosswalks, curb extensions, lighting, and advanced stop bars	EXEMPT (40 CFR 93.126) - Bicycle and pedestrian	2040
San Mateo	SM-110065	17-06-0005	Redwood City	Middlefield Rd and Woodside Ro Intersection Improv	In Redwood City: At the intersection of Middlefield Rd and Woodside Rd; modify intersection to provide pedestrian facilities.	EXEMPT (40 CFR 93.127) - Intersection channelization projects	2040

County	TIP ID	RTP ID	Sponsor	Project Title	Project Descripion	Air Quality Descripion	Conformity Analysis Year
San Mateo	SM-110067	17-10-0021	CCAG	Local PDA Planning - San Mateo	San Mateo County Various Agencies: Planning assistance to local jurisdictions to support transportation investments and improve their performance in Priority Development Areas (PDAs), focused on	EXEMPT (40 CFR 93.126) - Planning and technical studies	2040
San Mateo	SM-110068	17-10-0026	SamTrans	SAMTRANS: Replacement of Articulated Bus Fleet	SAMTRANS: 60' articulated buses: Replace up to 55 2002 60' NABI diesel articulated buses that have exceeded their useful life.	EXEMPT (40 CFR 93.126) - Purchase of new buses and rail cars to replace existing vehicles or for minor expansions of the fleet	2040
San Mateo	SM-130002	17-10-0024	Redwood City	Redwood City Various Streets Overlay	Redwood City: On Whipple Ave from Upland Rd to El Camino Real, Whipple Ave from US101 to Veterans Blvd, and Veterans Blvd from US101 to Whipple Ave: Rehabilitate the roadway, add new striping, and	,	2040
San Mateo	SM-130003	17-06-0001	SSF	SSF Citywide Sidewalk Gap Closure Project	South San Francisco: Various Streets: closes gaps in the existing pedestrian infrastructure	EXEMPT (40 CFR 93.126) - Bicycle and pedestrian facilities	2040
San Mateo	SM-130004	17-10-0024	San Mateo	<u> </u>	In the City of San Mateo: Monte Diablo Avenue from N Quebec St to N Kingston St.: Rehabilitation of local streets and roads and addition of ADA compliant curb ramps, bicycle improvements and pedestrian	EXEMPT (40 CFR 93.126) - Pavement resurfacing and/or rehabilitation	2040
San Mateo	SM-130008	17-06-0001	Menlo Park	Menlo Park-Various Streets Bike /Ped Improvements	Menlo Park: Various locations: Implement bicycle and pedestrian safety improvements	EXEMPT (40 CFR 93.126) - Bicycle and pedestrian facilities	2040
San Mateo	SM-130009	17-06-0003	Millbrae	Millbrae Various Streets and Roads Preservation	Millbrae: Various Locations: Rehabilitate and replace pavement and miscellaneous concrete improvements including installing wheel chair curb ramps.	EXEMPT (40 CFR 93.126) - Pavement resurfacing and/or rehabilitation	2040
San Mateo	SM-130011	17-06-0001	Daly City	John Daly Boulevard Bicycle /Ped Improvements	Daly City: On John Daly Blvd between Top of the Hill - Mission Street transit hub and the Daly City BART Station at Delong Street and Los Banos Ave: Implement bike/ped improvements	EXEMPT (40 CFR 93.126) - Bicycle and pedestrian facilities	2040
San Mateo	SM-130012	17-06-0003	San Carlos	San Carlos Streetscape and Ped Improvments	San Carlos: Around the intersection of El Camino Real and Arroyo Ave: Grand Boulevard Initiatives (GBI), implement bike/ped improvements and bus pad and add pedestrian activation to a mid-block signal	EXEMPT (40 CFR 93.126) - Bicycle and pedestrian facilities	2040
San Mateo	SM-130013	17-06-0003	SSF	SSF Grand Blvd Project: Chestnut to Arroyo	South San Francisco: El Camino Real between Chestnut Ave/Westborough Blvd to Arroyo Ave: Design and construct improved pedestrian crossings with corner bulbouts, median refuges, expanded bus stop	EXEMPT (40 CFR 93.126) - Bicycle and pedestrian facilities	2040
San Mateo	SM-130015	17-06-0001	San Mateo Co	Semicircular Rd Bicycle / Ped Access Improvements	San Mateo County: On Semicircular Road between Middlefield Road and 5th Avenue; Replace existing sidewalk with ADA compliant sidewalk and install sharrows and school crossing signs; four nearby	EXEMPT (40 CFR 93.126) - Bicycle and pedestrian facilities	2040
San Mateo	SM-130016	17-06-0003	Pacifica	Palmetto Avenue Streetscape	· · · · · · · · · · · · · · · · · · ·	EXEMPT (40 CFR 93.126) - Bicycle and pedestrian facilities	2040
San Mateo	SM-130017	17-06-0001	Belmont	Ralston Avenue Pedestrian Route Improvements	Belmont: Ralston Ave. between South Rd. and Chula Vista Ave. (near Notre Dame de Namur University): Install pedestrian improvements	EXEMPT (40 CFR 93.126) - Bicycle and pedestrian facilities	2040
San Mateo	SM-130018	17-06-0001	Belmont	Old County Road Bicycle/Pedestrian Improvements	Belmont: Old County Road from Ralston Ave to the Belmont/San Carlos City Limits: Implement bike and pedestrian route improvements	EXEMPT (40 CFR 93.126) - Bicycle and pedestrian facilities	2040
San Mateo	SM-130019	17-06-0001	San Bruno	San Bruno Ave Street Medians Improvements	San Bruno: San Bruno Ave from Elm Ave to I-280: Implement pedestrian improvement including curb ramps, speed radar display signs, demolish existing landscape and replace and replace existing spray	EXEMPT (40 CFR 93.126) - Bicycle and pedestrian facilities	2040
San Mateo	SM-130020	17-06-0001	San Mateo	San Mateo Citywide Crosswalk Improvements	City of San Mateo: Various locations citywide: Install new high visibility crosswalks or upgrade existing crosswalks	EXEMPT (40 CFR 93.126) - Bicycle and pedestrian facilities	2040
San Mateo	SM-130022	17-06-0003	Redwood City	Middlefield Road Bicycle / Ped Improvements	In Redwood City: on Middlefield Road between Main Street and MacArthur Avenue; Modify roadway and utilities as needed to widen sidewalks and improve bike and pedestrian amenities. No vehicle travel	EXEMPT (40 CFR 93.126) - Bicycle and pedestrian	2040
San Mateo	SM-130023	17-06-0006	Menlo Park	Menlo Park - Willow Rd Traffic Signal Modification	In Menlo Park: On Willow Road between Middlefield Road and Hamilton Avenue, modification of 9 traffic signals.	EXEMPT (40 CFR 93.128) - Traffic signal synchronization projects	2040

County	TIP ID	RTP ID	Sponsor	Project Title	Project Descripion	Air Quality Descripion	Conformity Analysis Year
San Mateo	SM-130025	17-10-0027	·	SamTrans Service Plan (SSP)	SamTrans: System-wide: Offset a reduction in price for the Day Pass by \$1.00 and install new signage for new and modified bus routes	EXEMPT (40 CFR 93.126) - Operating assistance to transit agencies	2040
San Mateo	SM-130026	17-10-0026	Caltrain	Caltrain Control Point Installation	Caltrain mainline: In San Carlos: Install a new control point (rail crossover)	EXEMPT (40 CFR 93.126) - Rehabilitation or reconstruction of track structures, track, and trackbed in existing rights-of-way	2040
San Mateo	SM-130027	17-10-0026	Caltrain	Caltrain Off-peak Marketing Campaign	Caltrain: Systemwide: Undertake a marketing campaign targeting off-peak ridership	EXEMPT (40 CFR 93.126) - Planning and technical studies	2040
San Mateo	SM-130028	17-06-0001	East Palo Alto	US-101 Pedestrian/Bicycle Overcrossing	East Palo Alto: Between Clarke Avenue and Newell Road: Install a Pedestrian/Bicycle Overcrossing of US-101 to connect the west-side with the east-side of East Palo Alto for safe pedestrian/bicycle access.	EXEMPT (40 CFR 93.126) - Bicycle and pedestrian facilities	2040
San Mateo	SM-130029	17-06-0002	BART	Daly City BART Station Intermodal Improvements	Daly City: At Daly City BART Station: Improve transit operations; pedestrian & bicycle access; and safety & patron experience	EXEMPT (40 CFR 93.127) - Bus terminals and transfer points	2040
San Mateo	SM-130030	17-06-0003	SSF	SSF Grand Blvd Project: Kaiser Way to McLellan	South San Francisco: Along El Camino Real between Kaiser Way and McLellan Drive: Implement bike and pedestrian enhancements, street trees, rain gardens and median landscaping as well as	EXEMPT (40 CFR 93.126) - Bicycle and pedestrian facilities	2040
San Mateo	SM-130031	17-06-0001	SF City/County	Southern Skyline Blvd. Ridge Trail Extension	San Mateo County: On the east side of SR-35 "Upper Skyline Blvd" between the intersection of Hwy 92 and Hwy 35 southward approximately 6 miles to the SFPUC Peninsula Watershed: Construct Southern	EXEMPT (40 CFR 93.126) - Bicycle and pedestrian facilities	2040
San Mateo	SM-130032	17-06-0001	San Mateo Co	Midcoast Multi-Modal Trail	San Mateo County: On Highway 1 from Alto Avenue in Miramar to Coronado Street in El Granada: Construct 3,750 feet of multi-use trail	EXEMPT (40 CFR 93.126) - Bicycle and pedestrian facilities	2040
San Mateo	SM-150001	17-10-0021	Millbrae	Millbrae Priority Development Area Specific Plan	Millbrae: PDAs Citywide: Update the current Millbrae Transit Station Area PDA and expand PDA to also include El Camino Real Corridor.	n EXEMPT (40 CFR 93.126) - Planning and technical studies	2040
San Mateo	SM-150002	17-06-0002	San Mateo	City of San Mateo SR2S Program	City of San Mateo: Within a 0.1 to 0.5 mile radius around each of the 15 elementary and middle schools in the City: Develop and Implement a Safe Routes to School Program	EXEMPT (40 CFR 93.126) - Bicycle and pedestrian facilities	2040
San Mateo	SM-150003	17-10-0021	Redwood City	Redwood City Dwntwn Transit Area Impvmts-Streetcar	In Redwood City: Downtown: Planning study of Sequoia Station and streetcar feasibility	EXEMPT (40 CFR 93.126) - Planning and technical studies	2040
San Mateo	SM-150004	17-10-0021	Belmont	Belmont Village Specific/Implementation Plan	Belmont: Belmont Village PDA: Development of an Implementation Plan	EXEMPT (40 CFR 93.126) - Planning and technical studies	2040
San Mateo	SM-150005	17-10-0026	SamTrans	SAMTRANS: Replacement of 2003 Gillig Buses	SAMTRANS: 40' Gillig buses: Replacement of 60 2003 40' Gillig Buses that have reached the end of their useful life.	EXEMPT (40 CFR 93.126) - Purchase of new buses and rail cars to replace existing vehicles or for minor expansions of the fleet	2040
San Mateo	SM-150006	17-10-0015	San Mateo	City of San Mateo Car Sharing Program	City of San Mateo: Citywide: Expansion of car sharing services in the City of San Mateo	EXEMPT (40 CFR 93.126) - Continuation of ride- sharing and van-pooling promotion activities at current levels	2040
San Mateo	SM-150007	17-10-0026	Caltrain	Map Based Real-Time Train Display for Caltrain.com	Caltrain: Provide map based real-time displays for customers on caltrain.com, and provide open-data for third-party developers.	EXEMPT (40 CFR 93.126) - Planning and technical studies	2040
San Mateo	SM-150008	17-10-0026	SamTrans	SamTrans - Replacement of Non Rev Vehicles	- SamTrans: Non-revenue vehicles: Replace (15) non-revenue service support vehicles	EXEMPT (40 CFR 93.126) - Purchase of support vehicles	2040
San Mateo	SM-150009	17-06-0001	San Carlos	US 101 Holly Pedestrian/Bicycle Overcrossing			2040
San Mateo	SM-150010	17-10-0026	SamTrans	SamTrans - Replacement of Cutaway Buses	SamTrans: Readi-Wheels Paratransit service: Purchase replacement cutaway buses	EXEMPT (40 CFR 93.126) - Purchase of new buses and rail cars to replace existing vehicles or for minor expansions of the fleet	2040
San Mateo	SM-150011	17-10-0026	SamTrans	SamTrans - Purchase of Replacement Minivans	SamTrans: Purchase ten new replacement minivans used for ADA Paratransit service	EXEMPT (40 CFR 93.126) - Purchase of new buses and rail cars to replace existing vehicles or for minor expansions of the fleet	2040

County	TIP ID	RTP ID	Sponsor	Project Title	Project Descripion	Air Quality Descripion	Conformity Analysis Year
San Mateo	SM-150012	17-06-0001	Daly City	Daly City Central Corridor Bike/Ped Safety Imprmnt	In Daly City: On Junipero Serra Blvd and Eastmoor Ave/San Pedro Rd/E Market St/Guad Cyn Pkwy: Install bike and ped improvements; In Daly City/Uninc San Mateo County: On west side of Mission St/El		2040
San Mateo	SM-150013	17-06-0002	San Mateo Co	RWC 2020 Sustainable Transportation Encouragement	San Mateo County: In and around Redwood City: Safe Routes to School walk and bike audits, encouragement and education programs and community-wide transportation mode share change evaluation.	EXEMPT (40 CFR 93.126) - Grants for training and research programs	2040
San Mateo	SM-150014	17-06-0002	San Mateo County	Safe Routes to School for Health and Wellness	San Mateo County: Countywide: Implement a non-infrastructure educational program to increase the number of children who bike and walk to school with a focus on long term sustainability. Other State	EXEMPT (40 CFR 93.126) - Grants for training and research programs	2040
San Mateo	SM-150015	17-06-0001	SSF	SSF Linden/Spruce Ave Traffic Calming Improvements	In South San Francisco: On Linden Avenue from California Ave to Miller Avenue and on Spruce Ave from Maple Ave to Lux Ave: install pedestrian/bicycling safety improvements including a class 3 bikeway.	EXEMPT (40 CFR 93.126) - Bicycle and pedestrian facilities	2040
San Mateo	SM-150016	17-10-0015	San Mateo	San Mateo Downtown Parking Tech Implementation	In San Mateo: Various Locations Downtown: Replace existing parking meters, and pay stations and install parking availability signs at City facilities.	EXEMPT (40 CFR 93.126) - Directional and informational signs	2040
San Mateo	SM-170001	17-06-0005	San Mateo Co	Hwy 1 Congestion throughput and safety improvement	In San Mateo County along 7 miles of Highway 1 between Pacifica in the north and Half Moon Bay in the south; Install raised medians, left turn lanes, acceleration lanes, and pedestrian crossings.	EXEMPT (40 CFR 93.127) - Intersection channelization projects	2040
San Mateo	SM-170002	17-10-0023	MTC	Regional Planning Activities and PPM - San Mateo	San Mateo: Regional Planning Activities and Planning, Programming and Monitoring (PPM)	EXEMPT (40 CFR 93.126) - Planning activities conducted pursuant to titles 23 and 49 U.S.C	2040
San Mateo	SM-170005	17-10-0026	Caltrain	South San Francisco Caltrain Station Improvements	South San Francisco: SSF Caltrain Station: Demolish and reconstruct the existing station with a new ADA compliant station that meets current Caltrain standards	EXEMPT (40 CFR 93.126) - Reconstruction or renovation of transit buildings and structures (e.g., rail or bus buildings, storage and maintenance facilities, stations, terminals, and ancillary structures)	2040
San Mateo	SM-170006	17-06-0001	San Mateo	East Hillsdale Boulevard Ped/Bike Overcrossing	City of San Mateo: Over US 101 at the US 101/Hillsdale Boulevard Interchange: Construct pedestrian and bicycle overcrossing	EXEMPT (40 CFR 93.126) - Bicycle and pedestrian facilities	2040
San Mateo	SM-170008	17-06-0029	SamTrans	El Camino Real Traffic Signal Priority Project	San Mateo County: On El Camino Real (State Route 82) from the Palo Alto Caltrain Station to the Daly City BART Station: Install Traffic Signal Priority system	EXEMPT (40 CFR 93.126) - Traffic control devices and operating assistance other than signalization	2040
San Mateo	SM-990026	17-10-0027	SamTrans	SAMTRANS: ADA Paratransit Operating Subsidy	SamTrans: ADA Paratransit Operating Subsidy.	EXEMPT (40 CFR 93.126) - Operating assistance to transit agencies	2040
Santa Clara	SCL010019	17-10-0025	VTA	I-880 Coleman Avenue I/C Reconfiguration	In San Jose: I-880@Coleman; Reconst. Coleman Ave. bridge & realign, reconst. all ramps accessing I-880; add new direct connector ramp to SB I-880 from Airport & Newhall plus landscaping (Garvee	EXEMPT (40 CFR 93.127) - Changes in vertical and horizontal alignment	2040
Santa Clara	SCL050001	17-10-0026	VTA	VTA: Standard & Small Bus Replacement	VTA: Standard and Small Bus Replacement	EXEMPT (40 CFR 93.126) - Purchase of new buses and rail cars to replace existing vehicles or for minor expansions of the fleet	2040
Santa Clara	SCL050002	17-10-0026	VTA	VTA: Rail Replacement Program	VTA: Throughout the Light Rail system: Replace rails (no rail expansion).	EXEMPT (40 CFR 93.126) - Rehabilitation or reconstruction of track structures, track, and trackbed in existing rights-of-way	2040
Santa Clara	SCL050046	17-10-0027	VTA	VTA: ADA Operating Set Aside	VTA: ADA operating assistance set aside.	EXEMPT (40 CFR 93.126) - Operating assistance to transit agencies	2040
Santa Clara	SCL050049	17-10-0026	VTA	VTA: Rail Substation Rehab/Replacement	VTA: Guadalupe Light Rail Corridor; Rehabilitate electrical elements (such as disconnect switches, DC breakers, etc.) of traction power substations.	EXEMPT (40 CFR 93.126) - Construction or renovation of power, signal, and communications systems	2040
Santa Clara	SCL050082	17-07-0001	San Jose	Bay Trail Reach 9 & 9B	In San Jose: Near Gold Street to the existing San Tomas Aquino Creek Trail; Design and construct 1.2 miles of commuter/transportation trail, pedestrian bridge, and underpasses with safety and	EXEMPT (40 CFR 93.126) - Bicycle and pedestrian facilities	2040

County	TIP ID	RTP ID	Sponsor	Project Title	Project Descripion	Air Quality Descripion	Conformity Analysis Year
Santa Clara	SCL050083	17-07-0001		Coyote Creek Trail (Hwy 237-	In San Jose: from Highway 237 to Story Road; Master plan entire	EXEMPT (40 CFR 93.126) - Bicycle and pedestrian	
Santa Clara	SCL090002	17-10-0025	Santa Clara Co	Story Rd) San Tomas Expressway Box Culvert Rehabilitation	system, design and construction of the trail.  In Santa Clara: Design, environmental clearance, and construction for rehabilitating the box culvert under San Tomas Expressway.	facilities  EXEMPT (40 CFR 93.126) - Widening narrow pavements or reconstructing bridges (no additional travel lanes)	2040
Santa Clara	SCL090004	17-07-0001	San Jose	Almaden Ave & Vine St Safety Improvements	San Jose: Almaden Ave and Vine St: Construct pedestrian safety improvements.	EXEMPT (40 CFR 93.126) - Bicycle and pedestrian facilities	2040
Santa Clara	SCL090031	17-07-0001	VTA	Santa Clara Caltrain Station Bike/Ped Tunnel	In Santa Clara: extend a grade-separated pedestrian tunnel at the Santa Clara Caltrain station.	EXEMPT (40 CFR 93.126) - Bicycle and pedestrian facilities	2040
Santa Clara	SCL090041	17-10-0026	VTA	VTA: Photovoltaic Solar Panel Alternative Energy	VTA: On the Berryessa BART Station: parking structure: Install photovoltaic solar panels	EXEMPT (40 CFR 93.126) - Construction or renovation of power, signal, and communications systems	2040
Santa Clara	SCL090044	17-10-0026	VTA	VTA: TP OCS Rehab & Replacement	VTA: Rehabilitate and replace overhead catenary system (OCS) and associated components	EXEMPT (40 CFR 93.126) - Construction or renovation of power, signal, and communications systems	2040
Santa Clara	SCL110029	17-07-0001	San Jose	San Jose: Los Gatos Creek Reach 5 Underpass	In San Jose: Los Gatos Creek Trail between Auzerais Ave and Montgomery/Bird Ave. Construct Los Gatos Creek Trail (Reach 5b/c).	EXEMPT (40 CFR 93.126) - Bicycle and pedestrian facilities	2040
Santa Clara	SCL110032	17-07-0001	Gilroy	Gilroy New Ronan Channel and Lions Creek Trails	In City of Gilroy: On Ronan channel levee from Sixth St to Leavesley Rd and Lions Creek levee from Kern to Tapestry Dr. build bicycle pedestrian trails.	EXEMPT (40 CFR 93.126) - Bicycle and pedestrian facilities	2040
Santa Clara	SCL110099	17-10-0026	VTA	VTA: Light Rail Bridge and Structure - SG Repair	VTA: Various Locations: Light rail bridge and structure defect investigation and repair. Stabilization measures to address Hamilton structure settlement.	EXEMPT (40 CFR 93.126) - Rehabilitation or reconstruction of track structures, track, and trackbed in existing rights-of-way	2040
Santa Clara	SCL110100	17-10-0026	VTA	VTA: Kinkisharyo LRV Overhaul Program	VTA: Scheduled overhaul of Kinkisharyo Light Rail Vehicles.	EXEMPT (40 CFR 93.126) - Rehabilitation of transit vehicles	2040
Santa Clara	SCL110104	17-10-0026	VTA	VTA: Light Rail Track Crossovers and Switches	VTA: In the light rail system: Add light rail crossovers and switches to priority areas where crossovers are not currently available to enhance operational flexibility.	EXEMPT (40 CFR 93.126) - Rehabilitation or reconstruction of track structures, track, and trackbed in existing rights-of-way	2040
Santa Clara	SCL110107	17-10-0022	San Jose	San Jose: Road Rehab and Ped. Facilities	In San Jose, On various streets, Rehabilitate roadway and construct pedestrian facilities.		2040
Santa Clara	SCL110108	17-10-0024	Santa Clara Co	Isabel Bridge Replacement (37C0089)	In Santa Clara County: Isabel Bridge (Bridge No. 37C0089) on San Antonio Valley Road, 8.3 miles east of Kincaid Rd: Replace existing one lane bridge with a two-lane bridge	EXEMPT (40 CFR 93.126) - Projects that correct,	2040
Santa Clara	SCL110121	17-07-0001	Santa Clara Co	East San Jose Pedestrian Improvements	East San Jose: Various Roads: Fill in sidewalk gaps and provide ADA enhancements within existing rights-of-way	EXEMPT (40 CFR 93.126) - Bicycle and pedestrian facilities	2040
Santa Clara	SCL110125	17-10-0021	VTA	Local PDA Planning - Santa Clara	Santa Clara County Various Agencies: Planning assistance pass through to local jurisdictions to support transportation investments and improve their performance in Priority Development Areas (PDAs).	EXEMPT (40 CFR 93.126) - Planning activities conducted pursuant to titles 23 and 49 U.S.C	2040
Santa Clara	SCL130004	17-07-0003	San Jose	San Jose - Meridian Bike/Ped Improvements	San Jose: Meridian between Auzerais and Douglas: Install new bicycle lanes and sidewalks; Meridian and Auzerais: Modify signal; Douglas and Meridian: Install new traffic signal; Both intersections: Install	EXEMPT (40 CFR 93.126) - Bicycle and pedestrian facilities	2040
Santa Clara	SCL130006	17-07-0001	San Jose	San Jose Citywide SRTS Program	San Jose: Near various schools: Implement bike/ped improvements such as traffic control and guide signs, enhanced crosswalks and other improvements that encourage bicycling and walking to school.	signalization projects at individual intersections	2040
Santa Clara	SCL130007	17-07-0001	San Jose	Jackson Ave Bicycle and Pedestrian Improvements	In San Jose: Jackson Ave between McKee Rd and Alum Rock Ave: Construct pedestrian safety and transit access enhancements including two new traffic signals and the modification of one existing signal.	EXEMPT (40 CFR 93.127) - Intersection signalization projects at individual intersections	2040
Santa Clara	SCL130010	17-07-0001	San Jose	San Jose Pedestrian Oriented Traffic Signals	In San Jose: At various key intersections: implement traffic signal controlled crossings. This project is phased.	EXEMPT (40 CFR 93.127) - Intersection signalization projects at individual intersections	2040
Santa Clara	SCL130011	17-07-0001	San Jose	St. Johns Bikeway and Pedestrian Improvements	In San Jose: On St. John St from N. Montgomery St to N. First St and along N. Almaden Blvd between W. Julian St and Carlysle St: Improve bicycle and pedestrian facilities including gap filling and signal	EXEMPT (40 CFR 93.126) - Bicycle and pedestrian facilities	2040

County	TIP ID	RTP ID	Sponsor	Project Title	Project Descripion	Air Quality Descripion	Conformity Analysis Year
Santa Clara	SCL130016		San Jose	East San Jose Bikeways	East San Jose: Various locations: make improvements to the bikeway network including the installation of new bikeways, traffic calming features, public bike racks, bike-friendly signal detection and	EXEMPT (40 CFR 93.126) - Bicycle and pedestrian facilities	2040
Santa Clara			Santa Clara Co	San Tomas Aquino Spur Multi- Use Trail Phase 2	In Santa Clara: From El Camino Real/SR 82 to Homestead Road: Construct San Tomas Aquino Spur Trail Phase 2	EXEMPT (40 CFR 93.126) - Bicycle and pedestrian facilities	2040
Santa Clara	SCL130026	17-07-0003	Saratoga	Prospect Rd Complete Streets	Saratoga: Prospect Road between Saratoga/Sunnyvale Rd and Lawrence Expressway and on Saratoga Ave between Highway 85 to the City Limits to the north (Lawrence Expressway): Reduce roads width to	EXEMPT (40 CFR 93.126) - Bicycle and pedestrian facilities	2040
Santa Clara	SCL130027	17-07-0001	Saratoga	Saratoga Village Sidewalk Rehabilitation	In Saratoga: Along Big Basin Way between 6th street and Hwy 9: Rehabilitate sidewalk.	EXEMPT (40 CFR 93.126) - Bicycle and pedestrian facilities	2040
Santa Clara	SCL130028	17-07-0003	Sunnyvale	Sunnyvale/Saratoga Traffic Signal, Bike/Ped Safety	Saratoga Traffic In Sunnyvale: On Sunnyvale-Saratoga Road at Mathilda: Upgrade EXEMPT (40 CFR 93.126) - Bicycle and po		2040
Santa Clara	SCL130029	17-07-0003	Sunnyvale	Fair Oaks Avenue Bikeway and Street Enhancements	In Sunnyvale: Various Locations on Fair Oaks Avenue: Construct bike lanes and complete sidewalk enhancements and rehabilitation to improve pedestrian safety.	EXEMPT (40 CFR 93.126) - Bicycle and pedestrian facilities	2040
Santa Clara	SCL130030	17-07-0003	Sunnyvale	Maude Avenue Bikeway and Streetscape	Sunnyvale: On Maude Avenue between Mathilda Avenue and Fair Oaks Avenue: Install medians, modify roadway geometry and stripe bike lanes.	EXEMPT (40 CFR 93.127) - Intersection channelization projects	2040
Santa Clara	SCL130031	17-07-0001	Sunnyvale	Sunnyvale East and West Channel Multi-UseTrails	In Sunnyvale: Various locations on the Sunnyvale East Channel: construct multi-use paved trails.	EXEMPT (40 CFR 93.126) - Bicycle and pedestrian facilities	2040
Santa Clara	SCL130032	17-07-0001	Sunnyvale	Sunnyvale SRTS Ped Infrastructure Improvements	In Sunnyvale: At 17 school sites: Install pedestrian enhancements		2040
Santa Clara	SCL130034	17-07-0001	Palo Alto	Arastradero Road Schoolscape/Multiuse Trail	In Palo Alto: Along the south side of Arastradero Road between the Hetch Hetchy Los Altos Pathway and Miranda Avenue: Reconstruct the sidewalk to a multi-use trail to support Safe Routes to School	EXEMPT (40 CFR 93.126) - Bicycle and pedestrian facilities	2040
Santa Clara	SCL130037	17-07-0078	Santa Clara Co	Capitol Expressway ITS and Bike/Ped Improvements	In San Jose: Capitol Expressway: Upgrade traffic signals and ITS infrastructure and install pedestrian sensors and bike detection at all intersections to allow traffic responsive and adaptive signal timing and	EXEMPT (40 CFR 93.126) - Traffic control devices and operating assistance other than signalization	2040
Santa Clara	SCL130040	17-07-0001	VTA	Montague Expy Ped Bridge at Milpitas BART	In Milpitas: At Milpitas BART Station: Over Montague Expressway: Construct a pedestrian bridge	EXEMPT (40 CFR 93.126) - Bicycle and pedestrian facilities	2040
Santa Clara	SCL130041	17-07-0001	Palo Alto	Adobe Creek/ Highway 101 Bicycle Pedestrian Bridge	Palo Alto: Where US 101 crosses Adobe Creek: Construct Bike/Ped Bridge. Project is phased	EXEMPT (40 CFR 93.126) - Bicycle and pedestrian facilities	2040
Santa Clara	SCL130043	17-10-0022	Morgan Hill	Monterey Road Preservation	In Morgan Hill: On Monterey Road between East Dunne Avenue and East Middle Avenue; resurface roadway.	EXEMPT (40 CFR 93.126) - Pavement resurfacing and/or rehabilitation	2040
Santa Clara	SCL130044	17-10-0025	VTA	I-880 Stevens Creek Landscaping	In San Jose, at the I-880/Stevens Creek interchange provide landscaping.	EXEMPT (40 CFR 93.126) - Plantings, landscaping, etc	2040
Santa Clara	SCL150001	17-07-0064	VTA	I-680 Soundwalls - Capitol Expwy to Mueller Ave	San Jose: on I-680 corridor between Capitol Expressway and Mueller Avenue: Construct soundwalls	EXEMPT (40 CFR 93.126) - Noise attenuation	2040
Santa Clara	SCL150005	17-10-0026	VTA	VTA Train to Wayside	VTA: Communications: Upgrade the existing DOS based train-to- wayside communications (TWC) system to a Windows based system while keeping the original system's operational functionality.	EXEMPT (40 CFR 93.126) - Purchase of operating equipment for vehicles (e.g., radios, fareboxes, lifts etc.)	2040
Santa Clara	SCL150006	17-10-0026	VTA	VTA: Back-up Power for Elevated Stations	VTA: Various elevated stations: Replace the generators and automatic power bypass switch for elevated stations on the Guadalupe Light Rail line.	EXEMPT (40 CFR 93.126) - Construction or renovation of power, signal, and communications systems	2040
Santa Clara	SCL150008	17-10-0026	VTA	VTA Track Intrusion Abatement	VTA: Various locations along trackway: Installation of fencing, barriers, signage, flashing signs, and pavement markings.	EXEMPT (40 CFR 93.126) - Rehabilitation or reconstruction of track structures, track, and trackbed in existing rights-of-way	2040
Santa Clara	SCL150011	17-07-0008	VTA	VTA: N 1st Street LR Speed Improvements	VTA: North First Street: Implement light rail service and reliability improvements including fencing and signal timing	EXEMPT (40 CFR 93.126) - Construction or renovation of power, signal, and communications systems	2040

County	TIP ID	RTP ID	Sponsor	Project Title	Project Descripion	Air Quality Descripion	Conformity Analysis Year
Santa Clara		17-07-0025		I-280/Winchester Study	In San Jose: I-280/Winchester Interchange: Conduct planning activities to identify and evaluate improvements in the vicinity of the I-280/Winchester Boulevard interchange.	EXEMPT (40 CFR 93.126) - Planning and technical	2030
Santa Clara	SCL150015	17-07-0001	Santa Clara Co	Gilroy Moves!	Santa Clara County: Gilroy: Non-infrastructure education and encouragement services to promote walking and biking in Gilroy.	EXEMPT (40 CFR 93.126) - Grants for training and research programs	2040
Santa Clara	SCL150017	17-07-0003	Mountain View	Mountain View El Camino Real Streetscape Study	In Mountain View: On El Camino Real within the City Limits; Develop detailed designs for sidewalks, crosswalks, lighting, landscaping, bicycle facilities and bus stops. Project will not lead directly to	EXEMPT (40 CFR 93.126) - Planning and technical studies	2040
Santa Clara	SCL150020	17-10-0021	San Jose	North 1st Street Urban Village Plan	In the City of San Jose: North 1st Street Urban Village area: Create a land use plan, Implementation guidelines and policies.	EXEMPT (40 CFR 93.126) - Planning and technical studies	2040
Santa Clara	SCL150021	17-10-0021	San Jose	Berryessa BART Urban Village Plan	In San Jose: Around the Berryessa BART Station: Create new plans that will facilitate higher density uses and incentivize a mix of uses around the BART Station currently under construction.	` ,	2040
Santa Clara	SCL170001	17-10-0023	MTC	Regional Planning Activities and PPM - Santa Clara	Santa Clara: Regional Planning Activities and Planning, Programming and Monitoring (PPM)	EXEMPT (40 CFR 93.126) - Planning activities conducted pursuant to titles 23 and 49 U.S.C	2040
Santa Clara	SCL170002	17-10-0032	VTA	VTA BART Phase II TOD and Station Access Planning	In Santa Clara County: In the vicinity of planned BART stations: Perform study of TOD and Station Access Planning.	EXEMPT (40 CFR 93.126) - Planning and technical studies	2040
Santa Clara	SCL170003	17-10-0015	Palo Alto	Palo Alto: Bay Area Fair Value CommutingMoDSandbox	In Palo Alto: Reduce Bay Area SOV commute share by using Fair Share Commuting (FVC), consisting of: Enterprise Commute Trip Reduction (ECTR) software; Mobility Aggregation (MobAg); parking feebate;	EXEMPT (40 CFR 93.126) - Grants for training and research programs	2040
Santa Clara	SCL170004	17-10-0026	VTA	VTA: LR Vehicle CCTV Door Monitoring System	VTA: Light Rail Vehicles: Replace existing door monitoring CCTV system	EXEMPT (40 CFR 93.126) - Purchase of operating equipment for vehicles (e.g., radios, fareboxes, lifts, etc.)	2040
Santa Clara	SCL170005	17-10-0026	VTA	VTA: Paratransit Vehicle Procurement	VTA: Procure vehicles and associated equipment for paratransit services.	EXEMPT (40 CFR 93.126) - Purchase of new buses and rail cars to replace existing vehicles or for minor expansions of the fleet	2040
Santa Clara	SCL170006	17-10-0026	VTA	VTA: Replace Fault Monitoring System on LRVs	VTA: On Light Rail Vehicle Fleet: Upgrade Fault Monitoring System (FMS) Network that is no longer supported by the original equipment manufacturer (OEM)	EXEMPT (40 CFR 93.126) - Purchase of operating equipment for vehicles (e.g., radios, fareboxes, lifts, etc.)	2040
Santa Clara	SCL170007	17-10-0026	VTA	VTA: Pedestrian Swing Gates Replacement	VTA: At various pedestrian crossing locations along the light rail system: Replace spring-hinge pedestrian swing gates	EXEMPT (40 CFR 93.126) - Projects that correct, improve, or eliminate a hazardous location or feature	2040
Santa Clara	SCL170008	17-07-0064	VTA	VTA: Vasona Pedestrian Back Gates	VTA: At several Vasona Light Rail Corridor crossings: Install pedestrian gates. Scope includes installation of automatic pedestrian gates, swing gates and railings, minor civil improvements and related signal	EXEMPT (40 CFR 93.126) - Projects that correct, improve, or eliminate a hazardous location or feature	2040
Santa Clara	SCL170009	17-10-0026	VTA	VTA: Chaboya Yard Well Removal	VTA: At the Chaboya Bus Operating Division: Obtain case closure and demolish the ground water remediation system and wells	EXEMPT (40 CFR 93.126) - Reconstruction or renovation of transit buildings and structures (e.g., rail or bus buildings, storage and maintenance facilities, stations, terminals, and ancillary structures)	2040
Santa Clara	SCL170010	17-10-0026	VTA	VTA: Guadalupe Train Wash Replacement	VTA: Guadalupe Light Rail Division: Replace train wash.	EXEMPT (40 CFR 93.126) - Reconstruction or renovation of transit buildings and structures (e.g., rail or bus buildings, storage and maintenance facilities, stations, terminals, and ancillary structures)	2040
Santa Clara	SCL170011	17-10-0026	VTA	VTA: Upgrade Rail Grade Crossing Control Equipment	VTA: Various Locations: Replace existing rail grade crossing equipment; such as controllers, relays, and surge panels; that have become obsolete.	EXEMPT (40 CFR 93.126) - Construction or renovation of power, signal, and communications systems	2040
Santa Clara	SCL170012	17-10-0026	VTA	Santa Clara Pocket Track Light Rail Interlocking	In Santa Clara: At pocket light rail track near Levi's Stadium: Implement interlocking improvements	EXEMPT (40 CFR 93.126) - Construction or renovation of power, signal, and communications systems	2040
Santa Clara	SCL990046	17-10-0026	VTA	VTA: Preventive Maintenance	VTA: Preventive Maintenance of agency's fleet.	EXEMPT (40 CFR 93.126) - Rehabilitation of transit vehicles	2040

County	TIP ID	RTP ID	Sponsor	Project Title	Project Descripion	Air Quality Descripion	Conformity Analysis Year
Solano	SOL010006	17-10-0027	•	City of Fairfield Operating Assistance	Fairfield: Transit operating assistance	EXEMPT (40 CFR 93.126) - Operating assistance to transit agencies	2040
Solano	SOL010007	17-10-0027	Vacaville	Vacaville Transit: Operating Assistance	Vacaville Transit: Operating Assistance	EXEMPT (40 CFR 93.126) - Operating assistance to transit agencies	2040
Solano	SOL070012	17-08-0005	Solano County	Cordelia Hills Sky Valley	Cordelia Hill: Transportation enhancements including upgrade of pedestrian and bicycle corridors including open space acquisition along Cordelia Hill Sky Valley and McGary Road. Project is predominantly	EXEMPT (40 CFR 93.126) - Bicycle and pedestrian facilities	2040
Solano	SOL070032	17-10-0026	SolTrans	SolTrans: Preventive Maintenance	SolTrans: Preventive maintenance of vehicles and equipment necessary for the maintenance of federally funded assets.	EXEMPT (40 CFR 93.126) - Rehabilitation of transit vehicles	2040
Solano	SOL090033	Facility Renovation  Facility Renovation, Construction of Compressed Natural Gas Facility and Upgrading electrical infrastructure for future elect charging  L090034 17-10-0026 SolTrans  SolTrans: Bus Replacement  SolTrans: Replace eight 45' MCI commuter coaches as they		SolTrans: Bus Maintenance Facility SolTrans: Bus Maintenance Facility Renovation, Construction of Compressed Natural Gas Facility and Upgrading electrical infrastructure for future electric bus charging	EXEMPT (40 CFR 93.126) - Reconstruction or renovation of transit buildings and structures (e.g., rail or bus buildings, storage and maintenance facilities, stations, terminals, and ancillary structures)	2040	
Solano	SOL090034	17-10-0026	SolTrans	SolTrans: Bus Replacement (Alternative Fuel)	SolTrans: Replace eight 45' MCI commuter coaches as they reach their useful life.	EXEMPT (40 CFR 93.126) - Purchase of new buses and rail cars to replace existing vehicles or for minor expansions of the fleet	2040
Solano	SOL110019	17-08-0004	STA	Solano Safe Routes to School Program	In Solano County, Countywide: Implement Countywide Solano Safe Routes to School Program, including Planning, Education, and Encouragement events and materials.	EXEMPT (40 CFR 93.126) - Grants for training and research programs	2040
Solano	SOL110025	17-10-0027	SolTrans	SolTrans: ADA Paratransit Operating Subsidy	SolTrans: ADA Paratransit Operating Subsidy	EXEMPT (40 CFR 93.126) - Operating assistance to transit agencies	2040
Solano	SOL110035	17-08-0002	Vallejo	Vallejo Downtown Streetscape	Vallejo: Various streets in the downtown area. Pedestrian EXEMPT (40 CFR 93.126) - Bicycle enhancements including traffic calming, restriping, parking, signs, brick pavers, street furniture and art. Project is phased		2040
Solano	SOL110040	17-10-0027	SolTrans	SolTrans: Operating Assistance	Solano County Transit: Operating Assistance	EXEMPT (40 CFR 93.126) - Operating assistance to transit agencies	2040
Solano	SOL110041	17-10-0026	Fairfield	Fairfield-Suisun Intercity/Local Bus Replacement	Fairfield: Systemwide: Replace local/intercity buses that have exceeded their expected useful life.	EXEMPT (40 CFR 93.126) - Purchase of new buses and rail cars to replace existing vehicles or for minor expansions of the fleet	2040
Solano	SOL130005	17-08-0005	Vacaville	Allison Bicycle / Ped Improvements	Vacaville: On Allison Drive from Nut Tree Parkway to Ulatis Creek: Install bike/ped infrastructure improvements, landscaping and a marquee sign	EXEMPT (40 CFR 93.126) - Bicycle and pedestrian facilities	2040
Solano	SOL130007	17-08-0001	Solano County	Suisun Vallley Bicycle and Pedestrian Imps	Solano County: At Mankas Corner: Construct staging area with bicycle and pedestrian improvements; At Various Locations in Solano County: Add a Class II bike lane to enhance bike access to areas	EXEMPT (40 CFR 93.126) - Bicycle and pedestrian facilities	2040
Solano	SOL130012	17-08-0004	Dixon	Dixon SR2S Infrastructure Improvements	Dixon: Various locations along safe routes to schools: Implement pedestrian and bicycle improvements	EXEMPT (40 CFR 93.126) - Bicycle and pedestrian facilities	2040
Solano	SOL130014	17-08-0004	Rio Vista	SR 12 crossing with updated lighting	In Rio Vista: At SR12 crossing: Install new updated lighted crosswalk	EXEMPT (40 CFR 93.126) - Bicycle and pedestrian facilities	2040
Solano	SOL130015	17-08-0004	Vallejo	Vallejo SRTS Infrastructure Improvements	In Vallejo: In the vicinity of Wardlaw Elementary School: Implement safety improvements including striping and signage improvements	EXEMPT (40 CFR 93.127) - Intersection channelization projects	2040
Solano	SOL130017	17-10-0027	Vacaville	Transit Marketing and Public Outreach	Vacaville: Citywide: Marketing and public outreach of City Coach transit benefits	EXEMPT (40 CFR 93.126) - Grants for training and research programs	2040
Solano	SOL130019	17-10-0026	SolTrans	Bus Replacement (Commuter)	SolTrans: Replace 45' diesel commuter buses which have reached the end of their useful service life with 45' compressed natural gas buses.	EXEMPT (40 CFR 93.126) - Purchase of new buses and rail cars to replace existing vehicles or for minor expansions of the fleet	2040
Solano	SOL130020	17-08-0001	Suisun City	Driftwood Drive Path	Suisun City: Along S. Driftwood Dr from Marina Blvd to Josiah Cir, along E. Josiah Cir between Driftwood Dr and Whispering Bay Ln, and along E. Whispering Bay Ln from Josiah Cir to approx 200 ft south of	EXEMPT (40 CFR 93.126) - Bicycle and pedestrian facilities	2040
Solano	SOL150001	17-08-0003	STA	Ingraining Walking & Rolling into School Culture	Solano County: Countywide: Implement a two pronged approach to ingrain a culture of walking & rolling within 15 selected schools. The project is a collaboration between STA and Solano County Dept. of	,	2040

County	TIP ID	RTP ID	Sponsor	Project Title	Project Descripion	Air Quality Descripion	Conformity Analysis Year
Solano	SOL150002			SR2T - Curtola Bike Path	Vallejo: On Curtola Pkwy between Lemon Street and Solano Avenue: Improve bike path	EXEMPT (40 CFR 93.126) - Bicycle and pedestrian facilities	2040
Solano	SOL150003	17-08-0005	STA	SR12/Church Rd Intersection Improvements	Rio Vista: At SR12/Church Rd. Intersection: Add Standard Shoulders, EB Left Turn Lane, WB Acceleration Lane (720 ft) and Deceleration Lane (300 ft), Remove Trees in Clear Recovery Zone	EXEMPT (40 CFR 93.127) - Intersection channelization projects	2040
Solano	SOL150004	17-08-0004	STA	STA SR2S Infrastructure & Non- infrastructure	Solano County: At 7 schools: Implement pedestrian infrastructure improvements; At 26 schools throughout the Cities of Benicia, Rio Vista & Vallejo: Providing education outreach	EXEMPT (40 CFR 93.126) - Bicycle and pedestrian facilities	2040
Solano	SOL170001	17-10-0023	MTC	Regional Planning Activities and PPM - Solano	Solano: Regional Planning Activities and Planning, Programming and Monitoring (PPM)	EXEMPT (40 CFR 93.126) - Planning activities conducted pursuant to titles 23 and 49 U.S.C	2040
Solano	SOL170002	17-10-0026	SolTrans	SolTrans: Data Management SolTrans: Procure data management systems and software EXEMPT (40 Technology Enhancements shop, and open		EXEMPT (40 CFR 93.126) - Purchase of office, shop, and operating equipment for existing facilities	2040
Solano	SOL170003	17-10-0026	SolTrans	Soltrans: Facilities and Amenities Improvements	S Soltrans: Systemwide: Facility and passenger amenities improvements	EXEMPT (40 CFR 93.126) - Construction of small passenger shelters and information kiosks	2040
Sonoma	SON030005	17-10-0026	Son Co Transit	Sonoma Co Transit: Preventive Maintenance Program	Sonoma County Transit: Preventive maintenance program for agency fleet.	EXEMPT (40 CFR 93.126) - Rehabilitation of transit vehicles	2040
Sonoma	SON030012	17-10-0026	SantaRosa Bus	Santa Rosa City Bus: Transit Enhancements	Santa Rosa: Various Locations: Upgrade and improve transit facilities including amenities, accessibility, ADA compliance, pedestrian and bicycle access	EXEMPT (40 CFR 93.126) - Construction of small passenger shelters and information kiosks	2040
Sonoma	SON050021	17-10-0026	Son Co Transit	Sonoma County Transit: Bus Stop Improvement	Sonoma County Transit: Throughout the service area: Acquire and install new bus stop shelters plus other improvements to bus stops passenger shelters and information kid		2040
Sonoma	SON070008	17-09-0001	Son Co Reg Park	Bodega Bay Trail Segments 1B and 1C	Bodega Bay: Segments 1B and 1C parallel to Highway 1 from Salmon Creek Village to the southwest boundary; Construct bicycle and Pedestrian Trail (TLC Project).	EXEMPT (40 CFR 93.126) - Bicycle and pedestrian facilities	2040
Sonoma	SON070020	17-10-0026	SantaRosa Bus	Santa Rosa City Bus Replacement Bus Purchase	Santa Rosa CityBus: Purchase 5 Hybrid Electric Replacement Buses and 4 clean diesel buses to replace aging fixed route buses to replace fixed route buses	EXEMPT (40 CFR 93.126) - Rehabilitation of transit vehicles	2040
Sonoma	SON070026	17-10-0024	Sonoma County	Rehab King Ridge Bridge over Austin Crk 20C0433	In Sonoma County: On King Ridge Road, 2.3mi North of Fort Ross Road; rehabilitate one-lane bridge to 2 lanes and scour countermeasure	EXEMPT (40 CFR 93.126) - Projects that correct, improve, or eliminate a hazardous location or feature	2040
Sonoma	SON090001	17-10-0024	Sonoma County	Replace Geysers Bridge over Sulpher Crk 20C0005	In Sonoma County: Bridge replacement: single lane bridges in Sonoma County with two lane bridge ( Geysers Road Bridge 20C0005)	EXEMPT (40 CFR 93.126) - Projects that correct, improve, or eliminate a hazardous location or feature	2040
Sonoma	SON090023	17-10-0027	SantaRosa Bus	Santa Rosa CityBus: Operating Assistance	Santa Rosa CityBus: Operating Assistance to Transit Agency	EXEMPT (40 CFR 93.126) - Operating assistance to transit agencies	2040
Sonoma	SON090024	17-10-0026	SantaRosa Bus	Santa Rosa CityBus: Preventative Maintenance	Santa Rosa CityBus: Preventative Maintenance program for agency fleet		2040
Sonoma	SON090025	17-10-0024	Sonoma County	Replace Chalk Hill Bridge over Maacama Crk 20C0242	In Sonoma County - Replace existing bridge no. 20C0242, on Chalk Hill Rd, Over Maacama Creek, 1 Mi S of HWY (spandrel arch bridge with approach spans with new bridge)	EXEMPT (40 CFR 93.126) - Projects that correct, improve, or eliminate a hazardous location or feature	2040
Sonoma	SON090026	17-10-0024	Sonoma County	Replace Lambert Bridge over Dry Creek 20C0248			2040
Sonoma	SON090027	17-10-0024	Sonoma County	Replace West Dry Creek Bridge over Pena Ck 20C0407	In Sonoma: Replace existing four span T-beam concrete bridge (Bridge No. 20C0407, West Dry Creek Rd, Over Pena Creek, 0.7 Mi NW Yoakim Br Rd.) that is one-lane, seismically deficient and in poor	EXEMPT (40 CFR 93.126) - Projects that correct, improve, or eliminate a hazardous location or feature	2040
Sonoma	SON090030	17-10-0026	Petaluma	Petaluma Transit: AVL System	Petaluma Transit: Purchase and install Automatic Vehicle Location (AVL) System on all vehicles in Petaluma Transit fixed route fleet.	EXEMPT (40 CFR 93.126) - Purchase of operating equipment for vehicles (e.g., radios, fareboxes, lifts, etc.)	2040
Sonoma	SON110024	17-10-0024	Sonoma County	Replace Bohan Dillon Bridge over Gualala 20C0435	In Sonoma: Bridge No.20C0435, Bohan Dillon Road over South Fork Gualala River, 0.1 Mi N Fort Ross Road. Replace existing one lane bridge with a new two-lane bridge	EXEMPT (40 CFR 93.126) - Projects that correct,	2040

County	TIP ID	RTP ID	Sponsor	Project Title	Project Descripion	Air Quality Descripion	Conformity Analysis Year
Sonoma			Sonoma County	Replace Hauser Bridge over Gualala River 20C0240	In Sonoma: Bridge No.20C0240, Hauser Road Bridge over over South Fork Gualala River, 5 Mi east of Seaview Road. Replace existing one-lane bridge with a new two-lane bridge	EXEMPT (40 CFR 93.126) - Projects that correct, improve, or eliminate a hazardous location or feature	2040
Sonoma	SON110026	17-10-0024	Sonoma County	Replace Freestone Flat Bridge over Salmon 20C0440	In Sonoma: Bridge No.20C0440,Freestone Flat Road Bridge over Salmon Creek, 0.2 Mi E. Bohemian Way. Replace existing one-lane bridge with a new two-lane bridge	feature	2040
Sonoma	SON110049	17-10-0026	Son Co Transit	Sonoma County Transit: Replacement Bus Purchase	Sonoma County Transit: Replace five 40' Orion V CNG transit coaches with five 40' CNG Low-Floor transit coaches.	EXEMPT (40 CFR 93.126) - Purchase of new buses and rail cars to replace existing vehicles or for minor expansions of the fleet	2040
Sonoma	SON110050	17-09-0001	Son Co Reg Park	Central Sonoma Valley Trail	In the unincorporated area of Sonoma County, construct 0.42 miles EXEMPT (40 CFR 93.126) - Bicycle and peo of a Class I bike trail. 1)Larson Park to Flowery Elementary School facilities and 2) along Verano Avenue from Sonoma Creek to Main Street.		2040
Sonoma	SON110052	17-10-0026	Petaluma	Petaluma: Replace 2 Paratransit Cutaways FY14	In Petaluma: Replace two (2) paratransit vans for Petaluma Paratransit	EXEMPT (40 CFR 93.126) - Purchase of new buses and rail cars to replace existing vehicles or for minor expansions of the fleet	2040
Sonoma	SON110054	17-09-0001	Healdsburg	Healdsburg Pedestrian Safety and Access Improvmnts	In Healdsburg: At entrance to high school on Powell Ave: Implement enhanced safety pedestrian crossing. On Prince St and Sun Ct from Powell to Piper: Improve pedestrian access to high school, middle		2040
Sonoma	SON130002	17-10-0022	Petaluma	Petaluma Complete Streets	In Petaluma: On Lakeville St from E. Washington St to Caulfield Ln and on East D St from the D St Bridge to Lakeville St: Rehabilitate the roadway, including striping for Class 2 Bike Lanes and adding ADA	EXEMPT (40 CFR 93.126) - Pavement resurfacing and/or rehabilitation	2040
Sonoma	SON130003	17-09-0001	Windsor	Jaguar Way/Windsor Road Bicycle /Ped Improvements	In Windsor: Around the intersection of Jaguar Way and Windsor Road, the entrance to Windsor High School: Install a traffic signal and construct approximately 300 feet of Class II bicycle lanes and sidewalk.	EXEMPT (40 CFR 93.127) - Intersection signalization projects at individual intersections	2040
Sonoma	SON130006	17-09-0001	Santa Rosa	Downtown Santa Rosa Streetscape	Santa Rosa: Third St between Morgan and B St: Implement pedestrian improvements to channelize pedestrians to use the north side of Thrid Street at Morgan STreet and at B Street; On Santa Rosa Avenue	EXEMPT (40 CFR 93.127) - Intersection signalization projects at individual intersections	2040
Sonoma			Rohnert Park	Rohnert Park Streetscape and Pedestrian Imps	Rohnert Park: At Various locations in the Central Rohnert Park PDA: Install pedestrian and bike facility improvements	EXEMPT (40 CFR 93.126) - Bicycle and pedestrian facilities	
Sonoma	SON130008	17-10-0022	Cotati	Cotati - Old Redwood Highway S. Preservation	In Cotati: On Old Redwood Highway, between East Cotati and Myrtle Avenue; rehabilitate roadway and add pedestrian features.	EXEMPT (40 CFR 93.126) - Pavement resurfacing and/or rehabilitation	2040
Sonoma	SON130009	17-10-0022	Rohnert Park	Rohnert Park Various Streets Preservation	In Rohnert Park: On Rohnert Park Expressway from State Farm Drive to Snyder Lane: Rehabilitation of roadway including digouts and overlay. Existing lane configuration and existing Class 2 bike lanes will	EXEMPT (40 CFR 93.126) - Pavement resurfacing and/or rehabilitation	2040
Sonoma	SON130010	17-10-0022	Sonoma County	Sonoma County Various Streets & Roads Preservation	Sonoma County: Various locations: Rehabilitate pavement	EXEMPT (40 CFR 93.126) - Pavement resurfacing and/or rehabilitation	2040
Sonoma	SON130012	17-09-0005	Windsor	Conde Ln/Johnson St Pedestrian Improvements	In Town of Windsor: At the intersection of Conde Lane and Johnson Street: Realign intersection to eliminate stop signs on Conde Lane. Johnson Street becomes right in and right out only. Add RRFB	EXEMPT (40 CFR 93.127) - Intersection signalization projects at individual intersections	2040
Sonoma	SON130013	17-09-0001	Windsor	Bell Rd/Market St/Windsor River Rd Ped Improvement	In Windsor: At the intersection of Bell Road-Market Street and Windsor River Road: Install a traffic signal and install pedestrian and bicycle signal equipment.	EXEMPT (40 CFR 93.127) - Intersection signalization projects at individual intersections	2040
Sonoma	SON130014	17-10-0015	Sonoma County	Sonoma County - Safe Routes to School Program	Sonoma County: Countywide: Comprehensive safe routes to school program to shift mode away from single family vehicular trips to bicycle/pedestrian/carpooling.	EXEMPT (40 CFR 93.126) - Grants for training and research programs	2040
Sonoma	SON130015	17-10-0022	Sonoma County	Bodega Highway Pavement Rehabilitation	Bodega Hwy, beginning at the intersection of Sexton Lane and ending at the Sebastopol City Limits. The Project length is approximately 2 miles. The scope of work will includes pavement rehabilitation,	EXEMPT (40 CFR 93.126) - Pavement resurfacing and/or rehabilitation	2040

County	TIP ID	RTP ID	Sponsor	Project Title	Project Descripion	Air Quality Descripion	Conformity Analysis Year
Sonoma	SON130016		•	Cloverdale - Safe Routes to School Phase 2	Cloverdale: Various Locations: Construct sidewalks and add Class II bike lanes	EXEMPT (40 CFR 93.126) - Bicycle and pedestrian facilities	
Sonoma	SON130020	17-09-0005	Petaluma	Petaluma Transit: Transit Signal Priority System	In Petaluma: Various intersections: Upgrade existing traffic signals to replace existing or install new Transit Signal Priority hardware on intersections within the City of Petaluma. Project is phased.	EXEMPT (40 CFR 93.126) - Construction or	2040
Sonoma	SON150001	17-10-0021	Sonoma County	PDA Planning - Springs Area Plan	Sonoma Valley Springs Area: Planning to revitalize the area into a pedestrian and transit oriented mixed use corridor.	EXEMPT (40 CFR 93.126) - Planning activities conducted pursuant to titles 23 and 49 U.S.C	2040
Sonoma	SON150002	17-10-0021	Sonoma County	PDA Planning - Airport Station/Specific Plan Amend	Sonoma County: Near the proposed Sonoma Marin Area Rail Transit Airport station: Develop a new station area plan and update of the 1984 Airport Industrial Area Specific Plan in order to transform the	EXEMPT (40 CFR 93.126) - Planning activities conducted pursuant to titles 23 and 49 U.S.C	2040
Sonoma	SON150003	17-09-0001	Santa Rosa	Jennings Ave Bike & Ped RR Crossing Corridor	In Santa Rosa: At Jennings Ave and SMART railroad tracks: Construct a bicycle and pedestrian crossing and develop a Safe Routes to School service program focusing on education and awareness for the	EXEMPT (40 CFR 93.126) - Bicycle and pedestrian facilities	2040
Sonoma	SON150004	17-10-0026	Petaluma	Petaluma Transit: Purchase (1) Fixed Route Bus	Petaluma Transit: 40' hybrid bus: Purchase (1) new 40' Diesel Electric Hybrid Low Floor Standard Transit Bus for Petaluma Transit, replaces (1) 2003 Chevy C5500 29' medium duty bus that expended its	EXEMPT (40 CFR 93.126) - Purchase of new buses and rail cars to replace existing vehicles or for minor expansions of the fleet	2040
Sonoma	SON150005	17-10-0026	Petaluma	Petaluma Transit: (3) Digital Two Way Radios	<ul> <li>Petaluma Transit: Radios: Purchase (3) Digital Two-Way Radios for (3) new Fixed Route Buses for Petaluma Transit (goes with bus replacement project in FY 15 and FY 16).</li> </ul>	EXEMPT (40 CFR 93.126) - Purchase of operating equipment for vehicles (e.g., radios, fareboxes, lifts, etc.)	2040
Sonoma	SON150007	17-10-0027	Petaluma	Petaluma Transit: ADA Set-Aside	e Petaluma Transit: Annual ADA Set-Aside	EXEMPT (40 CFR 93.126) - Operating assistance to transit agencies	2040
Sonoma	SON150008	17-10-0026	SantaRosa Bus	SantaRosa Bus: Bus Replacement Purchase	SantaRosa Bus: 40' Fixed Route Vehicle: Replace an aging 40' fixed route diesel bus for operation purposes.	EXEMPT (40 CFR 93.126) - Purchase of new buses and rail cars to replace existing vehicles or for minor expansions of the fleet	2040
Sonoma	SON150009	17-09-0005	Son Co TA	Highway 116/121 Intersection Improvement Project	In Sonoma County: At the intersection of State Routes 116 and 121 and Bonneau Road: Improve intersection	EXEMPT (40 CFR 93.127) - Intersection signalization projects at individual intersections	2040
Sonoma	SON150011	17-10-0015	Sonoma County	Sonoma SRTS High School Pilot	In Sonoma County: Countywide: Safe routes to school high school pilot program to shift mode away from single family vehicular trips to bicycle/pedestrian/carpooling/bussing.	EXEMPT (40 CFR 93.126) - Grants for training and research programs	2040
Sonoma	SON150012	17-10-0026	Son Co Transit	Sonoma County Transit: Replacement CNG Buses	Sonoma County Transit: Replace two 40-foot compressed natural gas (CNG)-fueled buses.	EXEMPT (40 CFR 93.126) - Purchase of new buses and rail cars to replace existing vehicles or for minor expansions of the fleet	2040
Sonoma	SON150013	17-10-0026	Son Co Transit	Sonoma County Transit: Replace 2006 CNG Buses	Sonoma County Transit: Replace five 40-foot CNG-fueled buses.	EXEMPT (40 CFR 93.126) - Purchase of new buses and rail cars to replace existing vehicles or for minor expansions of the fleet	2040
Sonoma	SON150014	17-10-0026	Petaluma	Petaluma Transit: Purchase (2) Fixed Route Buses	Petaluma Transit: (2) 35' hybrid buses: Purchase (2) new 35' Diesel Electric Hybrid Low Floor Standard Transit Bus for Petaluma Transit, replaces (2) 2003 Chevy C5500 29' medium duty buses that have		2040
Sonoma	SON150015	17-10-0028	Petaluma	PetalumaTransit:Clipper Equip for FixedRoute Buses	Petaluma Transit: On 3 new Fixed Route buses: Install Clipper fare equipment	EXEMPT (40 CFR 93.126) - Purchase of operating equipment for vehicles (e.g., radios, fareboxes, lifts, etc.)	2040
Sonoma	SON150016	17-10-0026	Petaluma	PetalumaTransit:Comm Equip for 3 Fixed Route Buses	r Petaluma Transit: On three (3) new Fixed Route Buses: Purchase and Install Automated Vehicle Locaton (AVL) and Transit Signal Priority Equipment	EXEMPT (40 CFR 93.126) - Purchase of operating equipment for vehicles (e.g., radios, fareboxes, lifts, etc.)	2040
Sonoma	SON150017	17-10-0026	SantaRosa Bus	SRCityBus Non-Revenue Vehicle and Capital Equipmnt	e Santa Rosa City Bus: At Transit Mall: Implement transit enhancements and purchase a replacement non-revenue vehicle	EXEMPT (40 CFR 93.126) - Purchase of support vehicles	2040
Sonoma	SON150018	17-10-0026	SantaRosa Bus	SR City Bus: Garage Hoist for Bus Repairs	Santa Rosa City Bus: Purchase a garage hoist for repairs of the buses	EXEMPT (40 CFR 93.126) - Purchase of office, shop, and operating equipment for existing facilities	2040
Sonoma	SON150019	17-10-0027	SantaRosa Bus	Implementation of Reimagining CityBus	Santa Rosa CityBus: Systemwide: Operating Assistance for implementing Reimagining CityBus	EXEMPT (40 CFR 93.126) - Operating assistance to transit agencies	2040

## List of 2017 TIP Projects by County

County	TIP ID	RTP ID	Sponsor	Project Title	Project Descripion	Air Quality Descripion	Conformity Analysis Year
Sonoma	SON170001	17-09-0003	Windsor	Windsor River Road/Windsor Road/NWPRR Intersection	In Windsor: Windsor River Road/Windsor Road/SMART intersection: Rail crossing safety improvements, multi-use path, pedestrian and vehicle traffic improvements.	EXEMPT (40 CFR 93.126) - Railroad/highway crossing	2040
Sonoma	SON170002	17-10-0023	MTC	Regional Planning Activities and PPM - Sonoma	Sonoma County: Regional Planning Activities and Planning, Programming and Monitoring (PPM)	EXEMPT (40 CFR 93.126) - Planning activities conducted pursuant to titles 23 and 49 U.S.C	2040
Sonoma	SON170003	17-10-0027	SantaRosa Bus	Santa Rosa CityBus-paratransit operations	Santa Rosa CityBus: Provide operating assistance to Santa Rosa Paratransit.	EXEMPT (40 CFR 93.126) - Operating assistance to transit agencies	2040
Sonoma	SON170004	17-10-0026	Petaluma	Petaluma: Replace 1 Paratransit Cutaway FY17	Petaluma: Replace one (1) paratransit cutaway. Replace 2007 22' Gas Starcraft with 2017 Accessible Minivan.	EXEMPT (40 CFR 93.126) - Purchase of new buses and rail cars to replace existing vehicles or for minor expansions of the fleet	2040
Sonoma	SON170005	17-10-0026	Petaluma	Petaluma: Transit Yard & Facilities Improvements	Petaluma: Transit Yard and Facility: Improvements to enhance security and maintain a state of good repair, including pavement repair and upgrades, video surveillance system, office security, yar lighting,	EXEMPT (40 CFR 93.126) - Reconstruction or renovation of transit buildings and structures (e.g.,	2040

# Appendix C Travel Modeling Report





# Plan BayArea 2040


DRAFT SUPPLEMENTAL REPORT



METROPOLITAN
TRANSPORTATION
COMMISSION



**MARCH 2017** 



## **Metropolitan Transportation Commission**

Jake Mackenzie, Chair Sonoma County and Cities

Scott Haggerty, Vice Chair Alameda County

Alicia C. Aguirre

Cities of San Mateo County

Tom Azumbrado

U.S. Department of Housing and Urban Development

Jeannie Bruins

Cities of Santa Clara County

**Damon Connolly** 

Marin County and Cities

**Dave Cortese** 

Santa Clara County

Carol Dutra-Vernaci Cities of Alameda County Dorene M. Giacopini

U.S. Department of Transportation

Federal D. Glover
Contra Costa County

Anne W. Halsted

San Francisco Bay Conservation and Development Commission

Nick Josefowitz

San Francisco Mayor's Appointee

Jane Kim

City and County of San Francisco

Sam Liccardo

San Jose Mayor's Appointee

Alfredo Pedroza

Napa County and Cities

Julie Pierce

Association of Bay Area Governments

Bijan Sartipi

California State

Transportation Agency

Libby Schaaf

Oakland Mayor's Appointee

Warren Slocum

San Mateo County

James P. Spering

Solano County and Cities

Amy R. Worth

Cities of Contra Costa County

## **Association of Bay Area Governments**

Councilmember Julie Pierce ABAG President

City of Clayton

Supervisor David Rabbitt ABAG Vice President County of Sonoma

Representatives From Each County

Supervisor Scott Haggerty
Alameda

Supervisor Nathan Miley Alameda

Supervisor Candace Andersen Contra Costa

Supervisor Karen Mitchoff Contra Costa

Supervisor Dennis Rodoni Marin

Supervisor Belia Ramos Napa

Supervisor Norman Yee San Francisco

Supervisor David Canepa San Mateo

Supervisor Dave Pine San Mateo

Supervisor Cindy Chavez Santa Clara Supervisor David Cortese

Santa Clara

**Supervisor Erin Hannigan** Solano

Representatives From Cities in Each County

Mayor Trish Spencer City of Alameda / Alameda

Mayor Barbara Halliday City of Hayward / Alameda

Vice Mayor Dave Hudson City of San Ramon / Contra Costa

Councilmember Pat Eklund City of Novato / Marin

Mayor Leon Garcia City of American Canyon / Napa

Mayor Edwin Lee

City and County of San Francisco

**John Rahaim, Planning Director**City and County of San Francisco

Todd Rufo, Director, Economic and Workforce Development, Office of the Mayor

City and County of San Francisco

Mayor Wayne Lee

City of Millbrae / San Mateo

Mayor Pradeep Gupta

City of South San Francisco / San Mateo Mayor Liz Gibbons

City of Campbell / Santa Clara

Mayor Greg Scharff

City of Palo Alto / Santa Clara

Len Augustine, Mayor City of Vacaville / Solano

Mayor Jake Mackenzie City of Rohnert Park / Sonoma

Councilmember Annie Campbell Washington

City of Oakland

Councilmember Lynette Gibson McElhaney City of Oakland

Councilmember Abel Guillen
City of Oakland

**Councilmember Raul Peralez**City of San Jose

**Councilmember Sergio Jimenez**City of San Jose

Councilmember Lan Diep City of San Jose

**Advisory Members** 

William Kissinger Regional Water Quality Control Board



# Plan Bay Area 2040: Draft Travel Modeling Report

# March 2017





Bay Area Metro Center 375 Beale Street San Francisco, CA 94105

(415) 778-6700 info@mtc.ca.gov www.mtc.ca.gov phone e-mail web (415) 820-7900 info@abag.ca.gov www.abag.ca.gov

## **Project Staff**

#### **Ken Kirkey**

Director, Planning, MTC

#### **David Ory**

Principal Planner, MTC

#### Lisa Zorn

Senior Planner, MTC

#### **Therese Trivedi**

Senior Planner, MTC

#### **Rupinder Singh**

Associate Planner, MTC

#### **Benjamin Espinosa**

Associate Planner, MTC

#### **Harold Brazil**

Associate Planner, MTC

#### **Krute Singa**

Climate Initiatives Program, MTC

# Table of Contents

Executive Summary	1
Chapter 1: Analytical Tools	2
Population Synthesizer	2
Travel Model	2
Vehicle Emissions Model	5
Chapter 2: Input Assumptions	5
Land Use	6
Roadway Supply	11
Transit Supply	14
Prices	17
Value of Time	17
Bridge Tolls	18
Express Lane Tolls	20
Transit Fares	25
Parking Prices	25
Perceived Automobile Operating Cost and Gas Tax	26
Cordon Tolls	27
Other Key Assumptions	27
Chapter 3: Key Results	28
Performance Targets and Equity Analysis	28
Automobile Ownership	29
Activity Location Decisions	29
Travel Mode Choice Decisions	31
Aggregate Transit Demand Estimates	33
Roadway Utilization and Congestion Estimates	35
Appendix A: Off-Model Emission Reduction Estimates	38

# List of Tables

Table 1: Simulations by Year and Alternative	<del>6</del>
Table 2: Demographic Statistics of Control and Simulated Populations	7
Table 3: Year 2015 Common Peak Period Bridge Tolls <sup>†</sup>	19
Table 4: Common Peak Period Bridge Tolls for Proposed Plan, Main Streets, Big Cities, and EEJ	
Alternatives <sup>†</sup>	20
Table 5: Year 2015 Common Transit Fares	25
Table 6: Perceived Automobile Operating Cost Calculations	27

# List of Figures

Figure 1: Historical and Forecasted Person Type Distributions for Proposed Plan Alternative	9
Figure 2: Year 2040 Person Type Distributions	10
Figure 3: Year 2040 Growth in Roadway Lane Miles Available to Automobiles Relative to 2015	12
Figure 4: Growth in Roadway Lane Miles Available to Automobiles for Proposed Plan Alternative	13
Figure 5: Year 2040 Growth in Transit Passenger Seat Miles from 2015	15
Figure 6: Year 2040 Growth in Transit Passenger Seat Miles from 2015 for Proposed Plan	16
Figure 7: Value of Time Distribution by Household Income	18
Figure 8: Morning Commute Express Lane Prices for No Project	
Figure 9: Morning Commute Express Lane Prices for Proposed Plan Alternative	22
Figure 10: Morning Commute Express Lane Prices for Main Streets Alternative	23
Figure 11: Morning Commute Express Lane Prices for Big Cities and EEJ Alternatives	
Figure 12: Work at Home Observations. Trends and Forecasts	

## **Executive Summary**

This supplementary report presents selected technical results from the analysis of alternatives performed in support of the Metropolitan Transportation Commission's (MTC's) and the Association of Bay Area Government's (ABAG's) Plan Bay Area 2040 environmental impact report (EIR). A brief overview of the technical methods used in the analysis, as well as a brief description of the key assumptions made for each alternative, precede the presentation of results.

## **Chapter 1: Analytical Tools**

MTC uses an analytical tool known as a travel model (also known as a travel demand model or travel forecasting model) to first describe the reaction of travelers to transportation projects and policies and then to quantify the impact of cumulative individual decisions on the Bay Area's transportation networks and environment. MTC's travel model is briefly described below, along with two supporting tools: a population synthesizer and a vehicle emissions model.

## Population Synthesizer

MTC's travel model is an agent-based simulation. The "agents" in our case are individual households, further described by the people who form each household. In this way, the travel model attempts to simulate the behavior of the individuals and the households who carry out their daily activities in a setting described by the input land development patterns and input transportation projects and policies. In order to use this type of simulation, each agent must be characterized in a fair amount of detail.

Software programs that create lists of households and persons for travel model simulations are known as population synthesizers. MTC's population synthesizer attempts to locate households described in the 2000 Decennial Census Public Micro-sample (PUMS) data (i.e., those who responded to the old "long forms" used by the Census Bureau to collect detailed household information) in such a way that when looking at the population along specific dimensions spatially (at a level of detail below which the PUMS data is reported), the aggregate sums more or less match those predicted by other Census summary tables (when synthesizing historical populations) or the land use projections made by our land use modeling tools/procedures (when forecasting populations). For example, if our land use tools project that 60 households containing 100 workers and 45 children will live in spatial unit X in the year 2035, the population synthesizer will locate 60 PUMS households in spatial unit X and will select households in such a way that, when summing across households, the number of workers is close to 100 and the number of children is close to 45.

MTC's population synthesizer "controls" (i.e., minimizes the discrepancy between the synthetic population results and the historical Census results or the land use forecasts) along the following dimensions:

- 1. Household "type", i.e. individual household unit or non-institutionalized group quarters (e.g., college dorm);
- 2. Household income category;
- 3. Age of the head of household;
- 4. Number of people in the household;
- 5. Number of children under age 17 in the household;
- 6. Number of employees in the household; and,
- 7. Number of units in the household's physical dwelling (one or more than one, as in an apartment building).

#### Travel Model

Travel models are frequently updated. As such, a bit of detail as to which version of a given travel model is used for a given analysis is useful. The current analysis uses MTC's *Travel Model One* (version 0.6),

released in July 2016, calibrated to year 2000 conditions and validated against year 2000, 2005, 2010 and 2015 conditions<sup>1</sup>.

Travel Model One is of the so-called "activity-based" archetype. The model is a partial agent-based simulation in which the agents are the households and people who reside in the Bay Area. The simulation is partial because it does not include the simulation of individual behavior of passenger, commercial, and transit vehicles on roadways and transit facilities (though the model system does simulate the behavior of aggregations of vehicles and transit riders). In regional planning work, the travel model is used to simulate a typical weekday – when school is in session, the weather is pleasant, and no major accidents or incidents disrupt the transportation system.

The model system operates on a synthetic population that includes households and people representing each actual household and person in the nine-county Bay Area – in both historical and prospective years. Travelers move through a space segmented into "travel analysis zones" and, in so doing, use the transportation system. The model system simulates a series of travel-related choices for each household and for each person within each household. These choices are as follows (organized sequentially):

- 1. Usual workplace and school location Each worker, student, and working student in the synthetic population selects a travel analysis zone in which to work or attend school (or, for working students, one zone to work and another in which to attend school).
- 2. Household automobile ownership Each household, given its location and socio-demographics, as well as each member's work and/or school locations (i.e., given the preceding simulation results), decides how many vehicles to own.
- 3. Daily activity pattern Each household chooses the daily activity pattern of each household member, the choices being (a) go to work or school, (b) leave the house, but not for work or school, or (c) stay at home.
- 4. Work/school tour<sup>4</sup> frequency and scheduling Each worker, student, and working student decides how many round-trips they will make to work and/or school and then schedules a time to leave for, as well as return home from, work and/or school.
- 5. Joint non-mandatory<sup>5</sup> tour frequency, party size, participation, destination, and scheduling Each household selects the number and type (e.g., to eat, to visit friends) of "joint" (defined as two or more members of the same household traveling together for the duration of the tour) non-mandatory (for purposes other than work or school) round trips in which to engage, then

Plan Bay Area 2040

<sup>&</sup>lt;sup>1</sup> Additional information is available here: <a href="http://analytics.mtc.ca.gov/foswiki/Main/Development">http://analytics.mtc.ca.gov/foswiki/Main/Development</a>.

<sup>&</sup>lt;sup>2</sup> An interactive map of these geographies is available here: http://analytics.mtc.ca.gov/foswiki/Main/TravelModelOneGeographies.

<sup>&</sup>lt;sup>3</sup> These "choices", which often are not really choices at all (the term is part of travel model jargon), are simulated in a random utility framework – background information is available here: https://en.wikipedia.org/wiki/Choice modelling.

<sup>&</sup>lt;sup>4</sup> A "tour" is defined as a round trip from and back to either home or the workplace.

<sup>&</sup>lt;sup>5</sup> Travel modeling practice use the term "mandatory" to describe work and school travel and "non-mandatory" to refer to other types of travel (e.g., to the grocery store); we use this jargon as well to communicate efficiently with others in our space. We neither assume nor believe that all non-work/school-related travel is non-mandatory or optional.

- determines which members of the household will participate, where, and at what time the tour (i.e., the time leaving and the time returning home) will occur.
- 6. Non-mandatory tour frequency, destination, and scheduling Each person determines the number and type of non-mandatory (e.g., to eat, to shop) round trips to engage in during the model day, where to engage in these tours, and at what time to leave and return home.
- 7. Tour travel mode The tour-level travel mode choice (e.g., drive alone, walk, take transit) decision is simulated separately for each tour and represents the best mode of travel for the round trip.
- 8. Stop frequency and location Each traveler or group of travelers (for joint travel) decide whether to make a stop on an outbound (from home) or inbound (to home) leg of a travel tour, and if a stop is to be made, where the stop is made, all given the round trip tour mode choice decision.
- 9. Trip travel model A trip is a portion of a tour, either from the tour origin to the tour destination, the tour origin to a stop, a stop to another stop, or a stop to a tour destination. A separate mode choice decision is simulated for each trip; this decision is made with awareness of the prior tour mode choice decision.
- 10. Assignment Vehicle trips for each synthetic traveler are aggregated into time-of-day-specific matrices (i.e., tables of trips segmented by origin and destination) that are assigned via the standard static user equilibrium procedures to the highway network. Transit trips are assigned to time-of-day-specific transit networks.

The *Travel Model One* system inherits without significant modification the representation of interregional and commercial vehicle travel from MTC's previous travel model system (commonly referred to as BAYCAST or BAYCAST-90). Specifically, commercial vehicle demand is represented using methods developed for Caltrans and Alameda County as part of the Interstate 880 Intermodal Corridor Study conducted in 1982 and the Quick Response Freight Manual developed by the United States Department of Transportation in 1996. When combined, these methods estimate four classes of commercial travel, specifically: "very small" trucks, which are two-axle/four-tire vehicles; "small" trucks, which are two-axle/six-tire vehicles; "medium" trucks, which are three-axle vehicles; and, "combination" trucks, which are truck/trailer combinations with four or more axles.

Reconciling travel demand with available transportation supply is particularly difficult near the boundaries of planning regions because little is assumed to be known (in deference to efficiency – the model must have boundaries) about the land development patterns – the primary driver of demand – or supply details beyond these boundaries. The typical approach to representing this interregional travel is to first estimate the demand at each location where a major transportation facility intersects the boundary and to then distribute this demand to locations either within the planning region (which results in so-called "internal/external" travel) or to other boundary locations ("external/external" travel). MTC uses this typical approach and informs the process with Census journey-to-work flows (from the 2000 Decennial Census, specifically), which are allocated via simple method to represent flows to and from MTC's travel analysis zones and 21 boundary locations, as well as the flows between boundary locations.

The travel of air passengers to and from the Bay Area's airports is represented with static (across alternatives), year-specific vehicle trip tables. These trip tables are based on air passenger survey data

collected in 2006 and planning information developed as part of MTC's Regional Airport Planning Study<sup>6</sup>. Similarly, the travel of high speed rail passengers to and from the Bay Area's expected high speed rail stations is represented with static (across alternatives), year-specific vehicle trip tables. The high speed rail demand estimates are derived from the California High Speed Rail Authority's 2016 Business Plan<sup>7</sup>.

#### Vehicle Emissions Model

The MTC travel model generates spatially- and temporally-specific estimates of vehicle usage and speed for a typical weekday. This information is then input into an emissions model to estimate emitted criteria pollutants as well as emitted carbon dioxide (used as a proxy for all greenhouse gases). For the current analysis, MTC used the EMFAC 2014 version of the California Air Resources Board emissions factor software.8

## **Chapter 2: Input Assumptions**

In total, 12 scenarios were simulated. Selected results are presented and discussed in the remainder of the document. Four *categories* of scenarios are included, as follows: historical, no action, planned action, and alternative actions. Historical scenarios are labeled by their year and include Year 2005 and Year 2015. The no action alternative is referred to as "No Project"; No Project simulations were performed for a 2040 forecast year. The planned action is referred to as the "Proposed Plan" (often abbreviated as "Plan") alternative; Proposed Plan Simulations were performed for 2020, 2030, 2035, and 2040. Three separate alternative scenarios are included, and are labeled "Main Streets", "Big Cities", and "Environment, Equity, and Jobs" ("EEJ"). Year 2040 simulations were conducted for each of these alternatives. The various simulation years serve different purposes: historical years demonstrate the model's ability to adequately replicate reality and provide the reader data for a familiar scenario; the California Air Resources Board established greenhouse gas targets for 2020 and 2035; the transportation plan, as guided by federal regulations, extends to 2040; and, air quality regulations require a 2030 simulation.

The above scenarios differ across four dimensions, namely: land use, roadway supply, transit supply, and prices. By land use, we mean the locations of households and jobs (of different types). Roadway supply is the physical network upon which automobiles, trucks, transit vehicles, bicycles, and pedestrians travel. Transit supply refers to the facilities upon which public transit vehicles travel (the roadway, along rail lines, ferry routes, and other dedicated infrastructure), as well as the stop locations, routes, and frequency of transit service. Prices include the monetary fees users are charged to board transit vehicles, cross bridges, operate and park private vehicles, and use express (also known as high occupancy toll) lanes.

In the remainder of this chapter, each of the six scenarios (the rows in Table 1) are discussed, organized by the above four dimensions; additional notes on "other assumptions" concludes the section. This organization should allow the reader to compare the input assumptions across scenarios.

<sup>&</sup>lt;sup>6</sup> Additional information is available here: <a href="http://mtc.ca.gov/our-work/plans-projects/economic-vitality/regional-airport-plan">http://mtc.ca.gov/our-work/plans-projects/economic-vitality/regional-airport-plan</a>.

<sup>&</sup>lt;sup>7</sup> Additional information is available here: <a href="http://hsr.ca.gov/docs/about/business">http://hsr.ca.gov/docs/about/business</a> plans/2016 BusinessPlan.pdf.

<sup>&</sup>lt;sup>8</sup> Additional information is available here: http://www.arb.ca.gov/msei/msei.htm.

<sup>&</sup>lt;sup>9</sup> Details of this "validation" process are available here: <a href="http://analytics.mtc.ca.gov/foswiki/Main/Development">http://analytics.mtc.ca.gov/foswiki/Main/Development</a>.

Table 1: Simulations by Year and Alternative

Altanopation	Simulation Year								
Alternative	2005	2015	2020	2030	2035	2040			
Historical	✓	✓							
No Project			✓		✓	✓			
Proposed Plan			✓	✓	✓	✓			
Main Streets			✓		✓	✓			
Big Cities			✓		✓	✓			
Environment, Equity, and Jobs			✓		✓	✓			

#### Land Use

Additional information regarding the land development patterns is available in the companion supplementary report, *Summary of Predicted Land Use Responses*. Here, we provide a handful of details regarding the transformation of these land use inputs into the information needed by the travel model.

Prior to executing the travel model, the land development inputs provided by ABAG (control totals) and the UrbanSim model (distribution details) are run through the MTC population synthesizer as described above. The journey from control totals through UrbanSim and through the population synthesizer introduces very minor inconsistencies between the ABAG-estimated regional control totals, which are carried through UrbanSim, and the totals implied by the synthetic population. These inconsistencies are presented in Table 2.

Table 2: Demographic Statistics of Control and Simulated Populations

			House	eholds	Population			
Alternative	Year	ABAG Re	sults	Synthetic	Percent	ABAG	Synthetic	Percent
		Households	Group Quarters	Population	Difference <sup>†</sup>	Results	Population	Difference
Historical	2015	2,760,000	133,000	2,875,000	-0.6%	7,571,000	7,571,000	0.0%
No Project	2040	3,427,000	176,000	3,579,000	-0.7%	9,628,000	9,567,000	-0.6%
Proposed Plan	2040	3,427,000	176,000	3,579,000	-0.7%	9,628,000	9,561,000	-0.7%
Main Streets	2040	3,427,000	176,000	3,579,000	-0.7%	9,628,000	9,563,000	-0.7%
Big Cities	2040	3,427,000	176,000	3,579,000	-0.7%	9,628,000	9,554,000	-0.8%
EEJ	2040	3,427,000	176,000	3,579,000	-0.7%	9,628,000	9,559,000	-0.7%

<sup>† –</sup> Individuals living in group quarters are considered individual households in the synthetic population and, subsequently, the travel model.

Plan Bay Area 2040 Page | 7

A key function of the population synthesizer is to identify each member of the representative populous with one of eight "person type" labels. Each person in the synthetic population is identified as a full-time worker, part-time worker, college student, non-working adult, retired person, driving-age student, non-driving-age student, or child too young for school. The travel model relies on these person type classifications, along with myriad other variables, to predict behavior.

Figure 1 shows the distribution of person types for the historical scenarios and the Proposed Plan alternative, from years 2005 to 2040. Interesting aspects of these distributions, which are driven by assumptions embedded in ABAG's regional forecast, are as follows:

- The share of full-time workers peaks in 2015;
- The share of retired workers steadily increases from 2005 to 2040; and,
- The person type shares are effectively identical.

Figure 2 shows the distribution of person types across the five forecast year alternatives for year 2040.

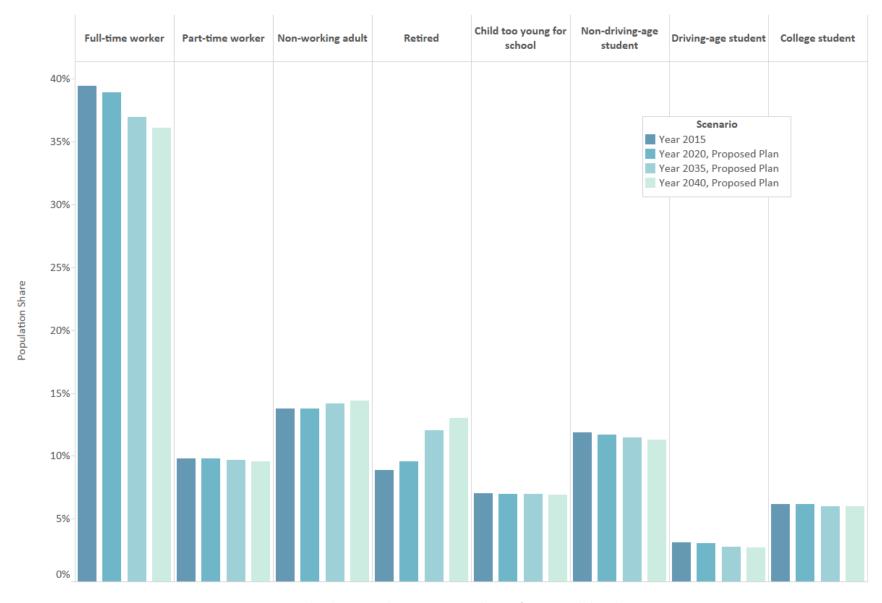


Figure 1: Historical and Forecasted Person Type Distributions for Proposed Plan Alternative

Plan Bay Area 2040 Page | 9

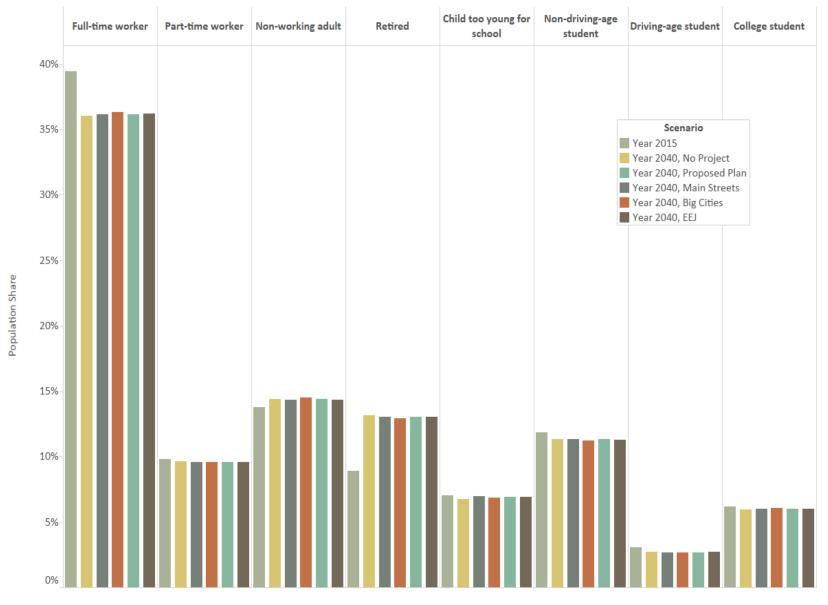


Figure 2: Year 2040 Person Type Distributions

### **Roadway Supply**

The historical scenarios for 2005 and 2015 have a representation of roadways that reflect infrastructure that was in place in 2005 and 2015.

The No Project alternative includes projects that are either in place in 2016 or are "committed" per MTC policy. The Proposed Plan alternative includes the roadway projects included in the transportation investment strategy, which is discussed in detail elsewhere.

The Main Streets and Big Cities alternative roadway projects were detailed to MTC's Planning Committee in May 2016<sup>10</sup>.

The Environment, Equity, and Jobs alternative starts with the No Project alternative roadway network and then adds the Proposed Plan alternative's bus rapid transit (BRT) infrastructure and the Columbus Day Initiative intelligent transportation systems scheme. No other uncommitted roadway projects are included in the EEJ alternative.

A graphical depiction of the changes in the roadway network is presented in Figure 3 below. The chart shows the change in lane-miles (e.g., a one-mile segment of a four-lane road is four lane-miles) available to automobiles in year 2040 relative to year 2015. San Francisco County shows a decrease in lane-miles, as some roadway segments are converted to dedicated bus ways. Figure 4 shows the change in lane-miles over time for the Proposed Plan alternative.

 $<sup>^{10}</sup>$  For additional details, please see <u>https://mtc.legistar.com/View.ashx?M=F&ID=4446887&GUID=31890CF7-8A5A-4A54-BA45-4466DEF7831B.</u>

### Roadway Lane Miles by County

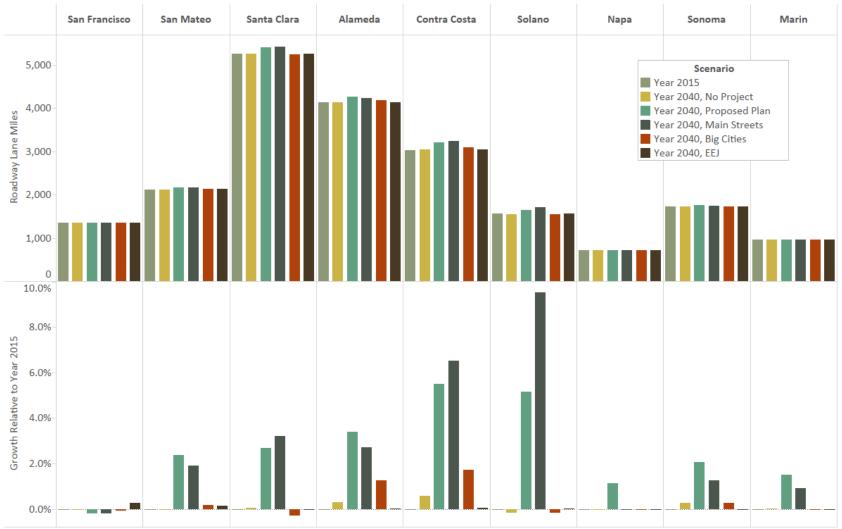


Figure 3: Year 2040 Growth in Roadway Lane Miles Available to Automobiles Relative to 2015

### Roadway Lane Miles by County



Figure 4: Growth in Roadway Lane Miles Available to Automobiles for Proposed Plan Alternative

### **Transit Supply**

The historical scenarios for 2005 and 2015 reflect service in these years.

The No Project alternative begins with 2015 service levels and adds projects that are committed per MTC policy. The Proposed Plan alternative begins with 2015 service levels and adds both the committed projects as well as those included in the transportation investment strategy.

The Main Streets and Big Cities alternative transit projects were detailed to MTC's Planning Committee in May 2016<sup>11</sup>.

The Environment, Equity and Jobs alternative begins with the Proposed Plan transit network and increases transit service frequency in some suburban areas.

A graphical depiction of these changes in transit service is presented in Figure 5 below. The chart shows the change in seat-miles (e.g., a one-mile segment of a bus with 40 seats is 40 seat-miles) in year 2040 compared to year 2015 across alternatives. Figure 6 shows the change in seat-miles over time for the Proposed Plan Alternative.

<sup>11</sup> Ibid.	
---------------------	--

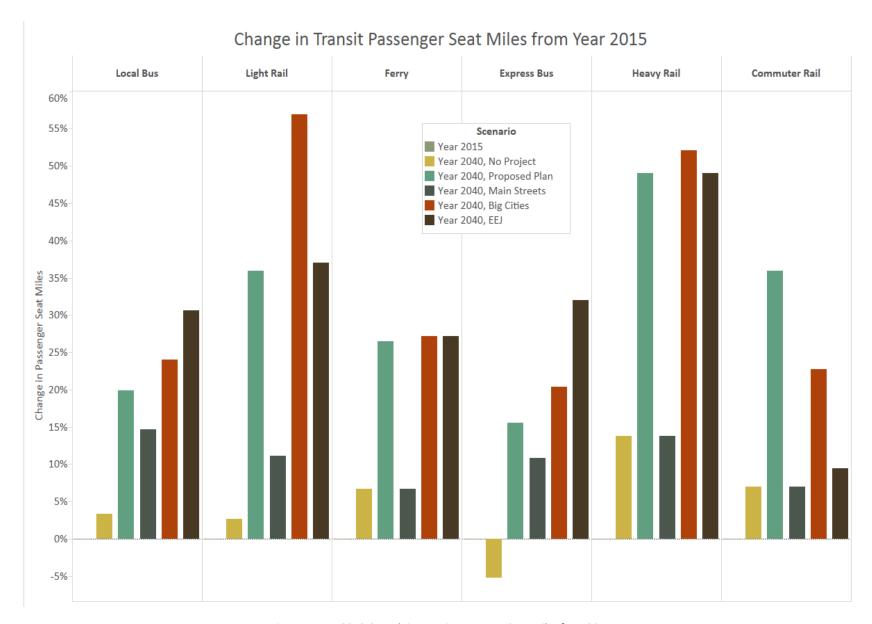


Figure 5: Year 2040 Growth in Transit Passenger Seat Miles from 2015

### Change in Transit Passenger Seat Miles from Year 2015

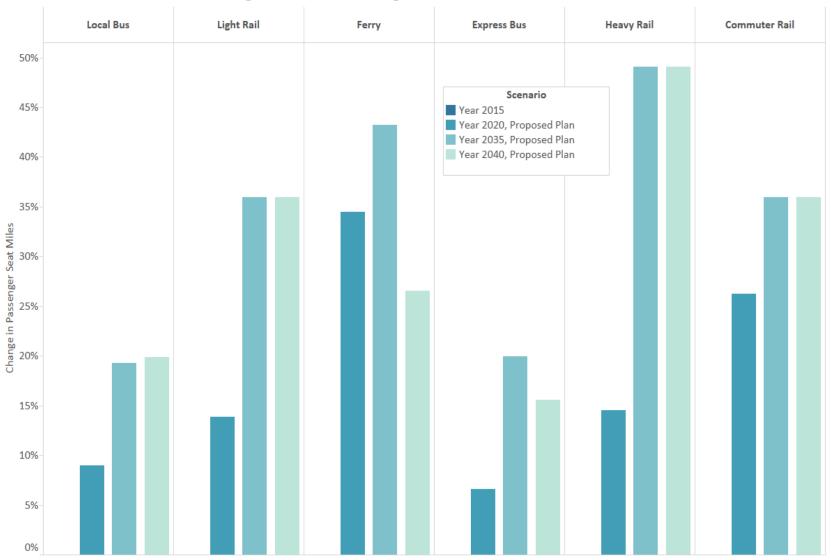


Figure 6: Year 2040 Growth in Transit Passenger Seat Miles from 2015 for Proposed Plan

#### **Prices**

The travel model system includes probabilistic models in which travelers select the best travel mode (e.g., automobile, transit, bicycle, etc.) for each of their daily tours (round trips) and trips. One consideration of this choice is the trade-off between saving time and saving money. For example, a traveler may have two realistic options for traveling to work: (i) driving, which would take 40 minutes (round trip) and cost \$10 for parking; or, (ii) taking transit, which would take 90 minutes (round trip) and cost \$4 in bus fare (\$2 each way). The mode choice model structure, as estimated in the early 2000s, includes coefficients that dictate how different travelers in different contexts make decisions regarding saving time versus saving money. These model coefficients value time in units consistent with year 2000 dollars, i.e. the model itself – not an exogenous input to the model – values time relative to costs in year 2000 dollars. Because re-estimating model coefficients is "expensive" (in terms of staff time and/or consultant resources), it is done infrequently, which, in effect, "locks in" the dollar year in which prices are input to the travel model. To use the model's coefficients properly, all prices must be input in year 2000 dollars. In the remainder of this document, prices are presented both in (close to) current year dollars, to give the reader an intuitive sense as to the scale of the input prices, as well as year 2000 dollars, which are the units required by the model coefficients.

Six different types of prices are explicitly represented in the travel model: (i) bridge tolls; (ii) express lane tolls; (iii) transit fares; (iv) parking fees; (v) perceived automobile operating cost and gas taxes; and (vi) cordon tolls. A brief discussion on how the model determines each synthetic traveler's value of time is presented next, after which the input assumptions across each of these price categories are presented.

#### Value of Time

The model coefficients that link the value of time with the other components of decision utilities remain constant between the baseline and forecast years, with the one exception of the coefficients on travel cost. These coefficients are a function of each synthetic individual's value of time, a number drawn, in both the historical and forecast year simulations, from one of four log-normal distributions (see Figure 7). The means of these distributions are a function of each traveler's household income. The value of time for children in a household is equal to two-thirds that of an adult. The means and shapes of these distributions remain constant across forecast years and scenarios.

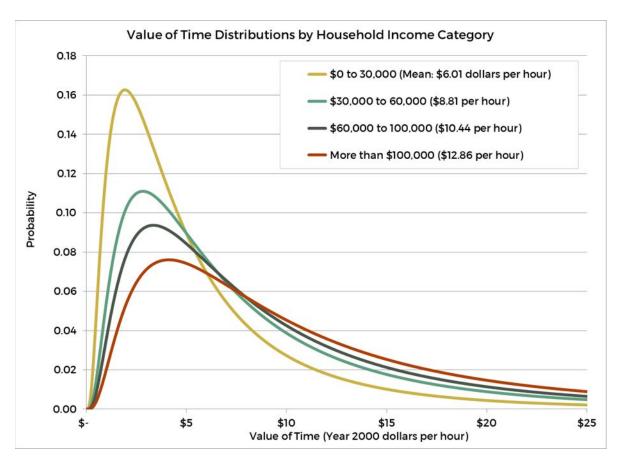


Figure 7: Value of Time Distribution by Household Income

#### **Bridge Tolls**

The bridge tolls assumed in the year 2015 baseline scenario are shown below in Table 3. Please note that Table 3 includes the price of tolls in year 2015 expressed in both year 2000 and year 2015 dollars.

The No Project alternative assumes the toll schedule in place as of July 1, 2012<sup>12</sup>. This schedule is consistent with the year 2015 tolls presented in Table 3.

The bridge tolls assumed in the Proposed Plan, Main Streets, Big Cities and Equity, Environment, and Jobs alternatives are summarized in Table 4. Again, the price of tolls in year 2040 are expressed in year 2000 and year 2015 dollars.

<sup>&</sup>lt;sup>12</sup> Complete details are available here: <a href="http://bata.mtc.ca.gov/getting-around#/">http://bata.mtc.ca.gov/getting-around#/</a>.

Table 3: Year 2015 Common Peak Period Bridge Tolls<sup>†</sup>

Bridge		2-axle, single occupant toll		carpool* toll
	\$2000	\$2015	\$2000	\$2015
San Francisco/Oakland Bay Bridge	\$4.82	\$6.00	\$2.01	\$2.50
Antioch Bridge	\$4.02	\$5.00	\$2.01	\$2.50
Benicia/Martinez Bridge	\$4.02	\$5.00	\$2.01	\$2.50
Carquinez Bridge	\$4.02	\$5.00	\$2.01	\$2.50
Dumbarton Bridge	\$4.02	\$5.00	\$2.01	\$2.50
Richmond/San Rafael Bridge	\$4.02	\$5.00	\$2.01	\$2.50
San Mateo Bridge	\$4.02	\$5.00	\$2.01	\$2.50
Golden Gate Bridge	\$4.02	\$5.00	\$2.41	\$3.00

<sup>† –</sup> The full toll schedule includes off-peak tolls and tolls for 3- or more axle vehicles.

<sup>\* –</sup> Carpools are defined as either two-or-more- or three-or-more-occupant vehicles, depending on the bridge, and only receive a discount during the morning and evening commute periods (source: bata.mtc.ca.gov; goldengatebridge.org).

Table 4: Common Peak Period Bridge Tolls for Proposed Plan, Main Streets, Big Cities, and EEJ Alternatives $^{\dagger}$ 

Bridge		2-axle, single occupant toll		2-axle, carpool* toll		
	\$2000	\$2015	\$2000	\$2015		
San Francisco/Oakland Bay Bridge	\$5.72	\$8.00	\$2.86	\$4.00		
Antioch Bridge	\$5.01	\$7.00	\$2.50	\$3.50		
Benicia/Martinez Bridge	\$5.01	\$7.00	\$2.50	\$3.50		
Carquinez Bridge	\$5.01	\$7.00	\$2.50	\$3.50		
Dumbarton Bridge	\$5.01	\$7.00	\$2.50	\$3.50		
Richmond/San Rafael Bridge	\$5.01	\$7.00	\$2.50	\$3.50		
San Mateo Bridge	\$5.01	\$7.00	\$2.50	\$3.50		
Golden Gate Bridge	\$4.47	\$6.25	\$3.04	\$4.25		

<sup>† –</sup> The full toll schedule includes off-peak tolls and tolls for 3- or more axle vehicles.

#### **Express Lane Tolls**

MTC's travel model explicitly represents the choice of travelers to pay a toll to use an express lane (i.e., a high-occupancy toll lane) in exchange for the time savings offered by the facility relative to the parallel free lanes. To exploit this functionality, the analyst must assign a travel price by time of day and vehicle class on each express lane link in the network. To efficiently and transparently simulate the impacts of the express lanes on behavior, we segment the express lane network in the scenarios into logical segments, with each segment receiving a time-of-day-specific per mile fee. To illustrate the detail involved in this coding, Figure 8, Figure 9, Figure 10, and Figure 11 (abstractly) present the morning commute period price for the year 2040 simulations. Please note that the simulated prices are not perfectly optimal – meaning, MTC did not analyze each corridor iteratively to find the price that maximized a pre-defined operational goal. Rather, the prices are adjusted a handful of times in an attempt to keep congestion low and utilization high. Importantly, the prices are held constant over four-hour morning (6 to 10 am) and evening (4 to 7 pm) commute periods. MTC's travel model assumes that congestion is uniform over the entire four-hour commute periods. We know this is not true, but make this assumption as a simplification. The peak one-hour within the four-hour commute period would require a higher toll than those simulated in the model.

<sup>\* –</sup> Carpools are defined as either two-or-more- or three-or-more-occupant vehicles, depending on the bridge, and only receive a discount during the morning and evening commute periods (source: bata.mtc.ca.gov; goldengatebridge.org).

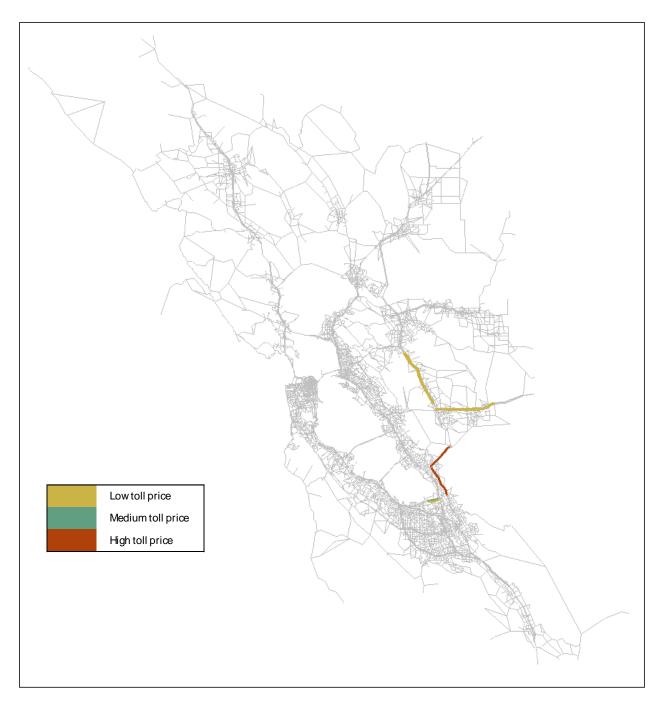


Figure 8: Morning Commute Express Lane Prices for No Project

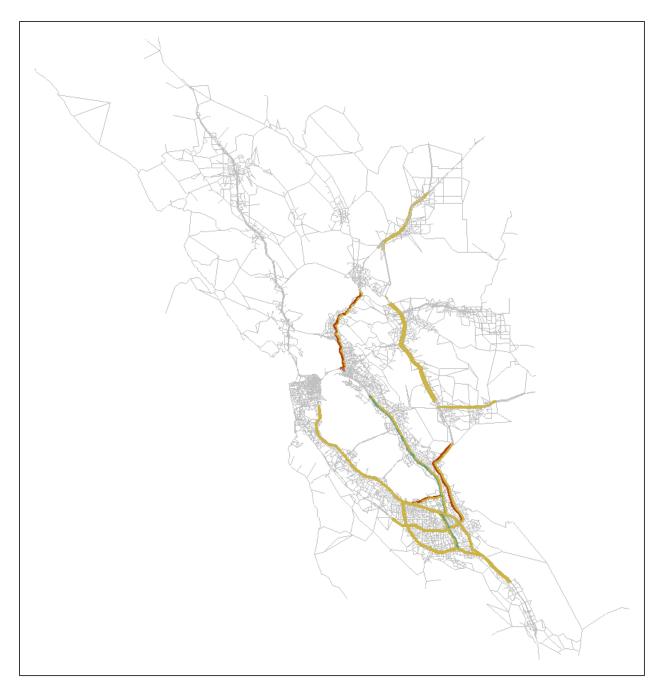


Figure 9: Morning Commute Express Lane Prices for Proposed Plan Alternative

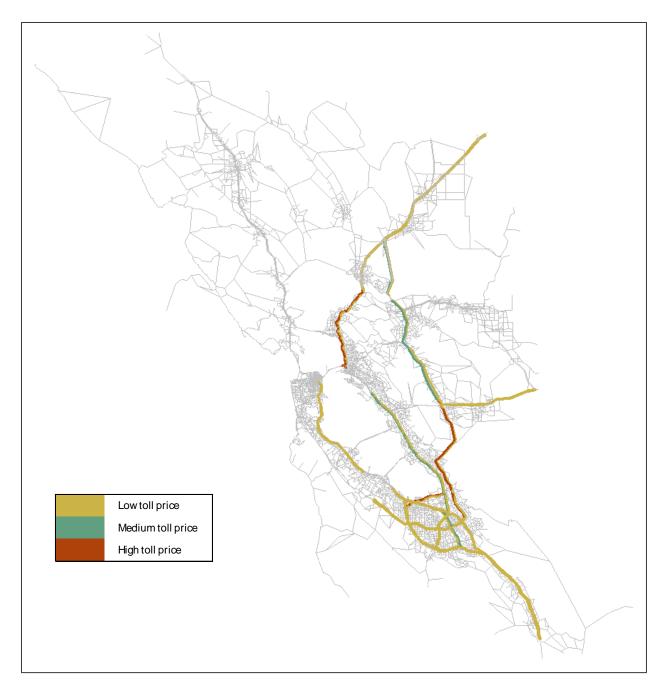


Figure 10: Morning Commute Express Lane Prices for Main Streets Alternative

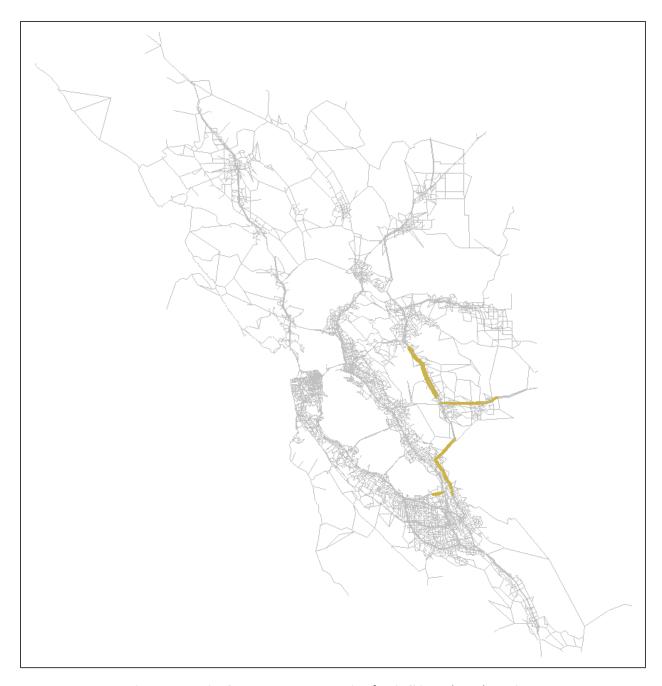


Figure 11: Morning Commute Express Lane Prices for Big Cities and EEJ Alternatives

#### **Transit Fares**

The forecast year transit networks pivot off a year 2015 baseline network, i.e. the alternatives begin with 2015 conditions and add/remove service to represent the various alternatives. The transit fares in 2015 are assumed to remain constant (in real terms) in all of the forecast years. We are therefore explicitly assuming that transit fares will keep pace with inflation and that transit fares will be as expensive in the forecast year as they are today, relative to parking prices, bridge tolls, etc. As a simplification, we assume travelers pay the cash fare to ride each transit service. Table 5 includes fare prices in year 2015 expressed in both year 2000 and year 2015 dollars (i.e., the table does not include information about the cost of taking transit in the year 2000).

Table 5: Year 2015 Common Transit Fares

	Base fare	
Operator	\$2000	\$2015
San Francisco Municipal Transportation Agency (Muni)	\$1.57	\$2.25
Alameda/Contra Costa Transit (AC Transit) – Local buses	\$1.47	\$2.10
Santa Clara Valley Transportation Authority (VTA) – Local buses	\$1.40	\$2.00
Santa Clara Valley Transportation Authority (VTA) – Express buses	\$2.80	\$4.00
San Mateo County Transit (SamTrans) – Local buses	\$1.40	\$2.00
Golden Gate Transit – Marin County to San Francisco Service	\$3.67	\$5.25
County Connection (CCCTA)	\$1.40	\$2.00
Tri-Delta Transit	\$1.40	\$2.00
Livermore Amador Valley Transit Authority (Wheels, LAVTA)	\$1.40	\$2.00

Note: this is a sample, rather than an exhaustive list, of Bay Area transit providers and fares.

#### **Parking Prices**

The travel model segments space into travel analysis zones (TAZs). Simulated travelers move between TAZs and, in so doing, burden the transportation network. Parking costs are applied at the TAZ-level: travelers going to zone X in an automobile must pay the parking cost assumed for zone X.

The travel model uses hourly parking rates for daily/long-term (those going to work or school) and hourly/short-term parkers. The long-term hourly rate for daily parkers represents the advertised monthly parking rate, averaged for all lots in a given TAZ, scaled by 22 days per month, then scaled by 8

hours per day; the short-term hourly rate is the advertised hourly rate – generally higher than the rate daily parkers pay – averaged for all lots in a given TAZ. Priced parking in the Bay Area generally occurs in greater downtown San Francisco, downtown Oakland, Berkeley, downtown San Jose, and Palo Alto.

When forecasting, we assume that parking prices change over time per a simple model: parking cost increases linearly with employment density. Across the scenarios, therefore, the parking charges vary with employment density.

#### Perceived Automobile Operating Cost and Gas Tax

When deciding between traveling in a private automobile or on a transit vehicle (or by walking, bicycling, etc.), MTC assumes travelers consider the cost of operating and maintaining, but not owning and insuring, their automobiles. The following three inputs are used to determine the perceived automobile operating cost: average fuel price, average fleet-wide fuel economy, and non-fuel related operating and maintenance costs.

In an effort to improve consistency among regional planning efforts across the state, the Regional Targets Advisory Committee (formed per Senate Bill 375) recommended that California's metropolitan planning organizations (MPOs) use consistent assumptions for fuel price and for the computation of automobile operating cost in long range planning. Using forecasts generated by the United States Department of Energy (DOE) in the summer of 2013 (and expressed in year 2010 dollars), the MPOs agreed <sup>13</sup> to procedures to consistently estimate forecast year fuel and non-fuel-related prices. The average fleet-wide fuel economy implied by the EMFAC 2014 software is used to represent the average fleet-wide fuel economy. A summary of our assumptions are presented below in Table 6. Note that the prices in Table 6 are presented in year 2015 (i.e., current year) dollars, year 2010 dollars (the units used in the above referenced documentation), and year 2000 dollars (units of the travel model).

In all of the year 2040 scenarios save the No Project, a regional gas tax of 10 cents per gallon (\$2015 dollars) is assumed.

\_

<sup>&</sup>lt;sup>13</sup> Please see the memorandum titled "Automobile Operating Cost for the Second Round of Sustainable Communities Strategies" dated October 13, 2014.

Table 6: Perceived Automobile Operating Cost Calculations

	Analysis Year	
Measure	2010	2040
Average fuel price (Year 2000 dollars per gallon)	\$2.51	\$4.21
Average fuel price (Year 2010 dollars per gallon)	\$3.17	\$5.26
Average fuel price (Year 2015 dollars per gallon)	\$3.61	\$6.06
EMFAC-implied fuel economy (miles per gallon)	20.10	42.36
Non-fuel-related operating cost (\$2000 per mile)	\$0.04	\$0.07
Non-fuel-related operating cost (\$2010 per mile)	\$0.05	\$0.09
Non-fuel-related operating cost (\$2015 per mile)	\$0.06	\$0.10
Perceived automobile operating cost (\$2000 per mile) †	\$0.17	\$0.17
Perceived automobile operating cost (\$2010 per mile) †	\$0.21	\$0.22
Perceived automobile operating cost (\$2015 per mile) †	\$0.24	\$0.24

<sup>† –</sup> Sum of the fuel-related operating cost (fuel price divided by fuel economy) and non-fuel-related operating cost.

#### **Cordon Tolls**

The Proposed Plan, Big Cities and EEJ scenarios include a cordon toll in San Francisco. The scheme requires all vehicles to pay a \$6 (in 2015 dollars) fee to enter or leave the greater downtown San Francisco area during the evening commute period. The cordoned area is bounded by Laguna Street to the west, 18<sup>th</sup> Street to the south, and the San Francisco Bay to the north and east.

### Other Key Assumptions

Technology currently allows large numbers of Bay Area residents to work at home. In the forecast years, MTC assumes the trend of workers working at home revealed in Census data from 1980 through 2014 will continue through 2040. Figure 12 presents the historical data, the trend, and the MTC forecasts. These telecommuting assumptions are the same across all year 2040 scenarios, including the No Project.

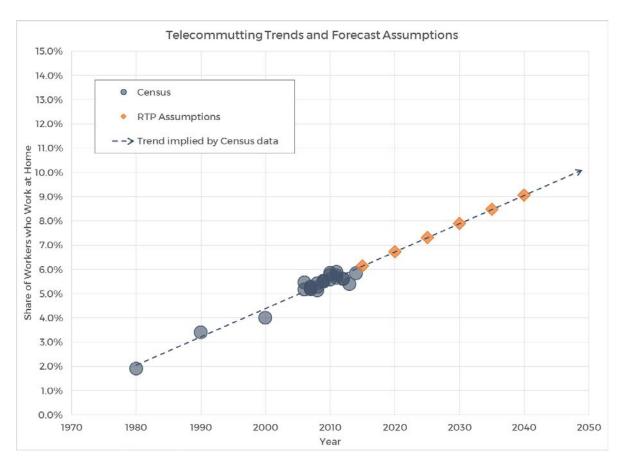


Figure 12: Work at Home Observations, Trends and Forecasts

## **Chapter 3: Key Results**

Selected travel model results across a variety of dimensions are summarized and discussed here. The presented results are not exhaustive and are intended only to give the reader a general sense of the expected behavioral changes in response to differing input assumptions across scenarios.

### Performance Targets and Equity Analysis

The purpose of this document is to describe the response of travelers to the projects and policies implemented in the scenarios described in the previous section. Information from the travel model is also used to help assess the performance of each of the scenarios per agency-adopted targets. This information is described in MTC's May 2016 Planning Committee memorandum<sup>14</sup>.

Information from the travel model also is used to analyze how different populations are impacted by the investments and policies included in each alternative. This information is described in MTC's May 2016 Planning Committee memorandum<sup>15</sup>.

<sup>&</sup>lt;sup>14</sup> Available here: http://mtc.legistar.com/gateway.aspx?M=F&ID=a78d1547-7db3-4dd2-afdb-2d14fe3aec71.pdf <sup>15</sup> Ibid.

### Automobile Ownership

Figure 13 presents the automobile ownership rates across the four scenarios in the year 2040 simulations as well as year 2015. The differences across scenarios are not dramatic. A key finding is the general increase in zero automobile households in the Proposed Plan, Big Cities and EEJ scenarios.

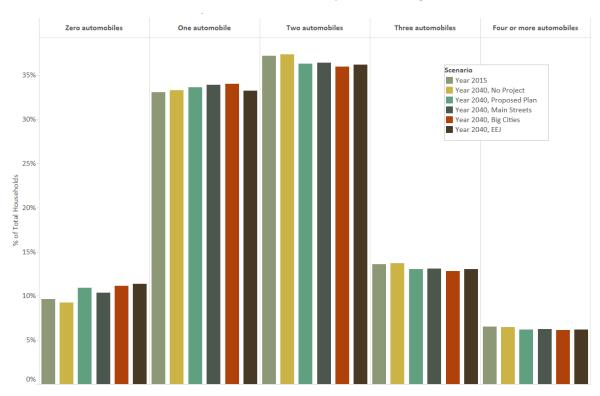


Figure 13: Year 2040 Automobile Ownership Results

### **Activity Location Decisions**

Figure 14 and Figure 15 present the average trip distance by travel mode for all travel and for trips on work tours, respectively. The key finding here is that the Big Cities scenario brings activities slightly closer together, when compared to the 2015 baseline.

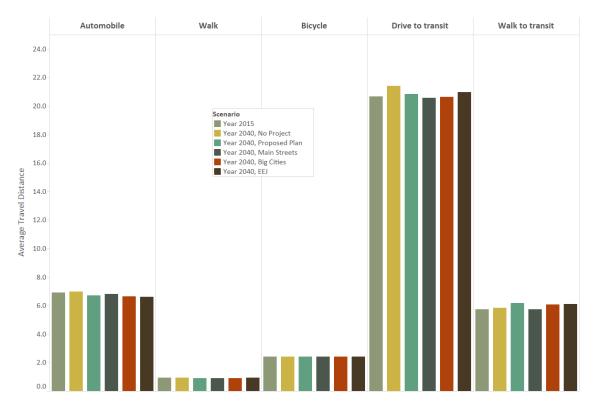


Figure 14: Year 2040 Average Trip Distance

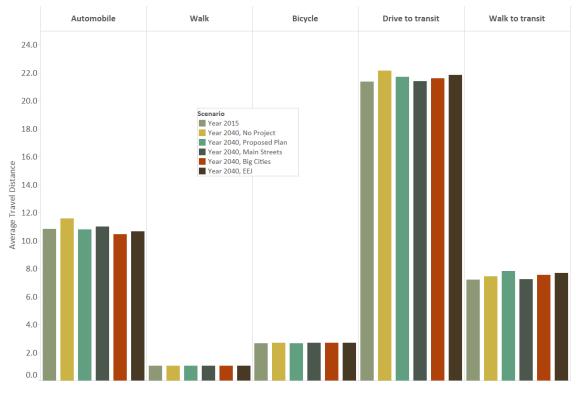


Figure 15: Year 2040 Average Trip Distance for Travel on Work Tours

#### Travel Mode Choice Decisions

The means by which a traveler gets from point A to point B is referred to as the travel mode. Within MTC's representation of travel behavior, five automobile-based modal options are considered, specifically:

- traveling alone in a private automobile and opting not to pay to use an express lane ("single occupant, no HOT"), an option only available to those in households who own at least one automobile;
- traveling alone in a private automobile and opting to pay to use an express lane ("single occupant, pay to use HOT"), an option only available to those who both own a car and whose journey would benefit from using the express lane facility (e.g., this option is not available to those driving through a residential neighborhood to drop a child at school);
- traveling with one passenger in a private automobile and opting not to pay to use an express lane ("two occupants, no HOT) (these travelers can use carpool lanes for which they are eligible), an option available to all households;
- traveling with one passenger in a private automobile and opting to pay to use an express lane
   ("two occupants, pay to use HOT"), an option available to all households provided they would
   benefit from using an express lane (if the express lane facility which benefits travelers allows
   two-occupant vehicles to travel for free, than these travelers are categorized as "two occupants,
   no HOT"); and,
- traveling with two or more passengers in a private automobile ("three-or-more occupants") –
  these travelers are allowed to travel for free on express lane facilities across all the scenarios (as
  well as carpool facilities).

The travel model explicitly considers numerous non-automobile options which are collapsed in these summaries into the following four options: transit, getting to and from by foot ("walk to transit"); transit, getting to or from in an automobile ("drive to transit"); walk; and, bicycle.

Figure 16 and Figure 17 present the share of trips made by various travel modes. Figure 16 shows shares of travel in automobiles by occupancy category as well as by willingness to pay to use an express lane. Overall, mode shares shift slightly towards transit in the four project scenarios compared with a slight shift towards auto travel in the No Project scenario. Figure 17 presents companion results for non-automobile travel modes, including public transit, walking, and bicycling. Here, we see a slight increase in walk-to-transit in the Big Cities and EEJ scenarios, which reflects the scenarios' increase in transit service and increasingly efficient land development patterns.

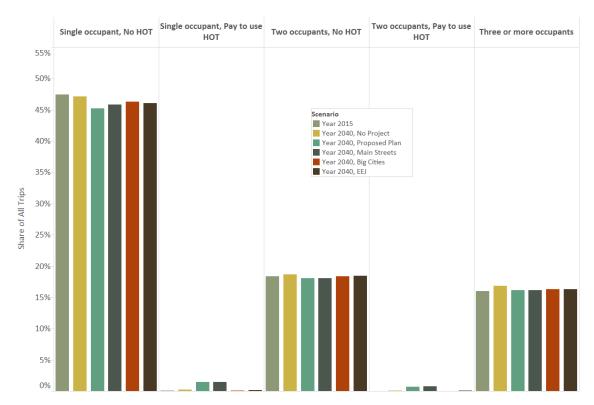


Figure 16: Year 2040 Automobile Mode Shares for All Travel

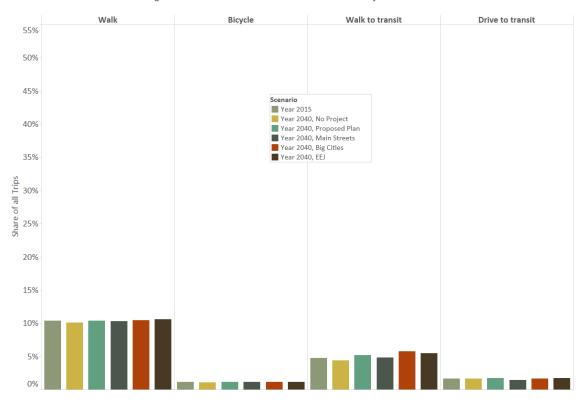


Figure 17: Year 2040 Non-Automobile Mode Shares for All Travel

#### Aggregate Transit Demand Estimates

Bay Area residents choosing to travel by transit are explicitly assigned to a specific transit route. As a means of organizing the modeling results, MTC groups transit lines into the following technology-specific categories:

- **Local bus**: standard, fixed-route bus service, of the kind a traveler may take to and from a neighborhood grocery store or to work, as well as so-called "bus rapid transit" service.
- **Express bus**: longer distance service typically provided in over-the-road coaches. Golden Gate Transit, for example, provides express bus service between Marin County and Downtown San Francisco.
- **Light rail**: represented in the Bay Area by San Francisco's Muni Metro and streetcar services (F-Market and E-Caltrain), as well as Santa Clara Valley Transportation Authority's light rail service.
- Heavy rail: another name for the Bay Area Rapid Transit (BART) service.
- Commuter rail: longer distance rail service typically operating in dedicated right-of-way, including Caltrain, Sonoma-Marin Area Rail Transit (SMART), Amtrak's Capitol Corridor, and Altamont Commuter Express.

Figure 18 presents the estimates of transit boardings by these categories on the typical weekday simulated by the travel model. Ridership increases from about 2.3 million daily boardings in 2015 to over 3 million daily boardings in all project scenarios, and over 3.4 million boardings in the 2040 Big Cities scenario.

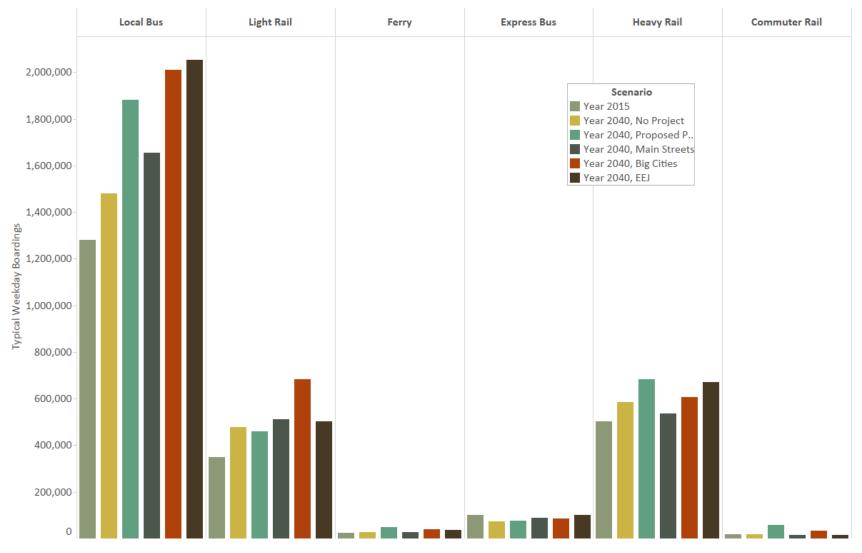


Figure 18: Year 2040 Typical Weekday Transit Boardings by Technology

#### Roadway Utilization and Congestion Estimates

Trips made by automobile are first aggregated into matrices identifying each trip's origin and destination, and then "assigned" to a representation of the Bay Area's roadway network. The assignment process iteratively determines the shortest path between each origin-destination pair, shifting some number of trips to each iteration's shortest path, until the network reaches a certain level of equilibrium – defined as a state in which travelers cannot change to a lower "cost" route (where cost includes monetary and non-monetary (time) expenditures). Several measures of interest are generated by the assignment process, including vehicle miles traveled, delay, and average travel speed.

Please note that MTC maintains three separate estimates of the quantity of vehicle miles traveled (VMT), as follows:

- (1) the quantity assigned directly to the highway network;
- (2) the quantity (1) plus so-called "intra-zonal" VMT (i.e., travel that occurs at a geographic scale finer than the travel model's network representation), which is computed off-line; and,
- (3) the quantity (2) adjusted to match the VMT the California Air Resources Board (CARB) believes takes place in the Bay Area (a number slightly higher than MTC's estimate).

In this document, the VMT identified as (1) in the above list is presented.

Figure 19 first segments VMT into five time periods and then scales the VMT by the number of hours in each time period. The result is the intensity of VMT by time of day as well as the increase in VMT from 2015 to 2040. Overall, VMT varies only slightly across the year 2040 alternatives, with the Big Cities and EEJ scenarios having the lowest VMT.

Figure 20 presents the average freeway speed across scenarios. Looking at the speeds during the morning and evening commute periods, we see a reduction in speed (or, said another way, an increase in congestion) from the year 2015 scenario to the year 2040 No Project scenario. Each of the alternatives improves freeway speeds.

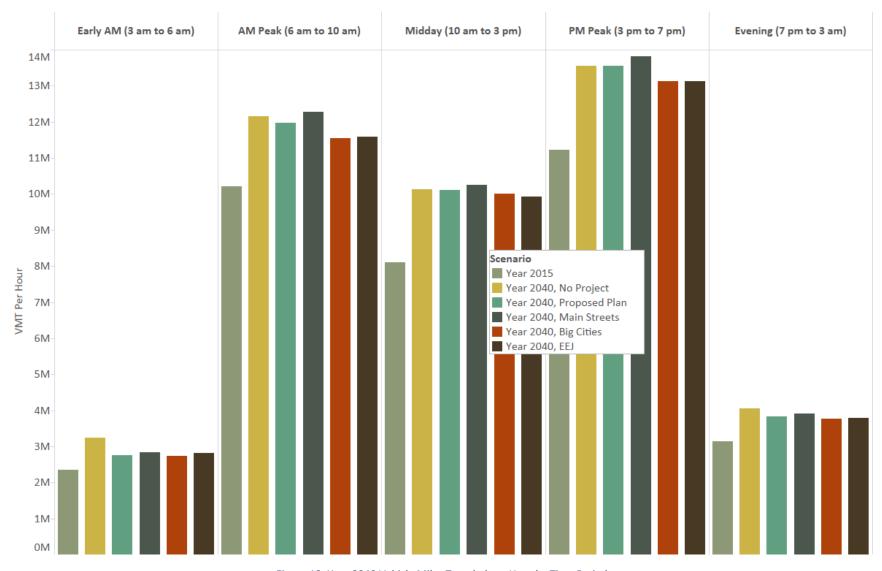


Figure 19: Year 2040 Vehicle Miles Traveled per Hour by Time Period

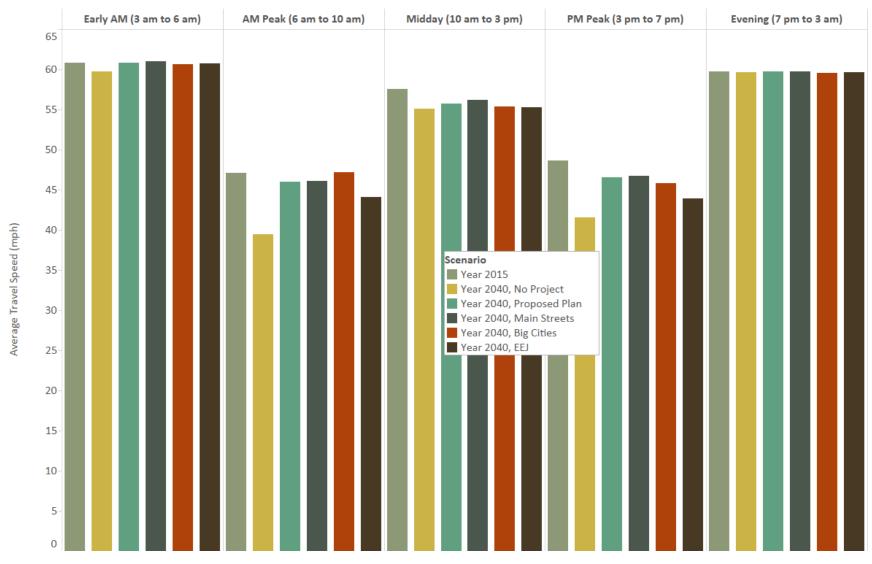


Figure 20: Year 2040 Average Vehicle Speeds on Freeways

## Appendix D List of Transportation Control Measures (TCM) Projects

## Appendix D List of Transportation Control Measures (TCM) Projects

TCM A: Regional Express Bus Regional Express Bus Program Vehicle Deployment Throughout the Bay Area<sup>1</sup> February 18, 2009

Transit Operator	Vehicle Type	Serial Registration <sup>2</sup>	Funds Obligated	d Operating Agency	Route	Weekday Service Hours	Weekend Service Hours
ranon operator	Over-The-Road		3/25/2001	AC Transit	Transbay - Bay, San Mateo, and Dumbarton Bridges	5:00 AM - 12:45 AM	5:30 AM - 12:50 AM
	Over-The-Road		3/25/2001	AC Transit	Transbay - Bay, San Mateo, and Dumbarton Bridges	5:00 AM - 12:45 AM	5:30 AM - 12:50 AM
	Over-The-Road		3/25/2001	AC Transit	Transbay - Bay, San Mateo, and Dumbarton Bridges  Transbay - Bay, San Mateo, and Dumbarton Bridges	5:00 AM - 12:45 AM	5:30 AM - 12:50 AM
	Over-The-Road		3/25/2001	AC Transit	Transbay - Bay, San Mateo, and Dumbarton Bridges	5:00 AM - 12:45 AM	5:30 AM - 12:50 AM
		IM8PDMPA33P055645	3/25/2001	AC Transit	Transbay - Bay, San Mateo, and Dumbarton Bridges	5:00 AM - 12:45 AM	5:30 AM - 12:50 AM
	Over-The-Road	1M8PDMPA53P055646	3/25/2001	AC Transit	Transbay - Bay, San Mateo, and Dumbarton Bridges  Transbay - Bay, San Mateo, and Dumbarton Bridges	5:00 AM - 12:45 AM	5:30 AM - 12:50 AM
	Over-The-Road	1M8PDMPA73P055647	3/25/2001	AC Transit	Transbay - Bay, San Mateo, and Dumbarton Bridges  Transbay - Bay, San Mateo, and Dumbarton Bridges	5:00 AM - 12:45 AM	5:30 AM - 12:50 AM
	Over-The-Road		3/25/2001	AC Transit		5:00 AM - 12:45 AM	5:30 AM - 12:50 AM
	Over-The-Road		3/25/2001	AC Transit	Transbay - Bay, San Mateo, and Dumbarton Bridges		
				AC Transit	Transbay - Bay, San Mateo, and Dumbarton Bridges	5:00 AM - 12:45 AM	5:30 AM - 12:50 AM
	Over-The-Road		3/25/2001		Transbay - Bay, San Mateo, and Dumbarton Bridges	5:00 AM - 12:45 AM	5:30 AM - 12:50 AM
	Over-The-Road		3/25/2001	AC Transit	Transbay - Bay, San Mateo, and Dumbarton Bridges	5:00 AM - 12:45 AM	5:30 AM - 12:50 AM
	Over-The-Road	1M8PDMPA23P055653	3/25/2001	AC Transit	Transbay - Bay, San Mateo, and Dumbarton Bridges	5:00 AM - 12:45 AM	5:30 AM - 12:50 AM
	Over-The-Road		3/25/2001	AC Transit	Transbay - Bay, San Mateo, and Dumbarton Bridges	5:00 AM - 12:45 AM	5:30 AM - 12:50 AM
	Over-The-Road		3/25/2001	AC Transit	Transbay - Bay, San Mateo, and Dumbarton Bridges	5:00 AM - 12:45 AM	5:30 AM - 12:50 AM
	Over-The-Road	1M8PDMPAX3P055657	3/25/2001	AC Transit	Transbay - Bay, San Mateo, and Dumbarton Bridges	5:00 AM - 12:45 AM	5:30 AM - 12:50 AM
	Over-The-Road		3/25/2001	AC Transit	Transbay - Bay, San Mateo, and Dumbarton Bridges	5:00 AM - 12:45 AM	5:30 AM - 12:50 AM
	Over-The-Road	1M8PDMPA33P055659	3/25/2001	AC Transit	Transbay - Bay, San Mateo, and Dumbarton Bridges	5:00 AM - 12:45 AM	5:30 AM - 12:50 AM
	Over-The-Road	1M8PDMPAX3P055660	3/25/2001	AC Transit	Transbay - Bay, San Mateo, and Dumbarton Bridges	5:00 AM - 12:45 AM	5:30 AM - 12:50 AM
	Over-The-Road		3/25/2001	AC Transit	Transbay - Bay, San Mateo, and Dumbarton Bridges	5:00 AM - 12:45 AM	5:30 AM - 12:50 AM
	Over-The-Road		3/25/2001	AC Transit	Transbay - Bay, San Mateo, and Dumbarton Bridges	5:00 AM - 12:45 AM	5:30 AM - 12:50 AM
	Over-The-Road		3/25/2001	AC Transit	Transbay - Bay, San Mateo, and Dumbarton Bridges	5:00 AM - 12:45 AM	5:30 AM - 12:50 AM
	Over-The-Road	IM8PDMPA03P055666	3/25/2001	AC Transit	Transbay - Bay, San Mateo, and Dumbarton Bridges	5:00 AM - 12:45 AM	5:30 AM - 12:50 AM
	Over-The-Road	IM8PDMPA93P055665	3/25/2001	AC Transit	Transbay - Bay, San Mateo, and Dumbarton Bridges	5:00 AM - 12:45 AM	5:30 AM - 12:50 AM
AC Transit <sup>3</sup>	Over-The-Road	IM8PDMPA53P055663	3/25/2001	AC Transit	Transbay - Bay, San Mateo, and Dumbarton Bridges	5:00 AM - 12:45 AM	5:30 AM - 12:50 AM
AO Hansii	Over-The-Road	IM8PDMPA33P055662	3/25/2001	AC Transit	Transbay - Bay, San Mateo, and Dumbarton Bridges	5:00 AM - 12:45 AM	5:30 AM - 12:50 AM
	Over-The-Road	IM8PDMPA23P055667	3/25/2001	AC Transit	Transbay - Bay, San Mateo, and Dumbarton Bridges	5:00 AM - 12:45 AM	5:30 AM - 12:50 AM
	Over-The-Road		3/25/2001	AC Transit	Transbay - Bay, San Mateo, and Dumbarton Bridges	5:00 AM - 12:45 AM	5:30 AM - 12:50 AM
	Over-The-Road	1M8PDMPAX3P055674	3/25/2001	AC Transit	Transbay - Bay, San Mateo, and Dumbarton Bridges	5:00 AM - 12:45 AM	5:30 AM - 12:50 AM
O	Over-The-Road	1M8PDMPA43P055668	3/25/2001	AC Transit	Transbay - Bay, San Mateo, and Dumbarton Bridges	5:00 AM - 12:45 AM	5:30 AM - 12:50 AM
	Over-The-Road	IM8PDMPA63P055669	3/25/2001	AC Transit	Transbay - Bay, San Mateo, and Dumbarton Bridges	5:00 AM - 12:45 AM	5:30 AM - 12:50 AM
	Over-The-Road	1M8PDMPA23P055670	3/25/2001	AC Transit	Transbay - Bay, San Mateo, and Dumbarton Bridges	5:00 AM - 12:45 AM	5:30 AM - 12:50 AM
	Over-The-Road		3/25/2001	AC Transit	Transbay - Bay, San Mateo, and Dumbarton Bridges	5:00 AM - 12:45 AM	5:30 AM - 12:50 AM
	Over-The-Road		3/25/2001	AC Transit	Transbay - Bay, San Mateo, and Dumbarton Bridges	5:00 AM - 12:45 AM	5:30 AM - 12:50 AM
	Over-The-Road	IM8PDMPA83P055673	3/25/2001	AC Transit	Transbay - Bay, San Mateo, and Dumbarton Bridges	5:00 AM - 12:45 AM	5:30 AM - 12:50 AM
	Over-The-Road		3/25/2001	AC Transit	Transbay - Bay, San Mateo, and Dumbarton Bridges  Transbay - Bay, San Mateo, and Dumbarton Bridges	5:00 AM - 12:45 AM	5:30 AM - 12:50 AM
	Over-The-Road	1M8PDMPA53P055677	3/25/2001	AC Transit	Transbay - Bay, San Mateo, and Dumbarton Bridges  Transbay - Bay, San Mateo, and Dumbarton Bridges	5:00 AM - 12:45 AM	5:30 AM - 12:50 AM
	Over-The-Road	IM8PDMPA73P055678	3/25/2001	AC Transit	Transbay - Bay, San Mateo, and Dumbarton Bridges  Transbay - Bay, San Mateo, and Dumbarton Bridges	5:00 AM - 12:45 AM	5:30 AM - 12:50 AM
	Over-The-Road			AC Transit		5:00 AM - 12:45 AM	5:30 AM - 12:50 AM
			3/25/2001		Transbay - Bay, San Mateo, and Dumbarton Bridges		
	Over-The-Road	1M8PDMPA13P055675	3/25/2001	AC Transit Transferred from	Transbay - Bay, San Mateo, and Dumbarton Bridges	5:00 AM - 12:45 AM	5:30 AM - 12:50 AM
		15GCD201531111916		AC Transit - Transferred from			
	Suburban		1/27/2003	SamTrans <sup>4</sup>	Transbay - Bay, San Mateo, and Dumbarton Bridges	5:00 AM - 12:45 AM	5:30 AM - 12:50 AM
		15GCD201731111917		AC Transit - Transferred from			
	Suburban	19000201791111917	1/27/2003	SamTrans⁴	Transbay - Bay, San Mateo, and Dumbarton Bridges	5:00 AM - 12:45 AM	5:30 AM - 12:50 AM
		4500D004004444040		AC Transit - Transferred from			
	Suburban	15GCD201931111918	1/27/2003	SamTrans <sup>4</sup>	Transbay - Bay, San Mateo, and Dumbarton Bridges	5:00 AM - 12:45 AM	5:30 AM - 12:50 AM
				AC Transit - Transferred from			
	Suburban	15GCD201031111919	1/27/2003	SamTrans <sup>4</sup>	Transbay - Bay, San Mateo, and Dumbarton Bridges	5:00 AM - 12:45 AM	5:30 AM - 12:50 AM
	Suburban	15GDD271X21111662	3/25/2002	CCCTA	960B & 960C Mitchell Drive Park & Ride/Bishop Ranch	960B 5:15 AM - 7:51 PM 960C 6:15 AM - 7:50 PM	0.0071111 12.0071111
	Suburban	15GDD271X21111663	3/25/2002	CCCTA	960B & 960C Mitchell Drive Park & Ride/Bishop Ranch	960B 5:15 AM - 7:51 PM 960C 6:15 AM - 7:50 PM	
	Suburban	15GDD271X21111664	3/25/2002	CCCTA	960B & 960C Mitchell Drive Park & Ride/Bishop Ranch	960B 5:15 AM - 7:51 PM 960C 6:15 AM - 7:50 PM	
	Suburban	15GDD271X21111664	3/25/2002	CCCTA	960B & 960C Mitchell Drive Park & Ride/Bishop Ranch	960B 5:15 AM - 7:51 PM 960C 6:15 AM - 7:50 PM	
			3/25/2002	CCCTA			
	Suburban	15GDD271X21111666			960B & 960C Mitchell Drive Park & Ride/Bishop Ranch	960B 5:15 AM - 7:51 PM 960C 6:15 AM - 7:50 PM	
CCCTA	Suburban	15GDD271X21111667	3/25/2002	CCCTA	960B & 960C Mitchell Drive Park & Ride/Bishop Ranch	960B 5:15 AM - 7:51 PM 960C 6:15 AM - 7:50 PM	
	Suburban	15GDD271X21111668	3/25/2002	CCCTA	960B & 960C Mitchell Drive Park & Ride/Bishop Ranch	960B 5:15 AM - 7:51 PM 960C 6:15 AM - 7:50 PM	
	Suburban	15GDD271X21111669	3/25/2002	CCCTA	960B & 960C Mitchell Drive Park & Ride/Bishop Ranch	960B 5:15 AM - 7:51 PM 960C 6:15 AM - 7:50 PM	
	Suburban	15GDD271X21111670	3/25/2002	CCCTA	960B & 960C Mitchell Drive Park & Ride/Bishop Ranch	960B 5:15 AM - 7:51 PM 960C 6:15 AM - 7:50 PM	
	Suburban	15GDD271X21111671	3/25/2002	CCCTA	960B & 960C Mitchell Drive Park & Ride/Bishop Ranch	<b>960B</b> 5:15 AM - 7:51 PM <b>960C</b> 6:15 AM - 7:50 PM	
	Suburban	15GDD271X21111672	3/25/2002	CCCTA	960B & 960C Mitchell Drive Park & Ride/Bishop Ranch	960B 5:15 AM - 7:51 PM 960C 6:15 AM - 7:50 PM	
	Suburban	15GDD271X21111673	3/25/2002	CCCTA	960B & 960C Mitchell Drive Park & Ride/Bishop Ranch	960B 5:15 AM - 7:51 PM 960C 6:15 AM - 7:50 PM	
	Suburban	15GDD271X21111674	3/25/2002	CCCTA	960B & 960C Mitchell Drive Park & Ride/Bishop Ranch	960B 5:15 AM - 7:51 PM 960C 6:15 AM - 7:50 PM	

#### TCM A: Regional Express Bus

Regional Express Bus Program Vehicle Deployment Throughout the Bay Area<sup>1</sup> February 18, 2009

Transit Operator	Vehicle Type	Serial Registration <sup>2</sup>	Funds Obligated	Operating Agency	Route	Weekday Service Hours	Weekend Service Hours
	Over-The-Road	1M8PDMPA13P055949	11/14/2002	Fairfield-Suisun	40 Vacaville/Fairfield to Pleasant Hill/Walnut Creek BART	5:00 AM - 9:57 AM & 3:01 PM - 8:31 PM	
	Over-The-Road	1M8PDMPA83P055950	11/14/2002	Fairfield-Suisun	40 Vacaville/Fairfield to Pleasant Hill/Walnut Creek BART	5:00 AM - 9:57 AM & 3:01 PM - 8:31 PM	
Fairfield-Suisun	Suburban	15GCD201731111920	1/27/2003	Fairfield-Suisun - Transferred from SamTrans <sup>4</sup>	30 Fairfield to Davis/Sacramento	6:08 AM - 7:05 PM	Sat Only 8:03 AM - 4:43 PM
	Suburban	15CGD201931111921	1/27/2003	Fairfield-Suisun - Transferred from SamTrans <sup>4</sup>	30 Fairfield to Davis/Sacramento	COO AM ZOE DM	Sat Only 9:02 AM 4:42 DM
		1M8PDMPA53PO55680	11/8/2002	Golden Gate	71 Novato/San Rafael/Marin City/San Francisco	6:08 AM - 7:05 PM 6:35 AM - 8:27 PM	Sat Only 8:03 AM - 4:43 PM Sat Only 6:59 AM - 7:28 PM
		1M8PDMPA73P055681	11/8/2002	Golden Gate	71 Novato/San Rafael/Marin City/San Francisco	6:35 AM - 8:27 PM	Sat Only 6:59 AM - 7:28 PM
		1M8PDMPA93PO55682	11/8/2002	Golden Gate	72 Santa Rosa/Rohnert Park/Cotati/San Francisco	3:54 AM - 8:59 AM & 2:12 PM - 8:05 PM	Sat Offiy 0.39 AW - 7.20 FW
Golden Gate		1M8PDMPAO3PO55683	11/8/2002	Golden Gate	72 Santa Rosa/Rohnert Park/Cotati/San Francisco	3:54 AM - 8:59 AM & 2:12 PM - 8:05 PM	
		1M8PDMPA23PO55684	11/8/2002	Golden Gate	75 Santa Rosa/Rohnert Park/Cotati - Petaluma /Marin Civic Center/San Rafael	5:02 AM - 8:35 AM & 2:12 FW - 8:05 FW 5:02 AM - 8:35 AM & 2:59 PM - 7:18 PM	
		1M8PDMPA43PO55685	11/8/2002	Golden Gate	75 Santa Rosa/Rohnert Park/Cotati · Petaluma /Marin Civic Center/San Rafael	5:02 AM - 8:35 AM & 2:59 PM - 7:18 PM	
	Suburban	15GDD271521110872	3/25/2002	LAVTA	70X Pleasanton - Walnut Creek Express	5:09 AM - 9:16 AM & 3:19 PM - 7:42 PM	
	Suburban	15GDD271321110872	3/25/2002	LAVTA	70X Pleasanton - Walnut Creek Express	5:09 AM - 9:16 AM & 3:19 PM - 7:42 PM	
LAVTA	Suburban	15GDD271721110874	3/25/2002	LAVTA	70X Pleasanton - Walnut Creek Express	5:09 AM - 9:16 AM & 3:19 PM - 7:42 PM	
	Suburban	15GDD271921110875	3/25/2002	LAVTA	70X Pleasanton - Walnut Creek Express	5:09 AM - 9:16 AM & 3:19 PM - 7:42 PM	
	Subulbali	130000271021110073	3/23/2002	SamTrans Transfering to	10X1 leasanton - Walliut Creek Express	3.03 AW - 3.10 AW & 3.13 1 W - 7.42 1 W	
NCTPA	Suburban	15GCD201631111911	1/27/2003	NCPTA on 2/28/09	June 2009 - Calistoga/Yountville/Napa/American Canyon/Baylink Ferry Terminal	5:00 AM-6:30 PM; Peak Only	
	Suburban	15GCD201831111912	1/27/2003	SamTrans Transfering to NCPTA on 2/28/09	June 2009 - Calistoga/Yountville/Napa/American Canyon/Baylink Ferry Terminal	5:00 AM-6:30 PM; Peak Only	
		1M8PDMPA63P055686	11/8/2002	Tri-Delta	300 Express Commuter Service Brentwood/Pittsburg BART	4:15 AM - 9:07 PM	
Tri-Delta		1M8PDMPA63P055687	11/8/2002	Tri-Delta	300 Express Commuter Service Brentwood/Pittsburg BART	4:15 AM - 9:07 PM	
TII-Della		1M8PDMPA63P055688	11/8/2002	Tri-Delta	300 Express Commuter Service Brentwood/Pittsburg BART	4:15 AM - 9:07 PM	
	Over-The-Road	1M8PDMPA63P055689	11/8/2002	Tri-Delta	300 Express Commuter Service Brentwood/Pittsburg BART	4:15 AM - 9:07 PM	
	Over-The-Road	1M8PDMPA13P055627	11/14/2002	Leased to Fairfield-Suisun <sup>5</sup>	90 Fairfield/El Cerrito Del Norte BART	4:55 AM - 10:35 PM	
	Over-The-Road	1M8PDMPA33P055628	11/14/2002	Leased to Fairfield-Suisun <sup>5</sup>	90 Fairfield/El Cerrito Del Norte BART	4:55 AM - 10:35 PM	
	Over-The-Road	1M8PDMPA53P055629	11/14/2002	Vallejo	78 Vallejo/Benicia/Pleasant Hill BART/Walnut Creek BART	5:00 AM - 8:38 PM	
	Over-The-Road	1M8PDMPA13P055630	11/14/2002	Leased to Fairfield-Suisun <sup>5</sup>	90 Fairfield/El Cerrito Del Norte BART	4:55 AM - 10:35 PM	
		1M8PDMPA33P055631	11/14/2002	Leased to Fairfield-Suisun <sup>5</sup>	90 Fairfield/El Cerrito Del Norte BART	4:55 AM - 10:35 PM	
		1M8PDMPA53P055632	11/14/2002	Vallejo	78 Vallejo/Benicia/Pleasant Hill BART/Walnut Creek BART	5:00 AM - 8:38 PM	
Vallejo		1M8PDMPA73P055633	11/14/2002	Vallejo	78 Vallejo/Benicia/Pleasant Hill BART/Walnut Creek BART	5:00 AM - 8:38 PM	
		1M8PDMPA93P055634	11/14/2002	Vallejo	78 Vallejo/Benicia/Pleasant Hill BART/Walnut Creek BART	5:00 AM - 8:38 PM	
		1M8PDMPA03P055635	11/14/2002	Vallejo	78 Vallejo/Benicia/Pleasant Hill BART/Walnut Creek BART	5:00 AM - 8:38 PM	
		1M8PDMPA23P055636	11/14/2002	Leased to Fairfield-Suisun <sup>5</sup>	90 Fairfield/El Cerrito Del Norte BART	4:55 AM - 10:35 PM	
		1M8PDMPA43P055637	11/14/2002	Leased to Fairfield-Suisun <sup>5</sup>	90 Fairfield/El Cerrito Del Norte BART	4:55 AM - 10:35 PM	
		1M8PDMPA83P055639	11/14/2002	Leased to Fairfield-Suisun <sup>5</sup>	90 Fairfield/El Cerrito Del Norte BART	4:55 AM - 10:35 PM	
	Suburban	15GCD211121111974	3/7/2002	WestCat	30Z Hercules Transit Center/Martinez/BART	5:59 AM - 8:03 PM	
	Suburban	15GCD211521111975	3/7/2002	WestCat	30Z Hercules Transit Center/Martinez/BART	5:59 AM - 8:03 PM	
	Suburban	15GCD211121111976	3/7/2002	WestCat	30Z Hercules Transit Center/Martinez/BART	5:59 AM - 8:03 PM	
WestCat	Suburban	15GCD201X31111913	1/27/2003	WestCat - Transferred from SamTrans <sup>4</sup>	LYNX Rodeo/Hercules/San Francisco Transbay Terminal	5:00 AM - 9:45 AM & 3:30 PM - 8:33 PM	
	Suburban	15GCD201131111914	1/27/2003	WestCat - Transferred from SamTrans <sup>4</sup>	LYNX Rodeo/Hercules/San Francisco Transbay Terminal	5:00 AM - 9:45 AM & 3:30 PM - 8:33 PM	
		15GCD201331111915	1/27/2003	SamTrans <sup>4</sup>	LYNX Rodeo/Hercules/San Francisco Transbay Terminal	5:00 AM - 9:45 AM & 3:30 PM - 8:33 PM	
	Juburball	1100000201001111310	1/21/2003	Oummano	12.1147. Rodoo, Torodies/Odit Falloisco Transbay Fellillia	0.00 AW - 9.40 AW & 0.00 FW - 0.00 FW	

<sup>1.</sup> Please note: MTC does not currently have information compiled on cumulative operating hours for all of the TCRP buses. For projects where the buses have been assigned to routes receiving operating funds that are tied to required performance measures, MTC has data compiled on the annual performance of those routes.

<sup>2.</sup> Each vehicle may be deployed on any of the approved routes listed for each operator.

<sup>3.</sup> Vehicles are deployed as needed for various routes on weekdays and weekends. All transbay service does not operate on weekends, but all vehicles may be deployed on weekend transbay service.

4. SamTrans REX service was discontinued in 2007 due to low ridership; all 11 TCRP vehicles purchased for the REX service were reallocated to AC Transit, Fairfield-Suisun Transit, WestCat, and NCTPA.

<sup>5.</sup> Route 90 service was transferred from Vallejo to Fairfield-Suisun Transit in 2006.

# TCM B: Bicycle/Pedestrian Program TDA ARTICLE 3 [Transportation Development Act Funds for Bicycle and Pedestrian Projects]

Y 2003-04   Alameda County		SPONSOR	PROJECT NAME	Α	MOUNT
Y 2003-04   City of Bankeley   Bicycle Safety Education   \$ 30,000	FY 2003-04		ADA Compliant Accessible Ramps	\$	105,767
Y 2003-04   City of Berkeley	FY 2003-04	Alameda County	Tesla Road Bicycle Lanes	\$	51,000
Y 2003-04   City of Berkeley	FY 2003-04	City of Albany	Manor Way Pedestrian Improvements		22,706
Y 2003-04   City of Fremont	FY 2003-04	City of Berkeley	Bicycle Safety Education	\$	30,000
FY 2003-04   City of Hayward   Installation of Wheelchair Ramps   S 8 84.198   FY 2003-04   City of Livermore   Complete Portion of S. Livermore Valley   S 97,301   FY 2003-04   City of Newark   Silliman Activity Center Pedestrian/   S 95,158   FY 2003-04   City of Oakland   Bancroft Ave. Bike Lanes (96th - Durant)   S 96,000   FY 2003-04   City of Oakland   Citywide Ped. Cutr Ramp Program - S 96,000   FY 2003-04   City of Oakland   Lake Merint 12th St. Dam Ped/Bike   S 116,000   FY 2003-04   City of Oakland   Pedestrian Bub Dust-Highland & S 100,000   FY 2003-04   City of Oakland   Pedestrian Bub Dust-Highland & S 100,000   FY 2003-04   City of Oakland   Walk/Bike Calif. Conf Alameda Co.   S 30,000   FY 2003-04   City of Oakland   Walk/Bike Calif. Conf Alameda Co.   S 30,000   FY 2003-04   City of Pleasanton   Sidewalk Extension and Curb Cuts   S 5,000   FY 2003-04   City of Pleasanton   ADA Compliant Wheelchair Accessible   S 36,627   FY 2003-04   City of Pleasanton   ADA Compliant Wheelchair Accessible   S 36,627   FY 2003-04   City of Brentwood   Installation of Wheelchair Ramps   S 30,000   FY 2003-04   City of Concord   Install New Curb Cuts & Upgrade   S 40,000   FY 2003-04   City of Concord   Installation of Wheelchair Ramps   S 30,000   FY 2003-04   City of Concord   Wren Avenue Ped. Improvements   S 45,000   FY 2003-04   City of Concord   Wren Avenue Ped. Improvements   S 45,000   FY 2003-04   City of Concord   Wren Avenue Ped. Improvements   S 45,000   FY 2003-04   City of Windraga   Rheem Blvd/Moraga Rc. Intersection   S 21,500   FY 2003-04   City of Windraga   Rheem Blvd/Moraga Rc. Intersection   S 21,500   FY 2003-04   City of Windraga   Rheem Blvd/Moraga Rc. Intersection   S 6,000   FY 2003-04   City of Windraga   Rheem Blvd/Moraga Rc. Intersection   S 6,000   FY 2003-04   City of Windraga   Rheem Blvd/Moraga Rc. Intersection   S 6,000   FY 2003-04   City of Windraga   Rheem Blvd/Moraga Rc. Intersection   S 6,000   FY 2003-04   City of Windraga   Rheem Blvd/Moraga Rc. Intersection   S 6,0	FY 2003-04	City of Berkeley	Prepare plan for implementing future	\$	31,033
Y 2003-04   City of Invermore   Complete Portion of S. Livermore Valley   S 97.301   Y 2003-04   City of Newark   Sillinan Activity Center Pedestrian   S 59.158   Y 2003-04   City of Oakland   Bancroft Ave. Bike Lanes (96th - Durant)   S 96.000   Y 2003-04   City of Oakland   Citywide Ped. Curb Ramp Program   S 295.268   Y 2003-04   City of Oakland   Lake Merritt 12th S. Dam Ped/Bike   S 116,000   Y 2003-04   City of Oakland   Lake Merritt 12th S. Dam Ped/Bike   S 116,000   Y 2003-04   City of Oakland   Pedestrian Bulb Outs-Highland & S 110,000   Y 2003-04   City of Oakland   West City of Oakland Banch   Valk/Bike Calif. Cont Alameda Co.   S 30,000   Y 2003-04   City of Oakland   West City of Oakland Bay Trail   S 289,000   Y 2003-04   City of Pleasanton   ADA Compliant Wheelchair Accessible   S 38,627   Y 2003-04   City of San Leandro   Install New Curb Cuts & Upgrade   S 40,000   Y 2003-04   City of San Leandro   Install New Curb Cuts & Upgrade   S 40,000   Y 2003-04   City of Concord   Install New Curb Cuts & Upgrade   S 40,000   Y 2003-04   City of Concord   Install New Curb Cuts & Upgrade   S 40,000   Y 2003-04   City of Concord   Install New Curb Cuts & Upgrade   S 40,000   Y 2003-04   City of Concord   Install New Curb Cuts & Upgrade   S 40,000   Y 2003-04   City of Concord   Wren Avenue Ped. Improvements   S 45,000   Y 2003-04   City of Concord   Wren Avenue Ped. Improvements   S 45,000   Y 2003-04   City of Moraga   Rheem Blvd./Moraga Rd. Intersection   S 61,000   Y 2003-04   City of Moraga   Rheem Blvd./Moraga Rd. Intersection   S 61,000   Y 2003-04   City of San Ramon   Dougherty Road Sidewalk   S 25,000   Y 2003-04   City of Novato   Dipy Polaris Drive Bike Facility   S 77,500   Y 2003-04   City of Novato   Dipy Polaris Drive Bike Facility   S 77,500   Y 2003-04   City of Novato   Dipy Polaris Drive Bike Facility   S 77,500   Y 2003-04   City of San Anselmo   Dipy Polaris Drive Bike Facility   S 77,500   Y 2003-04   City of San Anselmo   Dipy Polaris Drive Bike Facility   S 70,000   Y 2003-04	FY 2003-04	City of Fremont	Bike Detectors, Bike Logo on Pavement,	\$	128,989
FY 2003-04         City of Newark         Silliman Activity Center Pedestrian/         \$ 59.158           FY 2003-04         City of Oakland         Bancroft Ave. Bike Lanes (96th - Durant)         \$ 96,000           FY 2003-04         City of Oakland         Citywide Ped. Curb Ramp Program -         \$ 295,568           FY 2003-04         City of Oakland         Lake Merrist 12th St. Dam Ped/Bike         \$ 116,000           FY 2003-04         City of Oakland         Pedestrain Bulb Outs-Highland &         \$ 100,000           FY 2003-04         City of Oakland         Pedestrain Bulb Outs-Highland &         \$ 100,000           FY 2003-04         City of Oakland         West City Of Oakland Bay Trail         \$ 289,000           FY 2003-04         City of Piedmont         Sidewalk Extension and Curb Cuts         \$ 6,506           FY 2003-04         City of Pieasanton         ADA Compliant Wheelchair Accessible         \$ 38,627           FY 2003-04         City of Benardo         Install New Curb Cuts & Upgrade         \$ 40,000           FY 2003-04         City of San Lanardo         Install New Curb Cuts & Upgrade         \$ 40,000           FY 2003-04         City of Concord         Irran Horse Trail Rte 242 Undercrossing         \$ 30,000           FY 2003-04         City of Concord         Wren Avenue Ped. Improvements         \$ 45,000 <td>FY 2003-04</td> <td>City of Hayward</td> <td>Installation of Wheelchair Ramps</td> <td>\$</td> <td>84,198</td>	FY 2003-04	City of Hayward	Installation of Wheelchair Ramps	\$	84,198
PY 2003-04   City of Oakland	FY 2003-04	City of Livermore	Complete Portion of S. Livermore Valley	\$	97,301
FY 2003-04	FY 2003-04	City of Newark	Silliman Activity Center Pedestrian/	\$	59,158
FY 2003-04   City of Cakland	FY 2003-04	City of Oakland	Bancroft Ave. Bike Lanes (96th - Durant)	\$	96,000
FY 2003-04	FY 2003-04	City of Oakland	Citywide Ped. Curb Ramp Program -	\$	295,266
FY 2003-04	FY 2003-04	City of Oakland		\$	116,000
Y 2003-04   City of Oakland	FY 2003-04	City of Oakland	Pedestrian Bulb Outs-Highland &		100,000
Y 2003-04   City of Oakland	FY 2003-04	City of Oakland	· · · · · · · · · · · · · · · · · · ·	\$	30,000
FY 2003-04   City of Piedmont   Sidewalk Extension and Curb Cuts   \$ 6.506	FY 2003-04	City of Oakland			
FY 2003-04	FY 2003-04	City of Piedmont	·		
FY 2003-04	FY 2003-04				38,627
FY 2003-04	FY 2003-04		· · · · · · · · · · · · · · · · · · ·		40,000
FY 2003-04					
FY 2003-04		•	·		
FY 2003-04   Contra Costa County			9		
FY 2003-04         Contra Costa County         Olympic Blvd. Ped. Path Phase II         \$ 115,000           FY 2003-04         City of Lafayette         Hough Avenue Sidewalk         \$ 37,000           FY 2003-04         City of Moraga         Rheem Blvd./Moraga Rd. Intersection         \$ 66,100           FY 2003-04         City of San Ramon         Dougherty Road Sidewalk         \$ 25,000           FY 2003-04         Marin County         Bicycle/Pedestrian Bridge         \$ 140,000           FY 2003-04         Mill Valley         Signage Project         \$ 7,200           FY 2003-04         City of Novato         Commuter Bikeway Connection         \$ 402,286           FY 2003-04         City of Novato         Hill Road Path Connection         \$ 60,000           FY 2003-04         City of San Anselmo         Purchase & Install Bicycle Racks         \$ 15,000           FY 2003-04         Napa County         Yountville Cross Rd. Bike Lane         \$ 47,000           FY 2003-04         Yountville         Yountville Cross Rd. Bike Lane         \$ 47,000           FY 2003-04         Yountville         Yountville Cross Rd. Bike Lane         \$ 47,000           FY 2003-04         City of Campbell         Westmont Ave. Improvement Project         \$ 43,192           FY 2003-04         Los Altos Hills         P			·		
FY 2003-04         City of Lafayette         Hough Avenue Sidewalk         \$ 37,000           FY 2003-04         City of Moraga         Rheem Blvd./Moraga Rd. Intersection         \$ 66,100           FY 2003-04         City of Pittsburg         Polaris Drive Bike Facility         \$ 77,500           FY 2003-04         City of San Ramon         Dougherty Road Sidewalk         \$ 25,000           FY 2003-04         Marin County         Bicycle/Pedestrian Bridge         \$ 140,000           FY 2003-04         Mill Valley         Signage Project         \$ 7,200           FY 2003-04         City of Novato         Commuter Bikeway Connection         \$ 402,288           FY 2003-04         City of Novato         Hill Road Path Connection         \$ 60,000           FY 2003-04         City of Novato         Purchase & Install Bicycle Racks         \$ 15,000           FY 2003-04         City of San Anselmo         Purchase & Install Bicycle Racks         \$ 150,000           FY 2003-04         Napa County         Yountville Cross Rd. Bike Lane         \$ 150,000           FY 2003-04         City of Campbell         Westmont Ave. Improvement Project         \$ 43,192           FY 2003-04         City of Milpitas         Fremont Ave. Sidewalk Phase III         \$ 15,781           FY 2003-04         City of Los Altos		-	·		
FY 2003-04			· '		
FY 2003-04         City of Pittsburg         Polaris Drive Bike Facility         \$ 77,500           FY 2003-04         City of San Ramon         Dougherty Road Sidewalk         \$ 25,000           FY 2003-04         Marin County         Bicycle/Pedestrian Bridge         \$ 140,000           FY 2003-04         Mill Valley         Signage Project         \$ 7,200           FY 2003-04         City of Novato         Commuter Bikeway Connection         \$ 60,000           FY 2003-04         City of Novato         Hill Road Path Connection         \$ 60,000           FY 2003-04         City of San Anselmo         Purchase & Install Bicycle Racks         \$ 15,000           FY 2003-04         Napa County         Yountville Cross Rd. Bike Lane         \$ 150,000           FY 2003-04         Yountville         Yountville Cross Rd. Bike Lane         \$ 150,000           FY 2003-04         Yountville         Yountville Cross Rd. Bike Lane         \$ 47,000           FY 2003-04         City of Campbell         Westmont Ave. Improvement Project         \$ 43,192           FY 2003-04         City of Los Altos         Fremont Ave. Sidewalk & Bike Path         \$ 15,781           FY 2003-04         City of Milpitas         Calaveras Blvd. Sidewalk & Bike Path         \$ 36,895           FY 2003-04         Mountain View			J		
FY 2003-04         City of San Ramon         Dougherty Road Sidewalk         \$ 25,000           FY 2003-04         Marin County         Bicycle/Pedestrian Bridge         \$ 140,000           FY 2003-04         Mill Valley         Signage Project         \$ 7,200           FY 2003-04         City of Novato         Commuter Bikeway Connection         \$ 60,000           FY 2003-04         City of Novato         Hill Road Path Connection         \$ 60,000           FY 2003-04         City of San Anselmo         Purchase & Install Bicycle Racks         \$ 150,000           FY 2003-04         Napa County         Yountville Cross Rd. Bike Lane         \$ 470,000           FY 2003-04         Vountville         Yountville Cross Rd. Bike Lane         \$ 470,000           FY 2003-04         City of Campbell         Westmont Ave. Improvement Project         \$ 43,192           FY 2003-04         City of Los Altos         Fremont Ave. Sidewalk Phase III         \$ 15,781           FY 2003-04         City of Los Altos Hills         Paseo Del Roble Pedestrian Bridge         \$ 9,554           FY 2003-04         Los Altos Hills         Paseo Del Roble Pedestrian Bridge         \$ 9,564           FY 2003-04         Mountain View         Access Ramp Installation         \$ 24,905           FY 2003-04         Mountain View		,			
FY 2003-04   Marin County   Bicycle/Pedestrian Bridge   \$ 140,000		, and the second			
FY 2003-04   Mill Valley   Signage Project   \$ 7,200			Ţ,	_	
EY 2003-04         City of Novato         Commuter Bikeway Connection         \$ 402,286           EY 2003-04         City of Novato         Hill Road Path Connection         \$ 60,000           EY 2003-04         City of San Anselmo         Purchase & Install Bicycle Racks         \$ 15,000           EY 2003-04         Napa County         Yountville Cross Rd. Bike Lane         \$ 15,000           EY 2003-04         Yountville         Yountville Cross Rd. Bike Lane         \$ 47,000           EY 2003-04         City of Campbell         Westmont Ave. Improvement Project         \$ 43,192           EY 2003-04         City of Los Altos         Fremont Ave. Sidewalk Phase III         \$ 15,781           EY 2003-04         Los Altos Hills         Paseo Del Roble Pedestrian Bridge         \$ 9,554           EY 2003-04         City of Milpitas         Calaveras Blvd. Sidewalk & Bike Path         \$ 36,895           EY 2003-04         Mountain View         Access Ramp Installation         \$ 24,905           EY 2003-04         Mountain View         Audible Ped. Signal Installations         \$ 16,500           EY 2003-04         Palo Alto         Baffle Replacements: Calif. Ave.         \$ 15,993           EY 2003-04         Palo Alto         Baffle Replacements: Calif. Ave.         \$ 15,993           EY 2003-04         Palo					,
FY 2003-04   City of Novato   Hill Road Path Connection   \$ 60,000					
FY 2003-04         City of San Anselmo         Purchase & Install Bicycle Racks         \$ 15,000           FY 2003-04         Napa County         Yountville Cross Rd. Bike Lane         \$ 150,000           FY 2003-04         Yountville         Yountville Cross Rd. Bike Lane         \$ 47,000           FY 2003-04         City of Campbell         Westmont Ave. Improvement Project         \$ 43,192           FY 2003-04         City of Los Altos         Fremont Ave. Sidewalk Phase III         \$ 15,781           FY 2003-04         Los Altos Hills         Paseo Del Roble Pedestrian Bridge         \$ 9,554           FY 2003-04         City of Milpitas         Calaveras Blvd. Sidewalk & Bike Path         \$ 36,895           FY 2003-04         Mountain View         Access Ramp Installation         \$ 24,905           FY 2003-04         Mountain View         Audible Ped. Signal Installations         \$ 16,500           FY 2003-04         Mountain View         Bicycle Path Construction         \$ 13,113           FY 2003-04         Palo Alto         Baffle Replacements: Calif. Ave.         \$ 15,993           FY 2003-04         Palo Alto         Homer Ave. Ped. Bicycle Undercrossing         \$ 293,000           FY 2003-04         Palo Alto         Ped. Walkway Lighted Warning System         \$ 200,000           FY 2003-04			·		
FY 2003-04         Napa County         Yountville Cross Rd. Bike Lane         \$ 150,000           FY 2003-04         Yountville         Yountville Cross Rd. Bike Lane         \$ 47,000           FY 2003-04         City of Campbell         Westmont Ave. Improvement Project         \$ 43,192           FY 2003-04         City of Los Altos         Fremont Ave. Sidewalk Phase III         \$ 15,781           FY 2003-04         Los Altos Hills         Paseo Del Roble Pedestrian Bridge         \$ 9,554           FY 2003-04         City of Milpitas         Calaveras Blvd. Sidewalk & Bike Path         \$ 36,895           FY 2003-04         Mountain View         Access Ramp Installation         \$ 24,905           FY 2003-04         Mountain View         Audible Ped. Signal Installations         \$ 16,500           FY 2003-04         Mountain View         Bicycle Path Construction         \$ 13,113           FY 2003-04         Palo Alto         Baffle Replacements: Calif. Ave.         \$ 15,993           FY 2003-04         Palo Alto         Homer Ave. Ped. Bicycle Undercrossing         \$ 293,000           FY 2003-04         Palo Alto         Ped. Walkway Lighted Warning System         \$ 20,000           FY 2003-04         Palo Alto         Ped. Walkway Lighted Warning System         \$ 20,000           FY 2003-04         Cit					
FY 2003-04 Yountville Yountville Cross Rd. Bike Lane \$47,000   FY 2003-04 City of Campbell Westmont Ave. Improvement Project \$43,192   FY 2003-04 City of Los Altos Fremont Ave. Sidewalk Phase III \$15,781   FY 2003-04 Los Altos Hills Paseo Del Roble Pedestrian Bridge \$9,554   FY 2003-04 City of Milpitas Calaveras Blvd. Sidewalk & Bike Path \$36,895   FY 2003-04 Mountain View Access Ramp Installation \$24,905   FY 2003-04 Mountain View Audible Ped. Signal Installations \$16,500   FY 2003-04 Mountain View Bicycle Path Construction \$13,113   FY 2003-04 Palo Alto Baffle Replacements: Calif. Ave. \$15,993   FY 2003-04 Palo Alto Homer Ave. Ped. Bicycle Undercrossing \$293,000   FY 2003-04 Palo Alto Ped. Walkway Lighted Warning System \$20,000   FY 2003-04 City of San Jose ADA Wheel Chair Curb & Ramp Install. \$100,000   FY 2003-04 City of San Jose Certified TDA Fiscal Audit \$9,000   FY 2003-04 City of San Jose Ped & Bike Facility Signing & Striping \$100,000   FY 2003-04 City of San Jose Ped & Bike Facility Signing & Striping \$100,000   FY 2003-04 City of San Jose Ped & Bike Safety Education \$50,000   FY 2003-04 City of San Jose Ped & Bike Safety Education \$50,000   FY 2003-04 City of San Jose Ped & Bike Safety Education \$50,000   FY 2003-04 City of San Jose Pedro Street Sidewalk Improvement \$124,434   FY 2003-04 City of San Jose Street Sidewalk Improvement \$147,436   FY 2003-04 City of San Jose Street Sidewalk Improvement \$147,436   FY 2003-04 City of San LClara Certified TDA Fiscal Audit \$5,000   FY 2003-04 City of San Jose Street Sidewalk Improvement \$147,436   FY 2003-04 City of San LClara Install Bike & Ped. Improvements \$61,815   FY 2003-04 City of Santa Clara Install Bike & Ped. Improvements \$61,815   FY 2003-04 City of Santa Clara Update City's Existing Bike Plan & \$3,900   FY 2003-04 City of Santa Clara Update City's Existing Bike Plan & \$3,900   FY 2003-04 City of Santa Clara Update City's Existing Bike Plan & \$3,900   FY 2003-04 City of Santa Clara Update City's Existing Bike Plan & \$3,900   FY 2003-04 City of Sant			· · · · · · · · · · · · · · · · · · ·		
FY 2003-04		1 -			
Fry 2003-04					· ·
FY 2003-04 Los Altos Hills Paseo Del Roble Pedestrian Bridge \$ 9,554 FY 2003-04 City of Milpitas Calaveras Blvd. Sidewalk & Bike Path \$ 36,895 FY 2003-04 Mountain View Access Ramp Installation \$ 24,905 FY 2003-04 Mountain View Audible Ped. Signal Installations \$ 16,500 FY 2003-04 Mountain View Bicycle Path Construction \$ 13,113 FY 2003-04 Palo Alto Baffle Replacements: Calif. Ave. \$ 15,993 FY 2003-04 Palo Alto Homer Ave. Ped. Bicycle Undercrossing \$ 293,000 FY 2003-04 Palo Alto Ped. Walkway Lighted Warning System \$ 20,000 FY 2003-04 City of San Jose ADA Wheel Chair Curb & Ramp Install. \$ 100,000 FY 2003-04 City of San Jose Certified TDA Fiscal Audit \$ 9,000 FY 2003-04 City of San Jose Ped & Bike Facility Signing & Striping \$ 100,000 FY 2003-04 City of San Jose Ped & Bike Safety Education \$ 50,000 FY 2003-04 City of San Jose Ped & Bike Safety Education \$ 50,000 FY 2003-04 City of San Jose Ped & Bike Safety Education \$ 50,000 FY 2003-04 City of San Jose Ped & Bike Safety Education \$ 50,000 FY 2003-04 City of San Jose Ped & Bike Safety Education \$ 50,000 FY 2003-04 City of San Jose Ped Street Sidewalk Improvement \$ 124,434 FY 2003-04 City of San Jose Street Sidewalk Improvement \$ 124,434 FY 2003-04 City of San Jose Street Sidewalk Improvement \$ 147,435 FY 2003-04 City of Santa Clara Certified TDA Fiscal Audit \$ 5,000 FY 2003-04 City of Santa Clara Certified TDA Fiscal Audit \$ 5,000 FY 2003-04 City of Santa Clara Install Bike & Ped. Improvements \$ 61,815 FY 2003-04 City of Santa Clara Update City's Existing Bike Plan & 3,900					
Calaveras Blvd. Sidewalk & Bike Path \$36,895 FY 2003-04 Mountain View Access Ramp Installation \$24,905 FY 2003-04 Mountain View Audible Ped. Signal Installations \$16,500 FY 2003-04 Mountain View Bicycle Path Construction \$13,113 FY 2003-04 Palo Alto Baffle Replacements: Calif. Ave. \$15,993 FY 2003-04 Palo Alto Homer Ave. Ped. Bicycle Undercrossing \$293,000 FY 2003-04 Palo Alto Ped. Walkway Lighted Warning System \$20,000 FY 2003-04 City of San Jose ADA Wheel Chair Curb & Ramp Install. \$100,000 FY 2003-04 City of San Jose Murdock Park Bridge over San Tomas \$100,000 FY 2003-04 City of San Jose Ped & Bike Facility Signing & Striping \$100,000 FY 2003-04 City of San Jose Ped & Bike Safety Education \$50,000 FY 2003-04 City of San Jose Ped & Bike Safety Education \$50,000 FY 2003-04 City of San Jose Ped & Bike Safety Education \$50,000 FY 2003-04 City of San Jose Ped & Bike Safety Education \$50,000 FY 2003-04 City of San Jose Ped & Bike Safety Education \$50,000 FY 2003-04 City of San Jose Ped & Bike Safety Education \$50,000 FY 2003-04 City of San Jose Ped & Bike Safety Education \$50,000 FY 2003-04 City of San Jose Ped & Bike Safety Education \$50,000 FY 2003-04 City of San Jose Pedro Street Sidewalk Improvement \$124,434 FY 2003-04 City of San Jose Street Sidewalk Improvement \$124,434 FY 2003-04 City of Santa Clara Certified TDA Fiscal Audit \$5,000 FY 2003-04 City of Santa Clara Install Bike & Ped. Improvements \$61,815 FY 2003-04 City of Santa Clara Update City's Existing Bike Plan & \$3,900					
FY 2003-04 Mountain View Access Ramp Installation \$24,905 FY 2003-04 Mountain View Audible Ped. Signal Installations \$16,500 FY 2003-04 Mountain View Bicycle Path Construction \$13,113 FY 2003-04 Palo Alto Baffle Replacements: Calif. Ave. \$15,993 FY 2003-04 Palo Alto Homer Ave. Ped. Bicycle Undercrossing \$293,000 FY 2003-04 Palo Alto Ped. Walkway Lighted Warning System \$20,000 FY 2003-04 City of San Jose ADA Wheel Chair Curb & Ramp Install. \$100,000 FY 2003-04 City of San Jose Certified TDA Fiscal Audit \$9,000 FY 2003-04 City of San Jose Murdock Park Bridge over San Tomas \$100,000 FY 2003-04 City of San Jose Ped & Bike Facility Signing & Striping \$100,000 FY 2003-04 City of San Jose Ped & Bike Safety Education \$50,000 FY 2003-04 City of San Jose Pedro Street Sidewalk Improvement \$124,434 FY 2003-04 City of San Jose Street Sidewalk Improvement \$124,434 FY 2003-04 City of Santa Clara Certified TDA Fiscal Audit \$5,000 FY 2003-04 City of Santa Clara Install Bike & Ped. Improvement \$147,435 FY 2003-04 City of Santa Clara Update City's Existing Bike Plan & \$3,900					
FY 2003-04 Mountain View Bicycle Path Construction \$13,113 FY 2003-04 Palo Alto Baffle Replacements: Calif. Ave. \$15,993 FY 2003-04 Palo Alto Baffle Replacements: Calif. Ave. \$15,993 FY 2003-04 Palo Alto Homer Ave. Ped. Bicycle Undercrossing \$293,000 FY 2003-04 Palo Alto Ped. Walkway Lighted Warning System \$20,000 FY 2003-04 City of San Jose ADA Wheel Chair Curb & Ramp Install. \$100,000 FY 2003-04 City of San Jose Certified TDA Fiscal Audit \$9,000 FY 2003-04 City of San Jose Murdock Park Bridge over San Tomas \$100,000 FY 2003-04 City of San Jose Ped & Bike Facility Signing & Striping \$100,000 FY 2003-04 City of San Jose Ped & Bike Safety Education \$50,000 FY 2003-04 City of San Jose Pedro Street Sidewalk Improvement \$124,434 FY 2003-04 City of San Jose Street Sidewalk Improvement \$147,435 FY 2003-04 City of Santa Clara Certified TDA Fiscal Audit \$5,000 FY 2003-04 City of San Jose Pedro Street Sidewalk Improvement \$147,435 FY 2003-04 City of Santa Clara Certified TDA Fiscal Audit \$5,000 FY 2003-04 City of Santa Clara Certified TDA Fiscal Audit \$5,000 FY 2003-04 City of Santa Clara Certified TDA Fiscal Audit \$5,000 FY 2003-04 City of Santa Clara Certified TDA Fiscal Bike Plan & \$3,900					
FY 2003-04 Mountain View Bicycle Path Construction \$ 13,113 FY 2003-04 Palo Alto Baffle Replacements: Calif. Ave. \$ 15,993 FY 2003-04 Palo Alto Homer Ave. Ped. Bicycle Undercrossing \$ 293,000 FY 2003-04 Palo Alto Ped. Walkway Lighted Warning System \$ 20,000 FY 2003-04 City of San Jose ADA Wheel Chair Curb & Ramp Install. \$ 100,000 FY 2003-04 City of San Jose Certified TDA Fiscal Audit \$ 9,000 FY 2003-04 City of San Jose Murdock Park Bridge over San Tomas \$ 100,000 FY 2003-04 City of San Jose Ped & Bike Facility Signing & Striping \$ 100,000 FY 2003-04 City of San Jose Ped & Bike Safety Education \$ 50,000 FY 2003-04 City of San Jose Pedro Street Sidewalk Improvement \$ 124,434 FY 2003-04 City of San Jose Street Sidewalk Improvement \$ 147,435 FY 2003-04 City of Santa Clara Certified TDA Fiscal Audit \$ 5,000 FY 2003-04 City of Santa Clara Install Bike & Ped. Improvements \$ 61,815 FY 2003-04 City of Santa Clara Update City's Existing Bike Plan & 3,900			<u>-</u>		
FY 2003-04 Palo Alto Baffle Replacements: Calif. Ave. \$ 15,993 FY 2003-04 Palo Alto Homer Ave. Ped. Bicycle Undercrossing \$ 293,000 FY 2003-04 Palo Alto Ped. Walkway Lighted Warning System \$ 20,000 FY 2003-04 City of San Jose ADA Wheel Chair Curb & Ramp Install. \$ 100,000 FY 2003-04 City of San Jose Certified TDA Fiscal Audit \$ 9,000 FY 2003-04 City of San Jose Murdock Park Bridge over San Tomas \$ 100,000 FY 2003-04 City of San Jose Ped & Bike Facility Signing & Striping \$ 100,000 FY 2003-04 City of San Jose Ped & Bike Safety Education \$ 50,000 FY 2003-04 City of San Jose Pedro Street Sidewalk Improvement \$ 124,434 FY 2003-04 City of San Jose Street Sidewalk Improvement \$ 147,435 FY 2003-04 City of Santa Clara Certified TDA Fiscal Audit \$ 5,000 FY 2003-04 City of Santa Clara Install Bike & Ped. Improvements \$ 61,815 FY 2003-04 City of Santa Clara Update City's Existing Bike Plan & \$ 3,900					
FY 2003-04 Palo Alto Homer Ave. Ped. Bicycle Undercrossing \$293,000 FY 2003-04 Palo Alto Ped. Walkway Lighted Warning System \$20,000 FY 2003-04 City of San Jose ADA Wheel Chair Curb & Ramp Install. \$100,000 FY 2003-04 City of San Jose Certified TDA Fiscal Audit \$9,000 FY 2003-04 City of San Jose Murdock Park Bridge over San Tomas \$100,000 FY 2003-04 City of San Jose Ped & Bike Facility Signing & Striping \$100,000 FY 2003-04 City of San Jose Ped & Bike Safety Education \$50,000 FY 2003-04 City of San Jose Pedro Street Sidewalk Improvement \$124,434 FY 2003-04 City of San Jose Street Sidewalk Improvement \$147,435 FY 2003-04 City of Santa Clara Certified TDA Fiscal Audit \$5,000 FY 2003-04 City of Santa Clara Install Bike & Ped. Improvement \$1,000 FY 2003-04 City of Santa Clara Install Bike & Ped. Improvement \$1,000 FY 2003-04 City of Santa Clara Install Bike & Ped. Improvement \$1,000 FY 2003-04 City of Santa Clara Install Bike & Ped. Improvement \$1,000 FY 2003-04 City of Santa Clara Install Bike & Ped. Improvement \$1,000 FY 2003-04 City of Santa Clara Install Bike & Ped. Improvement \$1,000 FY 2003-04 City of Santa Clara Install Bike & Ped. Improvement \$1,000 FY 2003-04 City of Santa Clara Install Bike & Ped. Improvement \$1,000 FY 2003-04 City of Santa Clara Install Bike & Ped. Improvement \$1,000 FY 2003-04 City of Santa Clara Install Bike & Ped. Improvement \$1,000 FY 2003-04 City of Santa Clara Install Bike & Ped. Improvement \$1,000 FY 2003-04 City of Santa Clara Install Bike & Ped. Improvement \$1,000 FY 2003-04 City of Santa Clara Install Bike & Ped. Improvement \$1,000 FY 2003-04 City of Santa Clara Install Bike & Ped. Improvement \$1,000 FY 2003-04 City of Santa Clara Install Bike & Ped. Improvement \$1,000 FY 2003-04 City of Santa Clara Install Bike & Ped. Improvement \$1,000 FY 2003-04 City of Santa Clara Install Bike & Ped. Improvement \$1,000 FY 2003-04 City of Santa Clara Install Bike & Ped. Improvement \$1,000 FY 2003-04 City of Santa Clara Install Bike \$1,000 FY 2003-04 City of Santa Clara Install Bike \$1,000 FY			· · · · · · · · · · · · · · · · · · ·		
FY 2003-04 Palo Alto Ped. Walkway Lighted Warning System \$20,000 FY 2003-04 City of San Jose ADA Wheel Chair Curb & Ramp Install. \$100,000 FY 2003-04 City of San Jose Certified TDA Fiscal Audit \$9,000 FY 2003-04 City of San Jose Murdock Park Bridge over San Tomas \$100,000 FY 2003-04 City of San Jose Ped & Bike Facility Signing & Striping \$100,000 FY 2003-04 City of San Jose Ped & Bike Safety Education \$50,000 FY 2003-04 City of San Jose Pedro Street Sidewalk Improvement \$124,434 FY 2003-04 City of San Jose Street Sidewalk Improvement \$147,435 FY 2003-04 City of Santa Clara Certified TDA Fiscal Audit \$5,000 FY 2003-04 City of Santa Clara Install Bike & Ped. Improvements \$61,815 FY 2003-04 City of Santa Clara Update City's Existing Bike Plan & \$3,900					
FY 2003-04 City of San Jose ADA Wheel Chair Curb & Ramp Install. \$ 100,000 FY 2003-04 City of San Jose Certified TDA Fiscal Audit \$ 9,000 FY 2003-04 City of San Jose Murdock Park Bridge over San Tomas \$ 100,000 FY 2003-04 City of San Jose Ped & Bike Facility Signing & Striping \$ 100,000 FY 2003-04 City of San Jose Ped & Bike Safety Education \$ 50,000 FY 2003-04 City of San Jose Pedro Street Sidewalk Improvement \$ 124,434 FY 2003-04 City of San Jose Street Sidewalk Improvement \$ 147,435 FY 2003-04 City of Santa Clara Certified TDA Fiscal Audit \$ 5,000 FY 2003-04 City of Santa Clara Install Bike & Ped. Improvement \$ 61,815 FY 2003-04 City of Santa Clara Update City's Existing Bike Plan & \$ 3,900 FY 2003-04 City of Santa Clara Update City's Existing Bike Plan & \$ 3,900 FY 2003-04 City of Santa Clara Update City's Existing Bike Plan & \$ 3,900 FY 2003-04 City of Santa Clara Update City's Existing Bike Plan & \$ 3,900 FY 2003-04 City of Santa Clara Update City's Existing Bike Plan & \$ 3,900 FY 2003-04 City of Santa Clara Update City's Existing Bike Plan & \$ 3,900 FY 2003-04 City of Santa Clara Update City's Existing Bike Plan & \$ 3,900 FY 2003-04 City of Santa Clara Update City's Existing Bike Plan & \$ 3,900 FY 2003-04 City of Santa Clara Update City's Existing Bike Plan & \$ 3,900 FY 2003-04 City of Santa Clara Update City's Existing Bike Plan & \$ 3,900 FY 2003-04 City of Santa Clara Update City's Existing Bike Plan & \$ 3,900 FY 2003-04 City of Santa Clara Update City's Existing Bike Plan & \$ 3,900 FY 2003-04 City of Santa Clara Update City's Existing Bike Plan & \$ 3,900 FY 2003-04 City of Santa Clara Update City's Existing Bike Plan & \$ 3,900 FY 2003-04 City of Santa Clara Update City's Existing Bike Plan & \$ 3,900 FY 2003-04 City of Santa Clara Update City's Existing Bike Plan & \$ 3,900 FY 2003-04 City of Santa Clara Update City's Existing Bike Plan & \$ 3,900 FY 2003-04 City of Santa Clara Update City's Existing Bike Plan & \$ 3,900 FY 2003-04 City of Santa Clara Update City's Existing Bike Plan & \$ 3,900 FY 2003-04			· · · · · · · · · · · · · · · · · · ·		
FY 2003-04 City of San Jose Certified TDA Fiscal Audit \$9,000 FY 2003-04 City of San Jose Murdock Park Bridge over San Tomas \$100,000 FY 2003-04 City of San Jose Ped & Bike Facility Signing & Striping \$100,000 FY 2003-04 City of San Jose Ped & Bike Safety Education \$50,000 FY 2003-04 City of San Jose Pedro Street Sidewalk Improvement \$124,434 FY 2003-04 City of San Jose Street Sidewalk Improvement \$147,435 FY 2003-04 City of Santa Clara Certified TDA Fiscal Audit \$5,000 FY 2003-04 City of Santa Clara Install Bike & Ped. Improvements \$61,815 FY 2003-04 City of Santa Clara Update City's Existing Bike Plan & \$3,900					20,000
FY 2003-04 City of San Jose Murdock Park Bridge over San Tomas \$ 100,000 FY 2003-04 City of San Jose Ped & Bike Facility Signing & Striping \$ 100,000 FY 2003-04 City of San Jose Ped & Bike Safety Education \$ 50,000 FY 2003-04 City of San Jose Pedro Street Sidewalk Improvement \$ 124,434 FY 2003-04 City of San Jose Street Sidewalk Improvement \$ 147,435 FY 2003-04 City of Santa Clara Certified TDA Fiscal Audit \$ 5,000 FY 2003-04 City of Santa Clara Install Bike & Ped. Improvement \$ 61,815 FY 2003-04 City of Santa Clara Update City's Existing Bike Plan & \$ 3,900 FY 2003-04 City of Santa Clara Update City's Existing Bike Plan & \$ 3,900 FY 2003-04 City of Santa Clara Update City's Existing Bike Plan & \$ 3,900 FY 2003-04 City of Santa Clara Update City's Existing Bike Plan & \$ 3,900 FY 2003-04 City of Santa Clara Update City's Existing Bike Plan & \$ 3,900 FY 2003-04 City of Santa Clara Update City's Existing Bike Plan & \$ 3,900 FY 2003-04 City of Santa Clara Update City's Existing Bike Plan & \$ 3,900 FY 2003-04 City of Santa Clara Update City's Existing Bike Plan & \$ 3,900 FY 2003-04 City of Santa Clara Update City's Existing Bike Plan & \$ 3,900 FY 2003-04 City of Santa Clara Update City's Existing Bike Plan & \$ 3,900 FY 2003-04 City of Santa Clara Update City's Existing Bike Plan & \$ 3,900 FY 2003-04 City of Santa Clara Update City's Existing Bike Plan & \$ 3,900 FY 2003-04 City of Santa Clara Update City's Existing Bike Plan & \$ 3,900 FY 2003-04 City of Santa Clara Update City's Existing Bike Plan & \$ 3,900 FY 2003-04 City of Santa Clara Update City's Existing Bike Plan & \$ 3,900 FY 2003-04 City of Santa Clara Update City's Existing Bike Plan & \$ 3,900 FY 2003-04 City of Santa Clara Update City's Existing Bike Plan & \$ 3,900 FY 2003-04 City of Santa Clara Update City's Existing Bike Plan & \$ 3,900 FY 2003-04 City of Santa Clara Update City's Existing Bike Plan & \$ 3,900 FY 2003-04 City of Santa Clara Update City's Existing Bike Plan & \$ 3,900 FY 2003-04 City of Santa Clara Update City's Existing Bike Plan & \$ 3,900 F		,	•		100,000
FY 2003-04 City of San Jose Ped & Bike Facility Signing & Striping \$ 100,000 FY 2003-04 City of San Jose Ped & Bike Safety Education \$ 50,000 FY 2003-04 City of San Jose Pedro Street Sidewalk Improvement \$ 124,434 FY 2003-04 City of San Jose Street Sidewalk Improvement \$ 147,435 FY 2003-04 City of Santa Clara Certified TDA Fiscal Audit \$ 5,000 FY 2003-04 City of Santa Clara Install Bike & Ped. Improvement \$ 61,815 FY 2003-04 City of Santa Clara Update City's Existing Bike Plan & \$ 3,900 FY 2003-04 City of Santa Clara Update City's Existing Bike Plan & \$ 3,900 FY 2003-04 City of Santa Clara Update City's Existing Bike Plan & \$ 3,900 FY 2003-04 City of Santa Clara Update City's Existing Bike Plan & \$ 3,900 FY 2003-04 City of Santa Clara Update City's Existing Bike Plan & \$ 3,900 FY 2003-04 City of Santa Clara Update City's Existing Bike Plan & \$ 3,900 FY 2003-04 City of Santa Clara Update City's Existing Bike Plan & \$ 3,900 FY 2003-04 City of Santa Clara Update City's Existing Bike Plan & \$ 3,900 FY 2003-04 City of Santa Clara Update City's Existing Bike Plan & \$ 3,900 FY 2003-04 City of Santa Clara Update City's Existing Bike Plan & \$ 3,900 FY 2003-04 City of Santa Clara Update City's Existing Bike Plan & \$ 3,900 FY 2003-04 City of Santa Clara Update City's Existing Bike Plan & \$ 3,900 FY 2003-04 City of Santa Clara Update City's Existing Bike Plan & \$ 3,900 FY 2003-04 City of Santa Clara Update City's Existing Bike Plan & \$ 3,900 FY 2003-04 City of Santa Clara Update City's Existing Bike Plan & \$ 3,900 FY 2003-04 City of Santa Clara Update City's Existing Bike Plan & \$ 3,900 FY 2003-04 City of Santa Clara Update City's Existing Bike Plan & \$ 3,900 FY 2003-04 City of Santa Clara Update City's Existing Bike Plan & \$ 3,900 FY 2003-04 City of Santa Clara Update City's Existing Bike Plan & \$ 3,900 FY 2003-04 City of Santa Clara Update City's Existing Bike Plan & \$ 3,900 FY 2003-04 City of Santa Clara Update City's Existing Bike Plan & \$ 3,900 FY 2003-04 City of Santa Clara Update City's Existing Bike Plan & \$ 3,900		<u> </u>			9,000
FY 2003-04 City of San Jose Ped & Bike Safety Education \$50,000 FY 2003-04 City of San Jose Pedro Street Sidewalk Improvement \$124,434 FY 2003-04 City of San Jose Street Sidewalk Improvement \$147,435 FY 2003-04 City of Santa Clara Certified TDA Fiscal Audit \$5,000 FY 2003-04 City of Santa Clara Install Bike & Ped. Improvements \$61,815 FY 2003-04 City of Santa Clara Update City's Existing Bike Plan & \$3,900	FY 2003-04	<u> </u>			100,000
FY 2003-04 City of San Jose Pedro Street Sidewalk Improvement \$ 124,434 FY 2003-04 City of San Jose Street Sidewalk Improvement \$ 147,435 FY 2003-04 City of Santa Clara Certified TDA Fiscal Audit \$ 5,000 FY 2003-04 City of Santa Clara Install Bike & Ped. Improvements \$ 61,815 FY 2003-04 City of Santa Clara Update City's Existing Bike Plan & \$ 3,900	FY 2003-04	,			100,000
FY 2003-04 City of San Jose Street Sidewalk Improvement \$ 147,435 FY 2003-04 City of Santa Clara Certified TDA Fiscal Audit \$ 5,000 FY 2003-04 City of Santa Clara Install Bike & Ped. Improvements \$ 61,815 FY 2003-04 City of Santa Clara Update City's Existing Bike Plan & \$ 3,900	FY 2003-04	,	· · · · · · · · · · · · · · · · · · ·		50,000
FY 2003-04 City of Santa Clara Certified TDA Fiscal Audit \$ 5,000 FY 2003-04 City of Santa Clara Install Bike & Ped. Improvements \$ 61,815 FY 2003-04 City of Santa Clara Update City's Existing Bike Plan & \$ 3,900 FY 2003-04 City of Santa Clara Update City's Existing Bike Plan & \$ 3,900 FY 2003-04 City of Santa Clara	FY 2003-04	,			124,434
FY 2003-04 City of Santa Clara Install Bike & Ped. Improvements \$ 61,815 FY 2003-04 City of Santa Clara Update City's Existing Bike Plan & \$ 3,900	FY 2003-04		· · · · · · · · · · · · · · · · · · ·		147,435
FY 2003-04 City of Santa Clara Update City's Existing Bike Plan & \$ 3,900	FY 2003-04				5,000
	FY 2003-04				61,815
FY 2003-04 Santa Clara County Bike Detector @ various Intersections \$ 58,118	FY 2003-04		Update City's Existing Bike Plan &		3,900
	FY 2003-04	Santa Clara County	Bike Detector @ various Intersections	\$	58,118

# TCM B: Bicycle/Pedestrian Program TDA ARTICLE 3 [Transportation Development Act Funds for Bicycle and Pedestrian Projects]

FY 2003-04   City of Sunnyvale   Saratoga Avenue Walkway Project   \$ 17256		SPONSOR	PROJECT NAME	Α	MOUNT
FY 2003-04   City of Sunnyvele	FY 2003-04	Santa Clara County	Path along McKee Rd. bet Staples Ave.	\$	50,000
FY 2003-04 San Francisco City and County FY 2003-04 City of Half Moon Bay Construct Rt. 92 Bicycle Lanes and City of Half Moon Bay Construct Rt. 92 Bicycle Lanes and City of Pacifica Milagra Drive Overcrossing at State S 240,000 FY 2003-04 City of Pacifica Milagra Drive Overcrossing at State S 240,000 FY 2003-04 City of San Mateo Crystal Springs Rd. Traffic Signal S 20,000 FY 2003-04 City of San Mateo Bikeway Detection Units S 30,000 FY 2003-04 City of San Mateo Bikeway Detection Units S 30,000 FY 2003-04 City of San Mateo Bikeway Detection Units S 30,000 FY 2003-04 City of San Mateo Bikeway Detection Units S 30,000 FY 2003-04 South San Francisco Construct San Francisco Bay Trail S 100,000 FY 2003-04 City of Benicia Park Road Bike/Ped Improvements S 100,000 FY 2003-04 City of Benicia Park Road Bike/Ped Improvements S 100,000 FY 2003-04 City of Benicia Park Road Bike/Ped Improvements S 100,000 FY 2003-04 City of Suisun City Central County Bikeway S 25,000 FY 2003-04 City of Suisun City Central County Bikeway S 25,000 FY 2003-04 City of Petalubrum Washington Creek Multi-Se Path S 2003-04 City of Petalubrum Washington Creek Multi-Se Path S 2003-04 City of Petalubrum Washington Creek Multi-Se Path S 2003-04 City of Petalubrum Washington Creek Multi-Se Path S 2003-04 City of Petalubrum Washington Creek Multi-Se Path S 2003-05 FY 2003-05 Alameda County Conduct a planning study & develop S 38,000 FY 2004-05 Alameda County Conduct a planning study & develop S 38,000 FY 2004-05 City of Bericley Conduct a planning study & develop S 38,000 FY 2004-05 City of Bericley Conduct bicycle plan study S 20,000 FY 2004-05 City of Bericley Conduct bicycle plan study S 20,000 FY 2004-05 City of Bericley Conduct bicycle plan study S 20,000 FY 2004-05 City of Bericley Conduct a planning study & develop S 38,000 FY 2004-05 City of Bericley Conduct a planning study for beyclepled plan S 20,000 FY 2004-05 City of Bericley Conduct a planning study for beyclepled S 30,000 FY 2004-05 City of Bericley Conduct a planning study for beyclepled	FY 2003-04	City of Saratoga	Saratoga Avenue Walkway Project	\$	17,254
FY 2003-04	FY 2003-04	City of Sunnyvale	Calabazas Creek Trail	\$	50,152
FY 2003-04   City of Pacifica   Construct Rt. 92 Bicycle Lanes and   \$ 485,148   FY 2003-04   City of San Bruno   Crystal Springs Rd. Traffic Signal   \$ 20,000   FY 2003-04   City of San Mateo   Bikeway Detection Units   \$ 30,000   FY 2003-04   City of San Mateo   Bikeway Detection Units   \$ 30,000   FY 2003-04   City of San Mateo   Bikeway Detection Units   \$ 30,000   FY 2003-05   City of San Mateo   Crystal Springs Rd. Traffic Signal   \$ 100,000   FY 2003-04   South San Francisco   Construct San Francisco Bay Trail   \$ 100,000   FY 2003-04   South San Francisco   Construct San Francisco Bay Trail   \$ 100,000   FY 2003-04   City of Benicia   Park Road Bike/Ped Improvements   \$ 160,000   FY 2003-04   City of Benicia   Park Road Bike/Ped Improvements   \$ 160,000   FY 2003-04   City of Suisun City   Central County Bikeway   \$ 25,000   FY 2003-04   City of Suisun City   Central County Bikeway   \$ 25,000   FY 2003-04   City of Suisun City   Central County Bikeway   \$ 25,000   FY 2003-04   City of Petaluma   Washington Creek Multi-Use Path   \$ 75,000   FY 2003-04   City of Petaluma   Washington Creek Multi-Use Path   \$ 75,000   FY 2003-04   City of Petaluma   Washington Creek Multi-Use Path   \$ 75,000   FY 2003-05   City of Petaluma   Washington Creek Multi-Use Path   \$ 75,000   FY 2004-05   Alameda County   Conduct a planning study & develop   \$ 38,000   FY 2004-05   Alameda County   Conduct a planning study & develop   \$ 38,000   FY 2004-05   City of Berkeley   Contract with a qualified consultant   \$ 34,281   FY 2004-05   City of Berkeley   Contract with a qualified consultant   \$ 34,281   FY 2004-05   City of Berkeley   Contract with a qualified consultant   \$ 34,281   FY 2004-05   City of Berkeley   Contract with a qualified consultant   \$ 34,281   FY 2004-05   City of Berkeley   Contract with a qualified consultant   \$ 34,281   FY 2004-05   City of Berkeley   Contract with a qualified consultant   \$ 34,281   FY 2004-05   City of Berkeley   Contract with a qualified consultant   \$ 34,281   FY 2004-05   City o	FY 2003-04	San Francisco City and County	Bicycle Projects	\$	404,000
FY 2003-04 City of Pacifica FY 2003-04 City of San Buron Cystal Springs Rt. Traffic Signal S 20,000 FY 2003-04 City of San Mateo Bikeway Detection Units S 30,000 FY 2003-04 City of San Mateo Regional Baytront Trail Upgrade S 150,000 FY 2003-04 South San Francisco Construct San Francisco Baytrail S 100,000 FY 2003-04 South San Francisco Construct San Francisco Baytrail S 100,000 FY 2003-04 South San Francisco Construct San Francisco Baytrail S 100,000 FY 2003-04 South San Francisco Construct San Francisco Baytrail S 100,000 FY 2003-04 City of Benicia Park Road Bike/Ped Improvements S 160,000 FY 2003-04 City of Sulsun City Central County Bikeway S 25,000 FY 2003-04 City of Sulsun City Central County Bikeway City of Healdsburg Foss Creek Northwestern Pacific Multi- S 99,658 FY 2003-04 City of Petaluma Washington Creek Multi-Use Path S 175,000 FY 2003-04 City of Petaluma Washington Creek Multi-Use Path S 175,000 FY 2003-04 City of Santa Rosa Sonoma Ave. Bike Lanes Phase II S 50,000 FY 2003-04 Alameda County Old Redwood Highway Class II Bike Lanes S 350,000 FY 2004-05 Alameda County Conduct a planning study & develop Alameda County Conduct a planning study & develop S 38,000 FY 2004-05 Alameda County Sign & stripe 0.6 miles of 6-foot wide S 100,000 FY 2004-05 City of Berkeley Contract with a qualified consultant S 42,281 FY 2004-05 City of Hayward Design & construct ADA wheel chair S 204-05 City of Hayward Design & construct ADA wheel chair S 204-05 City of Pleasanton FY 2004-05 City of Hayward Design & construct ADA wheel chair S 204-05 City of Pleasanton FY 2004-05 City of Pleasanton FY 2004-05 City of Hayward Design & construct ADA wheel chair S 204-05 City of Pleasanton FY 2004-05 City of Hayward Design & construct ADA wheel chair S 204-05 City of Hayward Design & construct ADA wheel chair S 204-05 City of Hayward Design & construct ADA wheel chair S 204-05 City of Direction City of San Leandro FY 2004-05 City of Martinez F	FY 2003-04	San Francisco City and County	Pedestrian Projects	\$	300,000
FY 2003-04   City of San Bruno	FY 2003-04	City of Half Moon Bay	Construct Rt. 92 Bicycle Lanes and	\$	485,146
FY 2003-04   City of San Bruno	FY 2003-04	City of Pacifica	Milagra Drive Overcrossing at State	\$	240,000
FY 2003-04	FY 2003-04	City of San Bruno	Crystal Springs Rd. Traffic Signal	\$	20,000
FY 2003-04   South San Francisco   Construct San Francisco Bay Trail   \$ 100,000   FY 2003-04   City of Benicia   Park Road Bike/Ped Improvements   \$ 160,000   FY 2003-04   City of Benicia   Park Road Bike/Ped Improvements   \$ 160,000   FY 2003-04   City of South County   Dixon to Davis Bike Route   \$ 125,000   FY 2003-04   City of Suisun City   Central County Bikeway   \$ 25,000   FY 2003-04   City of Healdsburg   Foss Creek Northwestern Pacific Multi-   \$ 96,695   FY 2003-04   City of Petaluma   Washington Creek Multi-Use Path   \$ 175,000   FY 2003-04   City of Fanta Rosa   Sonoma Ave, Bike Lanes Phase II   \$ 50,000   FY 2003-04   City of Santa Rosa   Sonoma Ave, Bike Lanes Phase II   \$ 50,000   FY 2003-04   Sonoma County   Old Redwood Highway Class II Bike Lanes   \$ 350,000   FY 2004-05   Alameda County   Conduct a planning study & develop   \$ 38,000   FY 2004-05   Alameda County   Conduct a planning study & develop   \$ 38,000   FY 2004-05   City of Berkeley   Contract with a qualified consultant   \$ 34,281   FY 2004-05   City of Berkeley   Educate children about bicycle safety   \$ 30,000   FY 2004-05   City of Berkeley   Educate children about bicycle safety   \$ 30,000   FY 2004-05   City of Inayward   Design & construct ADA wheel chair   \$ 88,925   FY 2004-05   City of Inayward   Design & construct ADA wheel chair   \$ 88,925   FY 2004-05   City of Inayward   Design & construct ADA wheel chair   \$ 88,925   FY 2004-05   City of Inayward   Design & construct ADA wheel chair   \$ 88,925   FY 2004-05   City of Inayward   Design & construct ADA wheel chair   \$ 6,885   FY 2004-05   City of Inamoth   Preserve Golf Course   \$ 75,000   FY 2004-05   City of San Leandro   Install curb ramps, accessible ped.   \$ 41,438   FY 2004-05   City of San Leandro   Install curb ramps, accessible ped.   \$ 50,004   FY 2004-05   City of San Leandro   Install curb ramps, accessible ped.   \$ 50,004   FY 2004-05   City of San Leandro   Install curb ramps, accessible ped.   \$ 50,004   FY 2004-05   City of San Leandro   Install curb ram	FY 2003-04	City of San Mateo	Bikeway Detection Units	\$	30,000
FY 2003-04   South San Francisco   Construct San Francisco Bay Trail   \$ 100,000   FY 2003-04   City of Benicia   Park Road Bike/Ped Improvements   \$ 160,000   FY 2003-04   City of Benicia   Park Road Bike/Ped Improvements   \$ 160,000   FY 2003-04   City of South County   Dixon to Davis Bike Route   \$ 125,000   FY 2003-04   City of Suisun City   Central County Bikeway   \$ 25,000   FY 2003-04   City of Healdsburg   Foss Creek Northwestern Pacific Multi-   \$ 96,695   FY 2003-04   City of Petaluma   Washington Creek Multi-Use Path   \$ 175,000   FY 2003-04   City of Fanta Rosa   Sonoma Ave, Bike Lanes Phase II   \$ 50,000   FY 2003-04   City of Santa Rosa   Sonoma Ave, Bike Lanes Phase II   \$ 50,000   FY 2003-04   Sonoma County   Old Redwood Highway Class II Bike Lanes   \$ 350,000   FY 2004-05   Alameda County   Conduct a planning study & develop   \$ 38,000   FY 2004-05   Alameda County   Conduct a planning study & develop   \$ 38,000   FY 2004-05   City of Berkeley   Contract with a qualified consultant   \$ 34,281   FY 2004-05   City of Berkeley   Educate children about bicycle safety   \$ 30,000   FY 2004-05   City of Berkeley   Educate children about bicycle safety   \$ 30,000   FY 2004-05   City of Inayward   Design & construct ADA wheel chair   \$ 88,925   FY 2004-05   City of Inayward   Design & construct ADA wheel chair   \$ 88,925   FY 2004-05   City of Inayward   Design & construct ADA wheel chair   \$ 88,925   FY 2004-05   City of Inayward   Design & construct ADA wheel chair   \$ 88,925   FY 2004-05   City of Inayward   Design & construct ADA wheel chair   \$ 6,885   FY 2004-05   City of Inamoth   Preserve Golf Course   \$ 75,000   FY 2004-05   City of San Leandro   Install curb ramps, accessible ped.   \$ 41,438   FY 2004-05   City of San Leandro   Install curb ramps, accessible ped.   \$ 50,004   FY 2004-05   City of San Leandro   Install curb ramps, accessible ped.   \$ 50,004   FY 2004-05   City of San Leandro   Install curb ramps, accessible ped.   \$ 50,004   FY 2004-05   City of San Leandro   Install curb ram	FY 2003-04	City of San Mateo	Regional Bayfront Trail Upgrade	\$	150,000
FY 2003-04         City of Benicia         Park Road Bike/Ped Improvements         \$ 160,000           FY 2003-04         Solano County         Dixon to Davis Bike Roufe         \$ 125,000           FY 2003-04         City of Suisun City         Central County Bikeway         \$ 25,000           FY 2003-04         City of Healdsburg         Foss Creek Northwestern Pacific Multi-         \$ 99,695           FY 2003-04         City of Santa Rosa         Sonoma Ave. Bike Lanes Phase II         \$ 175,000           FY 2003-04         City of Santa Rosa         Sonoma Ave. Bike Lanes Phase II         \$ 50,000           FY 2004-05         Sonoma County         Old Redwood Highway Class II Bike Lanes         \$ 350,000           FY 2004-05         Sonoma County         Old Redwood Highway Class II Bike Lanes         \$ 360,000           FY 2004-05         Alameda County         Conduct bicycle plan study         \$ 56,650           FY 2004-05         Alameda County         Conduct bicycle plan study         \$ 56,650           FY 2004-05         City of Berkeley         Conduct bicycle plan study         \$ 34,281           FY 2004-05         City of Berkeley         Conduct bicycle plan study         \$ 34,281           FY 2004-05         City of Berkeley         City of Berkeley         Educate children about bicycle safety         \$ 30,000 <td>FY 2003-04</td> <td>South San Francisco</td> <td>Construct San Francisco Bay Trail</td> <td>\$</td> <td>100,000</td>	FY 2003-04	South San Francisco	Construct San Francisco Bay Trail	\$	100,000
FY 2003-04   City of Benicia	FY 2003-04	South San Francisco	Orange Avenue Intersection Improve.	\$	100,000
FY 2003-04   Solano County   Dixon to Davis Bike Route   \$ 125,000	FY 2003-04	City of Benicia		\$	160,000
FY 2003-04 City of Suisun City FY 2003-04 City of Healdsburg Foss Creek Northwestern Pacific Multi- FY 2003-04 City of Petaluma Washington Creek Multi-Use Path \$ 175,000 FY 2003-04 City of Santa Rosa Sonoma Ave. Bike Lanes Phase II \$ 50,000 FY 2003-04 Sonoma County Old Redwood Highway Class II Bike Lanes \$ 350,000 FY 2004-05 Alameda County Conduct a planning study & develop \$ 38,000 FY 2004-05 Alameda County Conduct bicycle plan study \$ 59,650 FY 2004-05 Alameda County Conduct bicycle plan study \$ 59,650 FY 2004-05 City of Berkeley Contract with a qualified consultant \$ 34,281 FY 2004-05 City of Berkeley Contract with a qualified consultant \$ 34,281 FY 2004-05 City of Berkeley Educate children about bicycle safety \$ 30,000 FY 2004-05 City of Hayward Design & construct ADA wheel chair \$ 27,009 FY 2004-05 City of Hayward Design & construct ADA wheel chair \$ 88,925 FY 2004-05 City of Newark Design & construct ADA wheel chair \$ 27,009 FY 2004-05 City of Piedmont Design & construct ADA wheel chair \$ 77,000 FY 2004-05 City of Piedmont Design & construct ADA wheel chair \$ 77,000 FY 2004-05 City of Piedmont Design & construct ADA wheel chair \$ 77,000 FY 2004-05 City of Piedmont Design & construct ADA wheel chair \$ 77,000 FY 2004-05 City of San Leandro Install curb ramps, accessible ped. \$ 41,438 FY 2004-05 City of San Leandro Install curb ramps, accessible ped. \$ 50,002 FY 2004-05 City of San Leandro Install curb ramps, accessible ped. \$ 50,002 FY 2004-05 City of San Leandro Install curb ramps, accessible ped. \$ 50,002 FY 2004-05 City of San Leandro Install curb ramps, accessible ped. \$ 6,862 FY 2004-05 City of San Leandro Install curb ramps, accessible ped. \$ 50,002 FY 2004-05 City of San Leandro Install curb ramps, accessible ped. \$ 6,862 FY 2004-05 City of San Leandro Install curb ramps, accessible ped. \$ 6,862 FY 2004-05 City of San Leandro Install install curb ramps, accessible ped. \$ 7,500 FY 2004-05 City of San Leandro Install install curb ramps, accessible ped. \$ 8,000 FY 2004-05 City of San Leandro Install cur	FY 2003-04	Solano County	Dixon to Davis Bike Route		125,000
FY 2003-04         City of Petaluma         Washington Creek Multi-Use Path         \$ 99.695           FY 2003-04         City of Petaluma         Washington Creek Multi-Use Path         \$ 175.000           FY 2003-04         City of Santa Rosa         Sonoma Ave. Bike Lanes Phase II         \$ 50.000           FY 2004-05         Alarneda County         Old Redwood Highway Class II Bike Lanes         \$ 350,000           FY 2004-05         Alarneda County         Conduct bicycle plan study         \$ 59,650           FY 2004-05         Alarneda County         Conduct bicycle plan study         \$ 59,650           FY 2004-05         Alarneda County         Sign & stripe 0.6 miles of 6-foot wide         \$ 100,000           FY 2004-05         City of Berkeley         Contract with a qualified consultant         \$ 34,281           FY 2004-05         City of Berkeley         Educate children about bicycle safety         \$ 30,000           FY 2004-05         City of Flayward         Design & construct ADA wheel chair         \$ 88,925           FY 2004-05         City of Newark         Design & construct ADA wheel chair         \$ 8,8925           FY 2004-05         City of Newark         Design & construct ADA wheel chair         \$ 6,882           FY 2004-05         City of Newark         Design & construct ADA wheel chair         \$ 6,882     <	FY 2003-04	City of Suisun City	Central County Bikeway		25,000
FY 2003-04         City of Santa Rosa         Sonoma Ave. Bike Lanes Phase II         \$ 50,000           FY 2003-05         Sonoma County         Old Redwood Highway Class II Bike Lanes         \$ 350,000           FY 2004-05         Alameda County         Conduct a planning study & develop         \$ 38,000           FY 2004-05         Alameda County         Conduct bicycle plan study         \$ 59,650           FY 2004-05         Alameda County         Sign & stripe 0.6 miles of 6-foot wide         \$ 100,000           FY 2004-05         City of Berkeley         Contract with a qualified consultant         \$ 34,2281           FY 2004-05         City of Berkeley         Educate children about bicycle safety         \$ 30,000           FY 2004-05         City of Fremont         Stripe bike lanes, modify bike lane         \$ 121,168           FY 2004-05         City of Newark         Design & construct ADA wheel chair         \$ 89,925           FY 2004-05         City of Newark         Design & construct ADA wheel chair         \$ 6,852           FY 2004-05         City of Piedmont         Design & construct ADA wheel chair         \$ 6,852           FY 2004-05         City of San Leandro         Install curb ramps, accessible ped.         \$ 75,000           FY 2004-05         City of San Leandro         Install curb ramps, accessible ped. <td< td=""><td>FY 2003-04</td><td>City of Healdsburg</td><td>Foss Creek Northwestern Pacific Multi-</td><td>\$</td><td>99,695</td></td<>	FY 2003-04	City of Healdsburg	Foss Creek Northwestern Pacific Multi-	\$	99,695
FY 2003-04         City of Santa Rosa         Sonoma Ave. Bike Lanes Phase II         \$ 50,000           FY 2003-05         Sonoma County         Old Redwood Highway Class II Bike Lanes         \$ 350,000           FY 2004-05         Alameda County         Conduct a planning study & develop         \$ 35,000           FY 2004-05         Alameda County         Conduct a planning study & develop         \$ 36,000           FY 2004-05         Alameda County         Conduct bicycle plan study         \$ 59,650           FY 2004-05         City of Berkeley         Contract with a qualified consultant         \$ 34,228           FY 2004-05         City of Berkeley         Educate children about bicycle safety         \$ 30,000           FY 2004-05         City of Fremont         Stripe bike lanes, modify bike lane         \$ 121,168           FY 2004-05         City of I Hayward         Design & construct ADA wheel chair         \$ 89,255           FY 2004-05         City of Newark         Design & construct ADA wheel chair         \$ 27,009           FY 2004-05         City of Piedmont         Design & construct ADA wheel chair         \$ 6,852           FY 2004-05         City of Piedmont         Design & construct ADA wheel chair         \$ 6,852           FY 2004-05         City of Egesanton         Presserve Golf Course         \$ 75,000 <td>FY 2003-04</td> <td>City of Petaluma</td> <td>Washington Creek Multi-Use Path</td> <td>\$</td> <td>175,000</td>	FY 2003-04	City of Petaluma	Washington Creek Multi-Use Path	\$	175,000
FY 2003-04         Sonoma County         Old Redwood Highway Class II Bike Lanes         \$ 350,000           FY 2004-05         Alameda County         Conduct a planning study & develop         \$ 38,000           FY 2004-05         Alameda County         Conduct bicycle plan study         \$ 59,650           FY 2004-05         Alameda County         Sign & stripe 0.6 miles of 6-foot wide         \$ 100,000           FY 2004-05         City of Berkeley         Contract with a qualified consultant         \$ 34,281           FY 2004-05         City of Berkeley         Educate children about bicycle safety         \$ 30,000           FY 2004-05         City of Fremont         Stripe bike lanes, modify bike lane         \$ 121,168           FY 2004-05         City of Hayward         Design & construct ADA wheel chair         \$ 88,925           FY 2004-05         City of Piedmont         Design & construct ADA wheel chair         \$ 75,000           FY 2004-05         City of Piedmont         Design & construct ADA wheel chair         \$ 6,852           FY 2004-05         City of Piedmont         Design & construct ADA wheel chair         \$ 6,852           FY 2004-05         City of Piedmont         Design & construct ADA wheel chair         \$ 6,852           FY 2004-05         City of Fremont         Design & construct ADA wheel chair         \$ 6,85	FY 2003-04				50,000
FY 2004-05 Alameda County Conduct a planning study & develop \$ 38,000 FY 2004-05 Alameda County Conduct bicycle plan study \$ 59,650 FY 2004-05 City of Berkeley Contract with a qualified consultant \$ 34,281 FY 2004-05 City of Berkeley Educate children about bicycle safety \$ 30,000 FY 2004-05 City of Berkeley Educate children about bicycle safety \$ 30,000 FY 2004-05 City of Hayward Design & construct ADA wheel chair \$ 88,925 FY 2004-05 City of Hayward Design & construct ADA wheel chair \$ 88,925 FY 2004-05 City of Hayward Design & construct ADA wheel chair \$ 27,009 FY 2004-05 City of Pleasanton Preserve Golf Course \$ 75,000 FY 2004-05 City of Pleasanton Preserve Golf Course \$ 75,000 FY 2004-05 City of Pleasanton Preserve Golf Course \$ 75,000 FY 2004-05 City of San Leandro Install curb ramps, accessible ped. \$ 41,438 FY 2004-05 City of San Leandro Install curb ramps, accessible ped. \$ 50,024 FY 2004-05 City of San Leandro Install curb ramps, accessible ped. \$ 8,000 FY 2004-05 City of Fantich Improve curbs, ramps, crosswalk, signs \$ 80,000 FY 2004-05 City of Fantich Improve curbs, ramps, crosswalk, signs \$ 80,000 FY 2004-05 City of Frentwood Install lighted crosswalk and flashing lights \$ 31,500 FY 2004-05 City of Erentwood Install lighted crosswalk and flashing lights \$ 31,500 FY 2004-05 City of Erentwood Install lighted crosswalk and flashing lights \$ 31,500 FY 2004-05 City of Erentwood Install lighted crosswalk and flashing lights \$ 31,500 FY 2004-05 City of Electrito Conduct a planning study for bicycle/ped needs \$ 26,500 FY 2004-05 City of Lafayette Construct 125 feet of 5-foot wide \$ 50,004 FY 2004-05 City of Firstburg Replace the two existing unsafe bridges \$ 90,000 FY 2004-05 City of Firstburg Replace the two existing unsafe bridges \$ 90,000 FY 2004-05 City of Firstburg Construct Class II and Class III \$ 51,000 FY 2004-05 City of San Rafel Contract Class II and Class III \$ 51,000 FY 2004-05 City of San Rafel Contract Class II shelved path \$ 20,000 FY 2004-05 City of San Rafel Contract Class II bicke/ped path	FY 2003-04	Sonoma County	Old Redwood Highway Class II Bike Lanes		350,000
FY 2004-05         Alameda County         Conduct bicycle plan study         \$ 59,650           FY 2004-05         Alameda County         Sign & stripe 0.6 miles of 6-foot wide         \$ 100,000           FY 2004-05         City of Berkeley         Contract with a qualified consultant         \$ 34,281           FY 2004-05         City of Berkeley         Educate children about bicycle safety         \$ 30,000           FY 2004-05         City of Fremont         Stripe bike lanes, modify bike lane         \$ 121,168           FY 2004-05         City of Hayward         Design & construct ADA wheel chair         \$ 88,925           FY 2004-05         City of Hewark         Design & construct ADA wheel chair         \$ 27,009           FY 2004-05         City of Piedmont         Design & construct ADA wheel chair         \$ 6,852           FY 2004-05         City of Pleasanton         Preserve Golf Course         \$ 75,000           FY 2004-05         City of Pleasanton         Preserve Golf Course         \$ 75,000           FY 2004-05         City of San Leandro         Install curb ramps, accessible ped.         \$ 41,438           FY 2004-05         City of San Leandro         Install curb ramps, accessible ped.         \$ 8,000           FY 2004-05         City of San Leandro         Install curb ramps, accessible ped.         \$ 8,000 </td <td>FY 2004-05</td> <td></td> <td><u> </u></td> <td></td> <td>-</td>	FY 2004-05		<u> </u>		-
FY 2004-05         Alameda County         Sign & stripe 0.6 miles of 6-foot wide         \$ 100,000           FY 2004-05         City of Berkeley         Contract with a qualified consultant         \$ 34,281           FY 2004-05         City of Fremont         Educate children about bicycle safety         \$ 30,000           FY 2004-05         City of Fremont         Stripe bike lanes, modify bike lane         \$ 121,168           FY 2004-05         City of Hayward         Design & construct ADA wheel chair         \$ 88,925           FY 2004-05         City of Newark         Design & construct ADA wheel chair         \$ 6,852           FY 2004-05         City of Pledmont         Design & construct ADA wheel chair         \$ 6,852           FY 2004-05         City of Pledmont         Design & construct ADA wheel chair         \$ 6,852           FY 2004-05         City of Pledmont         Design & construct ADA wheel chair         \$ 6,852           FY 2004-05         City of Pledmont         Design & construct ADA wheel chair         \$ 6,852           FY 2004-05         City of Pledmont         Design & construct ADA wheel chair         \$ 6,852           FY 2004-05         City of Pledmont         Design & construct ADA wheel chair         \$ 6,852           FY 2004-05         City of San Leandro         Install curb ramps, accessible ped. <td< td=""><td>FY 2004-05</td><td>·</td><td></td><td></td><td>59,650</td></td<>	FY 2004-05	·			59,650
FY 2004-05         City of Berkeley         Contract with a qualified consultant         \$ 34,281           FY 2004-05         City of Berkeley         Educate children about bicycle safety         \$ 30,000           FY 2004-05         City of Fremont         Stripe bike lanes, modify bike lane         \$ 121,168           FY 2004-05         City of Hayward         Design & construct ADA wheel chair         \$ 88,925           FY 2004-05         City of Newark         Design & construct ADA wheel chair         \$ 27,009           FY 2004-05         City of Piedmont         Design & construct ADA wheel chair         \$ 6,852           FY 2004-05         City of Piedmont         Design & construct ADA wheel chair         \$ 6,852           FY 2004-05         City of Piedmont         Preserve Golf Course         \$ 75,000           FY 2004-05         City of Pleasanton         Preserve Golf Course         \$ 75,000           FY 2004-05         City of San Leandro         Install curb ramps, accessible ped.         \$ 41,438           FY 2004-05         City of San Leandro         Install curb ramps, accessible ped.         \$ 50,024           FY 2004-05         City of Antioch         Improve curbs, ramps, crosswalk, signs         \$ 8,000           FY 2004-05         City of Brantwood         Install bid crosswalk and flashing lights         \$ 31,500	FY 2004-05	·			
FY 2004-05         City of Berkeley         Educate children about bicycle safety         \$ 30,000           FY 2004-05         City of Fremont         Stripe bike lanes, modify bike lane         \$ 121,168           FY 2004-05         City of Hayward         Design & construct ADA wheel chair         \$ 88,925           FY 2004-05         City of Newark         Design & construct ADA wheel chair         \$ 27,009           FY 2004-05         City of Piedmont         Design & construct ADA wheel chair         \$ 6,852           FY 2004-05         City of Piedmont         Preserve Golf Course         \$ 75,000           FY 2004-05         City of Piedmont         Preserve Golf Course         \$ 75,000           FY 2004-05         City of San Leandro         Install curb ramps, accessible ped.         \$ 50,024           FY 2004-05         City of San Leandro         Install curb ramps, accessible ped.         \$ 50,024           FY 2004-05         City of Antioch         Improve curbs, ramps, crosswalk, signs         \$ 80,000           FY 2004-05         City of Antioch         Improve curbs, ramps, accessible ped.         \$ 8,000           FY 2004-05         City of Antioch         Improve curbs, ramps, accessible ped.         \$ 31,500           FY 2004-05         City of Antioch         Improve curbs, ramps, accessible ped.         \$ 31,500	FY 2004-05	City of Berkeley	· ·		
FY 2004-05         City of Fremont         Stripe bike lanes, modify bike lane         \$ 121,168           FY 2004-05         City of Hayward         Design & construct ADA wheel chair         \$ 88,925           FY 2004-05         City of Newark         Design & construct ADA wheel chair         \$ 27,009           FY 2004-05         City of Piedmont         Design & construct ADA wheel chair         \$ 6,852           FY 2004-05         City of San Leandro         Install curb ramps, accessible ped.         \$ 75,000           FY 2004-05         City of San Leandro         Install curb ramps, accessible ped.         \$ 50,024           FY 2004-05         City of San Leandro         Install curb ramps, accessible ped.         \$ 6,802           FY 2004-05         City of San Leandro         Install curb ramps, accessible ped.         \$ 8,000           FY 2004-05         City of San Leandro         Install curb ramps, accessible ped.         \$ 8,000           FY 2004-05         City of Antioch         Improve curbs, ramps, crosswalk, signs         \$ 80,000           FY 2004-05         City of Brentwood         Install lighted crosswalk and flashing lights         \$ 31,500           FY 2004-05         City of San Leandro         Construct 500 ft of 4-to 6-foot wide bike/ped path         \$ 45,000           FY 2004-05         City of El Cerrito         Con	FY 2004-05	,			30,000
FY 2004-05 City of Hayward Design & construct ADA wheel chair \$ 88,925 FY 2004-05 City of Newark Design & construct ADA wheel chair \$ 27,009 FY 2004-05 City of Piedmont Design & construct ADA wheel chair \$ 6,852 FY 2004-05 City of Piedsanton Preserve Golf Course \$ 75,000 FY 2004-05 City of San Leandro Install curb ramps, accessible ped. \$ 41,438 FY 2004-05 City of San Leandro Install curb ramps, accessible ped. \$ 50,024 FY 2004-05 City of San Leandro Install curb ramps, accessible ped. \$ 50,024 FY 2004-05 City of San Leandro Install curb ramps, accessible ped. \$ 8,000 FY 2004-05 City of Antioch Improve curbs, ramps, crosswalk, signs \$ 80,000 FY 2004-05 City of Antioch Improve curbs, ramps, crosswalk, signs \$ 80,000 FY 2004-05 City of Brentwood Install lighted crosswalk and flashing lights \$ 31,500 FY 2004-05 City of Concord Construct 500 ft of 4-to 6-foot wide bike/ped path \$ 45,000 FY 2004-05 City of El Cerrito Conduct a planning study for bicycle/ped needs \$ 26,500 FY 2004-05 City of Install curb ramps accessible ped. \$ 10,000 FY 2004-05 City of Martinez Replace the two existing unsafe bridges \$ 90,000 FY 2004-05 City of Martinez Replace the two existing unsafe bridges \$ 90,000 FY 2004-05 City of Martinez Replace the two existing unsafe bridges \$ 90,000 FY 2004-05 City of Pittsburg Construct Class II and Class III \$ 51,000 FY 2004-05 City of Pittsburg Sign & stripe 3600 feet of 13-foot wide \$ 52,000 FY 2004-05 City of San Pablo Install bike/ped friendly lighting \$ 45,100 FY 2004-05 City of San Pablo Install bike/ped friendly lighting \$ 45,100 FY 2004-05 City of San Pablo Install bike/ped friendly lighting \$ 45,100 FY 2004-05 City of San Rafael Construct 2040 feet of 45-foot wide bike/ped path \$ 158,928 FY 2004-05 City of San Rafael Construct 6' wide sidewalk & stripe \$ 207,710 FY 2004-05 City of San Rafael Construct 6' wide sidewalk & stripe \$ 207,710 FY 2004-05 City of San Rafael Construct 10 miles of Class I bike-ped path \$ 270,881 FY 2004-05 City of Campbell Construct 10 miles of Class I bike-ped path \$ 27					121,168
FY 2004-05 City of Newark  Design & construct ADA wheel chair  \$ 27,009 FY 2004-05 City of Piedmont  Design & construct ADA wheel chair  \$ 6,852 FY 2004-05 City of Pleasanton  Preserve Golf Course  \$ 75,000 FY 2004-05 City of San Leandro  Install curb ramps, accessible ped.  \$ 41,438 FY 2004-05 City of San Leandro  Install curb ramps, accessible ped.  \$ 50,024 FY 2004-05 City of San Leandro  Install curb ramps, accessible ped.  \$ 8,000 FY 2004-05 City of Antioch  Improve curbs, ramps, crosswalk, signs  \$ 80,000 FY 2004-05 City of Brentwood  Install lighted crosswalk and flashing lights  \$ 31,500 FY 2004-05 City of Concord  Construct 500 ft of 4-to 6-foot wide bike/ped path  \$ 45,000 FY 2004-05 City of El Cerrito  Conduct a planning study for bicycle/ped needs  \$ 26,500 FY 2004-05 City of Lafayette  Construct 125 feet of 5-foot wide  \$ 10,000 FY 2004-05 City of Orinda  Develop a Lamorinda Trail Map & install  \$ 28,500 FY 2004-05 City of Pittsburg  Construct Class II and Class III  \$ 51,000 FY 2004-05 City of Pittsburg  Construct Class II and Class III  \$ 51,000 FY 2004-05 City of Pittsburg  Construct Class II and Class III  \$ 51,000 FY 2004-05 City of San Pablo  Install bick/ped friendly lighting  \$ 45,100 FY 2004-05 City of San Pablo  Install bick/ped friendly lighting  \$ 45,100 FY 2004-05 Contra Costa County  Construct 2040 feet of asphalt walkway  \$ 95,000 FY 2004-05 Contra Costa County  Construct 402 feet of 5-foot wide bike/ped path  \$ 201,000 FY 2004-05 Contra Costa County  Construct 402 feet of 5-foot wide bike/ped path  \$ 201,000 FY 2004-05 City of San Rafael  Construct 6' wide sidewalk & stripe  \$ 207,710 FY 2004-05 City of Sansalito  Construct 6' wide sidewalk & stripe  \$ 207,710 FY 2004-05 City of Sansalito  Construct 6' wide sidewalk & stripe  \$ 207,816 FY 2004-05 City of Calistoga  Construct 10,0 miles of Class I bike-ped path  \$ 270,881 FY 2004-05 City of Sansalito  Construct 10,0 miles of Class I bikeway  \$ 149,727 FY 2004-05 City of Campbell  Construct Class II bike lockers at J.D.  \$ 24,308 FY 2		+ '			
FY 2004-05 City of Piedmont Preserve Golf Course \$ 75,000 FY 2004-05 City of San Leandro Install curb ramps, accessible ped. \$ 50,024 FY 2004-05 City of San Leandro Install curb ramps, accessible ped. \$ 50,024 FY 2004-05 City of San Leandro Install curb ramps, accessible ped. \$ 50,024 FY 2004-05 City of San Leandro Install curb ramps, accessible ped. \$ 8,000 FY 2004-05 City of San Leandro Install curb ramps, accessible ped. \$ 8,000 FY 2004-05 City of San Leandro Install curb ramps, accessible ped. \$ 8,000 FY 2004-05 City of San Leandro Improve curbs, ramps, crosswalk, signs \$ 80,000 FY 2004-05 City of Brentwood Install lighted crosswalk and flashing lights \$ 31,500 FY 2004-05 City of Concord Construct 500 ft of 4-to 6-foot wide bike/ped path \$ 45,000 FY 2004-05 City of El Cerrito Conduct a planning study for bicycle/ped needs \$ 26,500 FY 2004-05 City of Lafayette Construct 125 feet of 5-foot wide \$ 10,000 FY 2004-05 City of Martinez Replace the two existing unsafe bridges \$ 90,000 FY 2004-05 City of Orinda Develop a Lamorinda Trail Map & install \$ 28,500 FY 2004-05 City of Pittsburg Construct Class II and Class III \$ 51,000 FY 2004-05 City of Pittsburg Sign & stripe 3600 feet of 13-foot wide \$ 52,000 FY 2004-05 City of San Pablo Install bike/ped friendly lighting \$ 45,100 FY 2004-05 City of Walnut Creek Construct 2040 feet of asphalt walkway \$ 95,000 FY 2004-05 Contra Costa County Construct 344 feet of 48-foot wide bike/ped path \$ 201,000 FY 2004-05 Contra Costa County Provide bicycle & pedestrian safety \$ 20,000 FY 2004-05 Contra Costa County Provide bicycle & pedestrian safety \$ 207,710 FY 2004-05 City of San Rafael Construct 6' wide sidewalk & stripe \$ 207,710 FY 2004-05 City of San Safael Construct 6' wide sidewalk & stripe \$ 207,710 FY 2004-05 City of San Safael Construct 6' wide sidewalk & stripe \$ 207,710 FY 2004-05 City of San Safael Construct 1.0 miles of Class I bikeway \$ 149,727 FY 2004-05 City of Campbell Construct Class II bike lockers at J.D. \$ 24,308 FY 2004-05 City of Campbell Construct Class II					
FY 2004-05 City of Pleasanton Preserve Golf Course \$ 75,000 FY 2004-05 City of San Leandro Install curb ramps, accessible ped. \$ 41,438 FY 2004-05 City of San Leandro Install curb ramps, accessible ped. \$ 50,024 FY 2004-05 City of San Leandro Install curb ramps, accessible ped. \$ 8,000 FY 2004-05 City of Antioch Improve curbs, ramps, crosswalk, signs \$ 80,000 FY 2004-05 City of Brentwood Install lighted crosswalk and flashing lights \$ 31,500 FY 2004-05 City of Brentwood Construct 500 ft of 4-to 6-foot wide bike/ped path \$ 45,000 FY 2004-05 City of El Cerrito Conduct a planning study for bicycle/ped needs \$ 26,500 FY 2004-05 City of Lafayette Construct 125 feet of 5-foot wide \$ 10,000 FY 2004-05 City of Martinez Replace the two existing unsafe bridges \$ 90,000 FY 2004-05 City of Orinda Develop a Lamorinda Trail Map & install \$ 28,500 FY 2004-05 City of Pittsburg Construct Class II and Class III \$ 51,000 FY 2004-05 City of San Pablo Install bike/ped friendly lighting \$ 45,100 FY 2004-05 City of San Pablo Install bike/ped friendly lighting \$ 45,100 FY 2004-05 City of San Pablo Construct 2040 feet of asphalt walkway \$ 95,000 FY 2004-05 City of San Pablo Install bike/ped friendly lighting \$ 45,100 FY 2004-05 Contra Costa County Construct 402 feet of 4.5-foot wide bike/ped path \$ 201,000 FY 2004-05 Contra Costa County Construct 402 feet of 5-foot wide bike/ped path \$ 158,928 FY 2004-05 Contra Costa County Provide bicycle & pedestrian safety \$ 20,000 FY 2004-05 City of San Rafael Construct 6' wide sidewalk & stripe \$ 186,290 FY 2004-05 City of Sausalito Construct 6' wide sidewalk & stripe \$ 186,290 FY 2004-05 City of Campbell Construct 1.0 miles of Class I bike-ped path \$ 270,881 FY 2004-05 City of Campbell Construct 1.0 miles of Class I bike-ped path \$ 158,000 FY 2004-05 City of Campbell Construct 1030' bike path \$ 107,622 FY 2004-05 City of Campbell Construct 1030' bike path \$ 107,622 FY 2004-05 City of Cimptoll Widen & regrade bicycle/Pedestrian \$ 515,600 FY 2004-05 City of Gilroy Comptoll Widen & regrade bicycle/P					
FY 2004-05 City of San Leandro Install curb ramps, accessible ped. \$ 41,438 FY 2004-05 City of San Leandro Install curb ramps, accessible ped. \$ 50,024 FY 2004-05 City of San Leandro Install curb ramps, accessible ped. \$ 8,000 FY 2004-05 City of Antioch Improve curbs, ramps, crosswalk, signs \$ 80,000 FY 2004-05 City of Brentwood Install lighted crosswalk and flashing lights \$ 31,500 FY 2004-05 City of Concord Construct 500 ft of 4-to 6-foot wide bike/ped path \$ 45,000 FY 2004-05 City of El Cerrito Conduct a planning study for bicycle/ped needs \$ 26,500 FY 2004-05 City of Lafayette Construct 125 feet of 5-foot wide \$ 10,000 FY 2004-05 City of Martinez Replace the two existing unsafe bridges \$ 90,000 FY 2004-05 City of Orinda Develop a Lamorinda Trail Map & install \$ 28,500 FY 2004-05 City of Pittsburg Construct Class II and Class III \$ 51,000 FY 2004-05 City of Pittsburg Sign & stripe 3600 feet of 13-foot wide \$ 52,000 FY 2004-05 City of San Pablo Install bike/ped friendly lighting \$ 45,100 FY 2004-05 City of Walnut Creek Construct 2040 feet of asphalt walkway \$ 95,000 FY 2004-05 City of Walnut Creek Construct 244 feet of 4.5-foot wide bike/ped path \$ 201,000 FY 2004-05 Contra Costa County Construct 344 feet of 5-foot wide bike/ped path \$ 201,000 FY 2004-05 Contra Costa County Frovide bicycle & pedestrian safety \$ 20,000 FY 2004-05 Contra Costa County Frovide bicycle & pedestrian safety \$ 20,000 FY 2004-05 City of Sausalito Construct 6' wide sidewalk & stripe \$ 186,292 FY 2004-05 City of Sausalito Construct 6' wide sidewalk & stripe \$ 186,292 FY 2004-05 City of Sausalito Construct 1.0 miles of Class I bike-ped path \$ 270,881 FY 2004-05 City of Campbell Construct Class II bike lockers at J.D. \$ 24,308 FY 2004-05 City of Campbell Construct 1030' bike path \$ 150,000 FY 2004-05 City of Campbell Construct 1030' bike path \$ 107,622 FY 2004-05 City of City of Campbell Wide & Construct 1030' bike path \$ 107,622 FY 2004-05 City of Gilroy Complete 881' of Uvas Creek Class I	FY 2004-05		· ·		75,000
FY 2004-05 City of San Leandro Install curb ramps, accessible ped. \$ 50,024 FY 2004-05 City of San Leandro Install curb ramps, accessible ped. \$ 8,000 FY 2004-05 City of Antioch Improve curbs, ramps, crosswalk, signs \$ 80,000 FY 2004-05 City of Brentwood Install lighted crosswalk and flashing lights \$ 31,500 FY 2004-05 City of Concord Construct 500 ft of 4-to 6-foot wide bike/ped path \$ 45,000 FY 2004-05 City of El Cerrito Conduct a planning study for bicycle/ped needs \$ 26,500 FY 2004-05 City of Lafayette Construct 125 feet of 5-foot wide \$ 10,000 FY 2004-05 City of Martinez Replace the two existing unsafe bridges \$ 90,000 FY 2004-05 City of Orinda Develop a Lamorinda Trail Map & install \$ 28,500 FY 2004-05 City of Pittsburg Construct Class II and Class III \$ 51,000 FY 2004-05 City of Pittsburg Sign & stripe 3600 feet of 13-foot wide \$ 52,000 FY 2004-05 City of San Pablo Install bike/ped friendly lighting \$ 45,100 FY 2004-05 City of Walnut Creek Construct 2040 feet of asphalt walkway \$ 95,000 FY 2004-05 Contra Costa County Construct 344 feet of 4.5-foot wide bike/ped path \$ 201,000 FY 2004-05 Contra Costa County Construct 402 feet of 5-foot wide bike/ped path \$ 201,000 FY 2004-05 Contra Costa County Construct 402 feet of foot wide bike/ped path \$ 201,000 FY 2004-05 Contra Costa County Frovide bicycle & pedestrian safety \$ 20,000 FY 2004-05 Contra Costa County Frovide bicycle & pedestrian safety \$ 20,000 FY 2004-05 City of San Rafael Construct 6' wide sidewalk & stripe \$ 186,290 FY 2004-05 City of Sausalito Construct 6' wide sidewalk & stripe \$ 207,710 FY 2004-05 City of Calistoga Construct 1.0 miles of Class I bike-ped path \$ 270,881 FY 2004-05 City of Campbell Construct Class II bike lockers at J.D. \$ 24,308 FY 2004-05 City of Campbell Construct Class II bike lockers at J.D. \$ 24,308 FY 2004-05 City of Campbell Construct Class II bike lockers at J.D. \$ 24,308 FY 2004-05 City of Campbell Construct Class II bike lockers at J.D. \$ 515,600 FY 2004-05 City of Campbell Construct Class II bike lockers at J.D. \$ 515,	FY 2004-05	City of San Leandro	Install curb ramps, accessible ped.		41,438
FY 2004-05 City of San Leandro Install curb ramps, accessible ped. \$8,000 FY 2004-05 City of Antioch Improve curbs, ramps, crosswalk, signs \$80,000 FY 2004-05 City of Brentwood Install lighted crosswalk and flashing lights \$31,500 FY 2004-05 City of Concord Construct 500 ft of 4-to 6-foot wide bike/ped path \$45,000 FY 2004-05 City of El Cerrito Conduct a planning study for bicycle/ped needs \$26,500 FY 2004-05 City of Lafayette Construct 125 feet of 5-foot wide \$10,000 FY 2004-05 City of Martinez Replace the two existing unsafe bridges \$90,000 FY 2004-05 City of Orinda Develop a Lamorinda Trail Map & install \$28,500 FY 2004-05 City of Pittsburg Construct Class II and Class III \$51,000 FY 2004-05 City of Pittsburg Sign & stripe 3600 feet of 13-foot wide \$52,000 FY 2004-05 City of San Pablo Install bike/ped friendly lighting \$45,100 FY 2004-05 City of Walnut Creek Construct 2040 feet of asphalt walkway \$95,000 FY 2004-05 Contra Costa County Construct 402 feet of 4.5-foot wide bike/ped path \$201,000 FY 2004-05 Contra Costa County Construct 402 feet of 5-foot wide bike/ped path \$201,000 FY 2004-05 Contra Costa County Construct 402 feet of 5-foot wide bike/ped path \$201,000 FY 2004-05 Contra Costa County Construct 402 feet of 5-foot wide bike/ped path \$201,000 FY 2004-05 Contra Costa County Construct 6' wide sidewalk & stripe \$207,710 FY 2004-05 City of San Rafael Construct 6' wide sidewalk & stripe \$207,710 FY 2004-05 City of San Rafael Construct 6' wide sidewalk & stripe \$207,710 FY 2004-05 City of Sansalito Construct 1.0 miles of Class I bike-ped path \$270,881 FY 2004-05 City of Calistoga Construct 1.0 miles of Class I bike-ped path \$270,881 FY 2004-05 City of Campbell Construct 1.0 miles of Class I bike lockers at J.D. \$24,308 FY 2004-05 City of Campbell Construct 1030' bike path \$155,600 FY 2004-05 City of Campbell Viden & regrade bicycle/Pedestrian \$155,600 FY 2004-05 City of City of Gilroy Complete 881' of Uvas Creek Class I	FY 2004-05	,			50,024
FY 2004-05 City of Antioch Improve curbs, ramps, crosswalk, signs \$80,000 FY 2004-05 City of Brentwood Install lighted crosswalk and flashing lights \$31,500 FY 2004-05 City of Concord Construct 500 ft of 4-to 6-foot wide bike/ped path \$45,000 FY 2004-05 City of El Cerrito Conduct a planning study for bicycle/ped needs \$26,500 FY 2004-05 City of Lafayette Construct 125 feet of 5-foot wide \$10,000 FY 2004-05 City of Martinez Replace the two existing unsafe bridges \$90,000 FY 2004-05 City of Orinda Develop a Lamorinda Trail Map & install \$28,500 FY 2004-05 City of Pittsburg Construct Class II and Class III \$51,000 FY 2004-05 City of Pittsburg Sign & stripe 3600 feet of 13-foot wide \$52,000 FY 2004-05 City of San Pablo Install bike/ped friendly lighting \$45,100 FY 2004-05 City of Walnut Creek Construct 2040 feet of asphalt walkway \$95,000 FY 2004-05 Contra Costa County Construct 344 feet of 4.5-foot wide bike/ped path \$201,000 FY 2004-05 Contra Costa County Construct 402 feet of 5-foot wide bike/ped path \$158,928 FY 2004-05 Contra Costa County Provide bicycle & pedestrian safety \$20,000 FY 2004-05 Contra Costa County Construct 402 feet of 5-foot wide bike/ped path \$158,928 FY 2004-05 City of San Rafael Construct 6' wide sidewalk & stripe \$207,710 FY 2004-05 City of San Rafael Construct 6' wide sidewalk & stripe \$207,710 FY 2004-05 City of San Salaito Construct 6' wide sidewalk & stripe \$207,710 FY 2004-05 City of Calistoga Construct 1.0 miles of Class I bike-ped path \$270,881 FY 2004-05 City of Campbell Construct Class II bike lockers at J.D. \$24,308 FY 2004-05 City of Campbell Construct Class II bike lockers at J.D. \$24,308 FY 2004-05 City of Campbell Widen & regrade bicycle/Pedestrian \$50,000 FY 2004-05 City of Campbell Construct Class II bike lockers at J.D. \$24,308 FY 2004-05 City of Campbell Construct Class II bike lockers at J.D. \$24,308 FY 2004-05 City of Campbell Construct Class II bike lockers at J.D. \$24,308 FY 2004-05 City of Campbell Construct Class II bike lockers at J.D. \$24,308 FY 2004-05 City of Cam	FY 2004-05	,			8,000
FY 2004-05 City of Brentwood Install lighted crosswalk and flashing lights \$ 31,500 FY 2004-05 City of Concord Construct 500 ft of 4-to 6-foot wide bike/ped path \$ 45,000 FY 2004-05 City of El Cerrito Conduct a planning study for bicycle/ped needs \$ 26,500 FY 2004-05 City of Lafayette Construct 125 feet of 5-foot wide \$ 10,000 FY 2004-05 City of Martinez Replace the two existing unsafe bridges \$ 90,000 FY 2004-05 City of Orinda Develop a Lamorinda Trail Map & install \$ 28,500 FY 2004-05 City of Pittsburg Construct Class II and Class III \$ 51,000 FY 2004-05 City of Pittsburg Sign & stripe 3600 feet of 13-foot wide \$ 52,000 FY 2004-05 City of San Pablo Install bike/ped friendly lighting \$ 45,100 FY 2004-05 Contra Costa County Construct 2040 feet of asphalt walkway \$ 95,000 FY 2004-05 Contra Costa County Construct 402 feet of 5-foot wide bike/ped path \$ 201,000 FY 2004-05 Contra Costa County Provide bicycle & pedestrian safety \$ 20,000 FY 2004-05 City of San Rafael Construct 6' wide sidewalk & stripe \$ 207,710 FY 2004-05 City of San Rafael Construct 6' wide sidewalk & stripe \$ 207,710 FY 2004-05 City of San Rafael Construct 6' wide sidewalk & stripe \$ 207,710 FY 2004-05 City of Sansalito Construct 6' wide sidewalk & stripe \$ 186,290 FY 2004-05 City of Calistoga Construct 1.0 miles of Class I bike-ped path \$ 270,881 FY 2004-05 City of Calistoga Construct 2.0 miles of Class I bike-ped path \$ 270,881 FY 2004-05 City of Campbell Construct San II bike lockers at J.D. \$ 24,308 FY 2004-05 City of Campbell Widen & regade bicycle/Pedestrian \$ 515,600 FY 2004-05 City of Cupertino Construct 1030' bike path \$ 107,622 FY 2004-05 City of Gilroy Complete 881' of Uvas Creek Class I	FY 2004-05				80,000
FY 2004-05 City of Concord Construct 500 ft of 4-to 6-foot wide bike/ped path \$45,000 FY 2004-05 City of El Cerrito Conduct a planning study for bicycle/ped needs \$26,500 FY 2004-05 City of Lafayette Construct 125 feet of 5-foot wide \$10,000 FY 2004-05 City of Martinez Replace the two existing unsafe bridges \$90,000 FY 2004-05 City of Orinda Develop a Lamorinda Trail Map & install \$28,500 FY 2004-05 City of Pittsburg Construct Class II and Class III \$51,000 FY 2004-05 City of Pittsburg Sign & stripe 3600 feet of 13-foot wide \$52,000 FY 2004-05 City of San Pablo Install bike/ped friendly lighting \$45,100 FY 2004-05 City of Walnut Creek Construct 2040 feet of asphalt walkway \$95,000 FY 2004-05 Contra Costa County Construct 344 feet of 4.5-foot wide bike/ped path \$201,000 FY 2004-05 Contra Costa County Construct 402 feet of 5-foot wide bike/ped path \$201,000 FY 2004-05 Contra Costa County Frovide bicycle & pedestrian safety \$200,000 FY 2004-05 Contra Costa County Frovide bicycle & pedestrian safety \$200,000 FY 2004-05 City of San Rafael Construct 6' wide sidewalk & stripe \$207,710 FY 2004-05 City of Sausalito Construct 6' wide sidewalk & stripe \$207,710 FY 2004-05 City of Calistoga Construct 1.0 miles of Class I bike-ped path \$270,881 FY 2004-05 City of Calistoga Construct 1.0 miles of Class I bike-ped path \$270,881 FY 2004-05 City of Campbell Construct Class II bike lockers at J.D. \$24,308 FY 2004-05 City of Campbell Construct Class II bike lockers at J.D. \$24,308 FY 2004-05 City of Campbell Widen & regrade bicycle/Pedestrian \$515,600 FY 2004-05 City of Campbell Widen & regrade bicycle/Pedestrian \$515,600 FY 2004-05 City of Gilroy Complete 881' of Uvas Creek Class I	FY 2004-05	City of Brentwood			31,500
FY 2004-05 City of El Cerrito Conduct a planning study for bicycle/ped needs \$ 26,500 FY 2004-05 City of Lafayette Construct 125 feet of 5-foot wide \$ 10,000 FY 2004-05 City of Martinez Replace the two existing unsafe bridges \$ 90,000 FY 2004-05 City of Orinda Develop a Lamorinda Trail Map & install \$ 28,500 FY 2004-05 City of Pittsburg Construct Class II and Class III \$ 51,000 FY 2004-05 City of Pittsburg Sign & stripe 3600 feet of 13-foot wide \$ 52,000 FY 2004-05 City of San Pablo Install bike/ped friendly lighting \$ 45,100 FY 2004-05 City of Walnut Creek Construct 2040 feet of asphalt walkway \$ 95,000 FY 2004-05 Contra Costa County Construct 344 feet of 4.5-foot wide bike/ped path \$ 201,000 FY 2004-05 Contra Costa County Construct 402 feet of 5-foot wide bike/ped path \$ 158,928 FY 2004-05 Contra Costa County Provide bicycle & pedestrian safety \$ 20,000 FY 2004-05 City of San Rafael Construct 6' wide sidewalk & stripe \$ 207,070 FY 2004-05 City of San Rafael Construct 6' wide sidewalk & stripe \$ 207,070 FY 2004-05 City of San Rafael Construct 6' wide sidewalk & stripe \$ 207,081 FY 2004-05 City of Calistoga Construct 1.0 miles of Class I bike-ped path \$ 270,881 FY 2004-05 City of Campbell Construct 1.0 miles of Class I bike-ped path \$ 270,881 FY 2004-05 City of Campbell Construct Class II bike lockers at J.D. \$ 24,308 FY 2004-05 City of Campbell Construct Class II bike lockers at J.D. \$ 24,308 FY 2004-05 City of Campbell Widen & regrade bicycle/Pedestrian \$ 515,600 FY 2004-05 City of Gilroy Complete 881' of Uvas Creek Class I \$ 50,000 Complete 881' of Uvas Creek Class I \$ 50,000 Complete 881' of Uvas Creek Class I \$ 50,000 Complete 881' of Uvas Creek Class I \$ 50,000 Complete 881' of Uvas Creek Class I \$ 50,000 Complete 881' of Uvas Creek Class I \$ 50,000 Complete 881' of Uvas Creek Class I \$ 50,000 Complete 881' of Uvas Creek Class I \$ 50,000 Complete 881' of Uvas Creek Class I \$ 50,000 Complete 881' of Uvas Creek Class I \$ 50,000 Complete 881' of Uvas Creek Class I \$ 50,000 Complete 881' of Uvas Creek Class I	FY 2004-05	City of Concord		\$	45,000
FY 2004-05 City of Lafayette Construct 125 feet of 5-foot wide \$10,000 FY 2004-05 City of Martinez Replace the two existing unsafe bridges \$90,000 FY 2004-05 City of Orinda Develop a Lamorinda Trail Map & install \$28,500 FY 2004-05 City of Pittsburg Construct Class II and Class III \$51,000 FY 2004-05 City of Pittsburg Sign & stripe 3600 feet of 13-foot wide \$52,000 FY 2004-05 City of San Pablo Install bike/ped friendly lighting \$45,100 FY 2004-05 City of Walnut Creek Construct 2040 feet of asphalt walkway \$95,000 FY 2004-05 Contra Costa County Construct 344 feet of 4.5-foot wide bike/ped path \$201,000 FY 2004-05 Contra Costa County Construct 402 feet of 5-foot wide bike/ped path \$158,928 FY 2004-05 Contra Costa County Provide bicycle & pedestrian safety \$200,000 FY 2004-05 City of San Rafael Construct 6' wide sidewalk & stripe \$207,710 FY 2004-05 City of San Rafael Construct 6' wide sidewalk & stripe \$186,290 FY 2004-05 City of Calistoga Construct 1.0 miles of Class I bike-ped path \$270,881 FY 2004-05 City of Campbell Construct Class II bike lockers at J.D. \$24,308 FY 2004-05 City of Campbell Widen & regrade bicycle/Pedestrian \$515,600 FY 2004-05 City of Campbell Widen & regrade bicycle/Pedestrian \$515,600 FY 2004-05 City of Gilroy Complete 881' of Uvas Creek Class I \$50,000 FY 2004-05 City of Gilroy Complete 881' of Uvas Creek Class I \$50,000 FY 2004-05 City of Gilroy Complete 881' of Uvas Creek Class I	FY 2004-05				26,500
FY 2004-05 City of Martinez Replace the two existing unsafe bridges \$90,000 FY 2004-05 City of Orinda Develop a Lamorinda Trail Map & install \$28,500 FY 2004-05 City of Pittsburg Construct Class II and Class III \$51,000 FY 2004-05 City of Pittsburg Sign & stripe 3600 feet of 13-foot wide \$52,000 FY 2004-05 City of San Pablo Install bike/ped friendly lighting \$45,100 FY 2004-05 City of Walnut Creek Construct 2040 feet of asphalt walkway \$95,000 FY 2004-05 Contra Costa County Construct 344 feet of 4.5-foot wide bike/ped path \$201,000 FY 2004-05 Contra Costa County Construct 402 feet of 5-foot wide bike/ped path \$158,928 FY 2004-05 Contra Costa County Provide bicycle & pedestrian safety \$20,000 FY 2004-05 City of San Rafael Construct 6' wide sidewalk & stripe \$207,710 FY 2004-05 City of Sausalito Construct 6' wide sidewalk & stripe \$186,290 FY 2004-05 City of Calistoga Construct 1.0 miles of Class I bike-ped path \$270,881 FY 2004-05 City of Calistoga Construct 2.0 miles of Class I bike-ped path \$270,881 FY 2004-05 City of Campbell Construct Class II bike lockers at J.D. \$24,308 FY 2004-05 City of Campbell Construct Class II bike lockers at J.D. \$24,308 FY 2004-05 City of Campbell Widen & regrade bicycle/Pedestrian \$515,600 FY 2004-05 City of Campbell Widen & regrade bicycle/Pedestrian \$515,600 FY 2004-05 City of Cupertino Construct 1030' bike path \$50,000 Complete 881' of Uvas Creek Class I \$50,000 Complete 881' of Uvas Creek Class I	FY 2004-05	City of Lafayette	Construct 125 feet of 5-foot wide	\$	10,000
FY 2004-05 City of Orinda Develop a Lamorinda Trail Map & install \$28,500 FY 2004-05 City of Pittsburg Construct Class II and Class III \$51,000 FY 2004-05 City of Pittsburg Sign & stripe 3600 feet of 13-foot wide \$52,000 FY 2004-05 City of San Pablo Install bike/ped friendly lighting \$45,100 FY 2004-05 City of Walnut Creek Construct 2040 feet of asphalt walkway \$95,000 FY 2004-05 Contra Costa County Construct 344 feet of 4.5-foot wide bike/ped path \$201,000 FY 2004-05 Contra Costa County Construct 402 feet of 5-foot wide bike/ped path \$158,928 FY 2004-05 Contra Costa County Provide bicycle & pedestrian safety \$20,000 FY 2004-05 City of San Rafael Construct 6' wide sidewalk & stripe \$207,710 FY 2004-05 City of Sausalito Construct 6' wide sidewalk & stripe \$186,290 FY 2004-05 City of Calistoga Construct 1.0 miles of Class I bike-ped path \$270,881 FY 2004-05 City of Campbell Construct Class II bike lockers at J.D. \$24,308 FY 2004-05 City of Campbell Widen & regrade bicycle/Pedestrian \$515,600 FY 2004-05 City of Cupertino Construct 1030' bike path \$107,622 FY 2004-05 City of Cupertino Complete 881' of Uvas Creek Class I \$50,000	FY 2004-05		Replace the two existing unsafe bridges		90,000
FY 2004-05 City of Pittsburg Sign & stripe 3600 feet of 13-foot wide \$52,000 FY 2004-05 City of San Pablo Install bike/ped friendly lighting \$45,100 FY 2004-05 City of Walnut Creek Construct 2040 feet of asphalt walkway \$95,000 FY 2004-05 Contra Costa County Construct 344 feet of 4.5-foot wide bike/ped path \$201,000 FY 2004-05 Contra Costa County Construct 402 feet of 5-foot wide bike/ped path \$158,928 FY 2004-05 Contra Costa County Provide bicycle & pedestrian safety \$20,000 FY 2004-05 City of San Rafael Construct 6' wide sidewalk & stripe \$207,710 FY 2004-05 City of Sausalito Construct 6' wide sidewalk & stripe \$186,290 FY 2004-05 City of Calistoga Construct 1.0 miles of Class I bike-ped path \$270,881 FY 2004-05 City of Campbell Construct 2.0 miles of Class I bikeway \$149,727 FY 2004-05 City of Campbell Construct Class II bike lockers at J.D. \$24,308 FY 2004-05 City of Campbell Widen & regrade bicycle/Pedestrian \$515,600 FY 2004-05 City of Cupertino Construct 1030' bike path \$107,622 FY 2004-05 City of Gilroy Complete 881' of Uvas Creek Class I \$50,000	FY 2004-05	·	<u> </u>		28,500
FY 2004-05 City of Pittsburg Sign & stripe 3600 feet of 13-foot wide \$52,000 FY 2004-05 City of San Pablo Install bike/ped friendly lighting \$45,100 FY 2004-05 City of Walnut Creek Construct 2040 feet of asphalt walkway \$95,000 FY 2004-05 Contra Costa County Construct 344 feet of 4.5-foot wide bike/ped path \$201,000 FY 2004-05 Contra Costa County Construct 402 feet of 5-foot wide bike/ped path \$158,928 FY 2004-05 Contra Costa County Provide bicycle & pedestrian safety \$20,000 FY 2004-05 City of San Rafael Construct 6' wide sidewalk & stripe \$207,710 FY 2004-05 City of Sausalito Construct 6' wide sidewalk & stripe \$186,290 FY 2004-05 City of Calistoga Construct 1.0 miles of Class I bike-ped path \$270,881 FY 2004-05 City of Napa Construct 2.0 miles of Class I bikeway \$149,727 FY 2004-05 City of Campbell Construct Class II bike lockers at J.D. \$24,308 FY 2004-05 City of Campbell Widen & regrade bicycle/Pedestrian \$515,600 FY 2004-05 City of Cupertino Construct 1030' bike path \$107,622 FY 2004-05 City of Gilroy Complete 881' of Uvas Creek Class I \$50,000	FY 2004-05	City of Pittsburg	Construct Class II and Class III		51,000
FY 2004-05 City of San Pablo Install bike/ped friendly lighting \$ 45,100 FY 2004-05 City of Walnut Creek Construct 2040 feet of asphalt walkway \$ 95,000 FY 2004-05 Contra Costa County Construct 344 feet of 4.5-foot wide bike/ped path \$ 201,000 FY 2004-05 Contra Costa County FY 2004-05 Contra Costa County FY 2004-05 Contra Costa County FY 2004-05 City of San Rafael FY 2004-05 City of San Rafael FY 2004-05 City of Sausalito FY 2004-05 City of Sausalito FY 2004-05 City of Calistoga FY 2004-05 City of Napa Construct 1.0 miles of Class I bike-ped path FY 2004-05 City of Campbell FY 2004-05 City of Cupertino FY 2004-05 City of Gilroy	FY 2004-05	City of Pittsburg	Sign & stripe 3600 feet of 13-foot wide		52,000
FY 2004-05 City of Walnut Creek Construct 2040 feet of asphalt walkway \$95,000 FY 2004-05 Contra Costa County Construct 344 feet of 4.5-foot wide bike/ped path \$201,000 FY 2004-05 Contra Costa County Construct 402 feet of 5-foot wide bike/ped path \$158,928 FY 2004-05 Contra Costa County Provide bicycle & pedestrian safety \$20,000 FY 2004-05 City of San Rafael Construct 6' wide sidewalk & stripe \$207,710 FY 2004-05 City of Sausalito Construct 6' wide sidewalk & stripe \$186,290 FY 2004-05 City of Calistoga Construct 1.0 miles of Class I bike-ped path \$270,881 FY 2004-05 City of Napa Construct 2.0 miles of Class I bikeway \$149,727 FY 2004-05 City of Campbell Construct Class II bike lockers at J.D. \$24,308 FY 2004-05 City of Campbell Widen & regrade bicycle/Pedestrian \$515,600 FY 2004-05 City of Cupertino Construct 1030' bike path \$107,622 FY 2004-05 City of Gilroy Complete 881' of Uvas Creek Class I \$50,000	FY 2004-05	City of San Pablo	Install bike/ped friendly lighting		45,100
FY 2004-05 Contra Costa County  FY 2004-05 Contra Costa County  Construct 344 feet of 4.5-foot wide bike/ped path  Sol,000  FY 2004-05 Contra Costa County  FY 2004-05 Contra Costa County  FY 2004-05 City of San Rafael  FY 2004-05 City of San Rafael  FY 2004-05 City of Sausalito  FY 2004-05 City of Sausalito  Construct 6' wide sidewalk & stripe  Sol,200  FY 2004-05 City of Calistoga  Construct 1.0 miles of Class I bike-ped path  Construct 2.0 miles of Class I bikeway  FY 2004-05 City of Campbell  Construct Class II bike lockers at J.D.  Sol,300  FY 2004-05 City of Campbell  Widen & regrade bicycle/Pedestrian  Sol,000  FY 2004-05 City of Cupertino  Construct 1030' bike path  Sol,000  Complete 881' of Uvas Creek Class I  Sol,000	FY 2004-05		Construct 2040 feet of asphalt walkway		95,000
FY 2004-05 Contra Costa County FY 2004-05 Contra Costa County FY 2004-05 Contra Costa County FY 2004-05 City of San Rafael FY 2004-05 City of Sausalito FY 2004-05 City of Sausalito FY 2004-05 City of Calistoga FY 2004-05 City of Calistoga FY 2004-05 City of Napa FY 2004-05 City of Napa Construct 1.0 miles of Class I bike-ped path FY 2004-05 City of Campbell FY 2004-05 City of Cupertino FY 2004-05 City of Cupertino FY 2004-05 City of Cupertino FY 2004-05 City of City of Cupertino FY 2004-05 City of Gilroy	FY 2004-05	,			201,000
FY 2004-05 City of San Rafael Construct 6' wide sidewalk & stripe \$ 207,710 FY 2004-05 City of Sausalito Construct 6' wide sidewalk & stripe \$ 186,290 FY 2004-05 City of Calistoga Construct 1.0 miles of Class I bike-ped path \$ 270,881 FY 2004-05 City of Napa Construct 2.0 miles of Class I bikeway \$ 149,727 FY 2004-05 City of Campbell Construct Class II bike lockers at J.D. \$ 24,308 FY 2004-05 City of Campbell Widen & regrade bicycle/Pedestrian \$ 515,600 FY 2004-05 City of Cupertino Construct 1030' bike path \$ 107,622 FY 2004-05 City of Gilroy Complete 881' of Uvas Creek Class I \$ 50,000	FY 2004-05	Contra Costa County	Construct 402 feet of 5-foot wide bike/ped path		158,928
FY 2004-05 City of San Rafael Construct 6' wide sidewalk & stripe \$ 207,710 FY 2004-05 City of Sausalito Construct 6' wide sidewalk & stripe \$ 186,290 FY 2004-05 City of Calistoga Construct 1.0 miles of Class I bike-ped path \$ 270,881 FY 2004-05 City of Napa Construct 2.0 miles of Class I bikeway \$ 149,727 FY 2004-05 City of Campbell Construct Class II bike lockers at J.D. \$ 24,308 FY 2004-05 City of Campbell Widen & regrade bicycle/Pedestrian \$ 515,600 FY 2004-05 City of Cupertino Construct 1030' bike path \$ 107,622 FY 2004-05 City of Gilroy Complete 881' of Uvas Creek Class I \$ 50,000	FY 2004-05	Contra Costa County			20,000
FY 2004-05 City of Sausalito Construct 6' wide sidewalk & stripe \$ 186,290 FY 2004-05 City of Calistoga Construct 1.0 miles of Class I bike-ped path \$ 270,881 FY 2004-05 City of Napa Construct 2.0 miles of Class I bikeway \$ 149,727 FY 2004-05 City of Campbell Construct Class II bike lockers at J.D. \$ 24,308 FY 2004-05 City of Campbell Widen & regrade bicycle/Pedestrian \$ 515,600 FY 2004-05 City of Cupertino Construct 1030' bike path \$ 107,622 FY 2004-05 City of Gilroy Complete 881' of Uvas Creek Class I \$ 50,000	FY 2004-05				207,710
FY 2004-05 City of Calistoga Construct 1.0 miles of Class I bike-ped path \$ 270,881 FY 2004-05 City of Napa Construct 2.0 miles of Class I bikeway \$ 149,727 FY 2004-05 City of Campbell Construct Class II bike lockers at J.D. \$ 24,308 FY 2004-05 City of Campbell Widen & regrade bicycle/Pedestrian \$ 515,600 FY 2004-05 City of Cupertino Construct 1030' bike path \$ 107,622 FY 2004-05 City of Gilroy Complete 881' of Uvas Creek Class I \$ 50,000	FY 2004-05	City of Sausalito	Construct 6' wide sidewalk & stripe		186,290
FY 2004-05 City of Napa Construct 2.0 miles of Class I bikeway \$ 149,727 FY 2004-05 City of Campbell Construct Class II bike lockers at J.D. \$ 24,308 FY 2004-05 City of Campbell Widen & regrade bicycle/Pedestrian \$ 515,600 FY 2004-05 City of Cupertino Construct 1030' bike path \$ 107,622 FY 2004-05 City of Gilroy Complete 881' of Uvas Creek Class I \$ 50,000	FY 2004-05				270,881
FY 2004-05 City of Campbell Construct Class II bike lockers at J.D. \$ 24,308 FY 2004-05 City of Campbell Widen & regrade bicycle/Pedestrian \$ 515,600 FY 2004-05 City of Cupertino Construct 1030' bike path \$ 107,622 FY 2004-05 City of Gilroy Complete 881' of Uvas Creek Class I \$ 50,000	FY 2004-05				149,727
FY 2004-05City of CampbellWiden & regrade bicycle/Pedestrian\$ 515,600FY 2004-05City of CupertinoConstruct 1030' bike path\$ 107,622FY 2004-05City of GilroyComplete 881' of Uvas Creek Class I\$ 50,000	FY 2004-05		-		24,308
FY 2004-05         City of Cupertino         Construct 1030' bike path         \$ 107,622           FY 2004-05         City of Gilroy         Complete 881' of Uvas Creek Class I         \$ 50,000	FY 2004-05	·	Widen & regrade bicycle/Pedestrian		515,600
FY 2004-05 City of Gilroy Complete 881' of Uvas Creek Class I \$ 50,000	FY 2004-05	<del>'</del>	<u> </u>		107,622
	FY 2004-05	,			50,000
	FY 2004-05	, ,	Refurbish & replace bikeway signs, etc	\$	10,611

# TCM B: Bicycle/Pedestrian Program TDA ARTICLE 3 [Transportation Development Act Funds for Bicycle and Pedestrian Projects]

	SPONSOR	PROJECT NAME	A	MOUNT
FY 2004-05	City of Gilroy	Rehabilitate, resurface & stripe 2.5 mile path	\$	60,666
FY 2004-05	City of Los Altos	Construct approx. 300' of concrete bike path	\$	27,354
FY 2004-05	City of Los Altos	Replace approx. 2,800 lineal feet of bike path	\$	17,580
FY 2004-05	City of Los Gatos	Design & construct solution to restore path	\$	35,000
FY 2004-05	City of Morgan Hill	Install bicycle sensitive detector	\$	36,000
	City of Mountain View	Install countdown pedestrian signals	\$	30,000
	City of Mountain View	Install curb access ramps at Showers	\$	2,381
FY 2004-05	City of Mountain View	Install curb access ramps at various	\$	15,696
FY 2004-05	City of Mountain View	Purchase & install 14 bicycle lockers	\$	14,506
FY 2004-05	City of Palo Alto	Construct raised pavement pedestrian path	\$	50,000
	City of San Jose	Construct 0.66 miles of Class I paved path	\$	712,131
	City of San Jose	Design & construct ADA wheel chair improvement	\$	176,068
FY 2004-05	City of San Jose	Design & construct ADA wheel chair improvement  Design & construct sidewalk for school	\$	36,000
	City of San Jose	ŭ	\$	136,821
FY 2004-05	•	Design & install 12' wide asphalt path	\$	
	City of San Jose	Install median island ped. Refuge		185,000
	City of San Jose	Install sidewalk, ADA curb ramps	\$	90,000
	City of San Jose	Provide bicycle & pedestrian safety	\$	50,000
	City of San Jose	Stripe crosswalks, paint pavements	\$	100,000
	City of Santa Clara	Perform an annual transportation	\$	5,000
FY 2004-05	City of Santa Clara	Stripe crosswalks & paint pavements	\$	62,148
FY 2004-05	City of Saratoga	Install continuous curb & gutter	\$	19,357
FY 2004-05	City of Sunnyvale	Provide gates, signs, fencing and ramps	\$	27,550
FY 2004-05	Santa Clara County	Construct a 3,300' by 5' walkway	\$	63,403
FY 2004-05	Santa Clara County	Sign & restripe 8" stripe on shoulders	\$	121,105
FY 2004-05	SF City/County	Bicycle safety brochures, maps, public education	\$	31,500
FY 2004-05	SF City/County	Prelim. engineering (plan & design) of bike path	\$	200,000
	SF City/County	Purchase & install bicycle racks	\$	95,000
	SF City/County	Repair public sidewalks at various locations	\$	115,000
	SF City/County	Stripe & sign Class II bike lanes	\$	188,500
	City of Benicia	Final design plans, specs & estimate	\$	124,573
FY 2004-05	City of Suisun City	Constr. 10' wide concrete bike path	\$	86,000
FY 2004-05	City of Vacaville, Transit	Construct 3400 feet of Class I bike/Ped path	\$	148,738
	Solano Transportation Authority (STA)	Build bridge adjacent to existing path	\$	76,000
	City of Petaluma	Construction of pedestrian & bicycle path	\$	54,876
	City of Rohnert Park	Install 80' long bicycle & pedestrian path	\$	160,000
	City of Santa Rosa	Install directional signage & ADA signs	\$	18,900
FY 2004-05	County of Sonoma	Construct 1.5 miles of Class I Bikeway	\$	160,000
	· ·	·	\$	-
FY 2004-05	County of Sonoma	Conduct bicycle safety education workshop		10,000
FY 2004-05	County of Sonoma	Install 27 "Share Road" bicycle sign	\$	15,000
FY 2004-05	County of Sonoma	Purchase 37 front loading bicycle	\$	5,000
	San Carlos	Class II bike lanes on Alameda de Las Pulgas and on	\$	20,000
		Brittan Avenue; Class III bike lanes on Old County		
FY 2005-06		Road		
	San Mateo		\$	100,000
		Design of a pedestrian and bicycle bridge in the vicinity		
FY 2005-06		of the Hillsdale interchange of highway U.S. 101		
	South San Francisco	Bicycle and pedestrian crosswalk and signals at	\$	150,000
		intersection of Spruce Ave. and South San Francisco		
FY 2005-06		Linear Park		
	Half Moon Bay	Construct 6600 foot Class I trail in the right of way of	\$	220,000
	-	Highway 1 between Highway 92 and Higgins Purisima		
FY 2005-06		Rd.		
	Brisbane		\$	25,739
	Brisbane	Rd.  Install 45 feet by 8 feet asphalt cement path adjacent to Shoreline Court; sign and restripe existing Class II	\$	25,739

	SPONSOR	PROJECT NAME	AMOUNT	
	South San Francisco	Construct 363 feet by 12 feet asphalt bicycle and	\$	36,000
FY 2005-06		pedestrian trail near the Oyster Point Marina		
	San Bruno		\$	60,000
		Construct a Class II bike lane in both directions of		
FY 2005-06		Sneath Lane from El Camino Real to Skyline Boulevard		
	Daly City	Install bike lanes on Callan Blvd from King Dr to	\$	82,000
FY 2005-06		Serramonte Blvd and along Serramonte Boulevard	•	.=
	Burlingame		\$	17,400
E)/ 000E 00		Install bike lane directional signs at 52 locations along		
FY 2005-06	Durdin mana	north-south bicycle routes throughout the city	Φ.	20.000
	Burlingame	Install an in-pavement lighted crosswalk system across Carolan Avenue at Morrell Avenue, including new push	\$	30,000
EV 2005 06		buttons		
FY 2005-06	Menlo Park		\$	44,000
	ivienio Park	Install video detection for bikes at 3 intersections:	Ф	44,000
FY 2005-06		Willow at Middlefield, Marsh at Bohannon, Marsh at Bay		
F 1 2003-00	San Mateo	Day	\$	50,000
	Carr Maico	Install bridge railing fencing on the north side of the	Ψ	50,000
FY 2005-06		Nineteenth Avenue Bridge over highway U.S. 101		
1 1 2000 00	Menlo Park	Create bicycle lanes on Bay Road between Berkeley	\$	13,600
FY 2005-06	Wellio Falk	Avenue and Willow Road, plus signage	Ψ	10,000
1 1 2000 00	San Mateo	Install bike detection loops at: 3rd + Claremont, 3rd +	\$	40,000
FY 2005-06	Carr Matos	Delaware, 4th + Claremont, 4th + Delaware	Ψ	10,000
2000 00	Daly City	Install in-pavement lights and warning signs: Park	\$	120,000
	- 3, 5,	Plaza Dr. north of Belmar, and Mission St. at Evergreen	*	,
FY 2005-06		Ave.		
	San Mateo		\$	50,000
		Install pedestrian countdown signal heads at 27	·	,
FY 2005-06		existing signalized intersections throughout the city		
	Daly City	Install pedestrian countdown signal heads at 15	\$	20,000
		signalized intersections; and audible warnings at 11 of		
FY 2005-06		them		
	Burlingame		\$	30,900
		Install pedestrian countdown signal heads with audible		
FY 2005-06		pedestrian warnings at 8 signalized intersections		
	Menlo Park	Create bicycle lanes on Middlefield Road between	\$	2,400
FY 2005-06		Willow Road and San Francisquito Creek		
	San Mateo	Install in-pavement lighted crosswalks: 5th Ave. at	\$	110,000
		Central Park; Bovet Rd. betw. Borel Ave. and El		
FY 2005-06		Camino Real		
	South San Francisco		\$	22,000
		Install pedestrian countdown signal heads at 12		
FY 2005-06		existing signalized intersections throughout the city		
	County of San Mateo		\$	80,509
=> / 000= 00		Bike detection loops, countdown signal heads with		
FY 2005-06		audible warnings, upgrade pedestrian signal actuators	Φ.	54.050
	Sebastopol		\$	51,356
E)/ 000E 00		Construct .5 mile Class I trail between Joe Rodota trail		
FY 2005-06	Conto Dogo	and Sebastopol Avenue and Morris Street intersection	¢	250,000
	Santa Rosa	Complete to the complete to th	\$	350,000
EV 2005 00		Construct connector ramp between Joe Rodota trail and Pierson Reach of Prince Memorial Greenway trail		
FY 2005-06	Windsor	and Fielson Reach of Phince Memorial Greenway trail	Ф	112 000
	Windsor	Construct a 050 foot Class I trail within Kaisar Bark	\$	112,000
FY 2005-06		Construct a 950 foot Class I trail within Keiser Park, including brdige crossing a tributary of Starr Creek		
1 1 2000-00		including braige crossing a tributary or starr creek		

**SPONSOR PROJECT NAME AMOUNT** Contra Costa County, Health Services 20,000 Provide bicycle and pedestrian safety education to low-FY 2005-06 income county residents, particularly children Concord 60.000 Constr't 500 foot Class I trail adjacent to Galindo Crk. + FY 2005-06 Ygnacio Valley Rd betw. Alberta Way + Pebble Glen Dr Lafayette 1030 feet x 5 feet sidewalk Sweet Dr. betw Walnut + 110,000 Woodview; Woodview Dr. betw. St Mary's + Sweet Drive FY 2005-06 Antioch 110.000 Construct curb ramps and sidewalks at Hillcrest Avenue, Somersville Road, "G" Street, and Dallas FY 2005-06 Ranch Road 66.000 Brentwood Install pedestrian countdown signal heads + large diameter pedestrian push buttons at 12 signalized FY 2005-06 intersections Contra Costa County, Public Works Construct 240 feet x 5 feet sidewalk and curb ramps on 20,000 Camino Tassajara and on Hansen Lane FY 2005-06 Orinda Replace 12 existing non-compliant curb ramps in 45,000 FY 2005-06 downtown Orinda with ADA compliant ramps San Pablo 180.000 Install in-pavement lighted crosswalks: Market Avenue at 21st St.; 23rd St. at Wilcox Ave.; 23rd St. at Stanford FY 2005-06 31,000 Brentwood Restripe Minnesota Ave. bike lane; install lighted crosswalk; construct 1300 feet of sidewalk, curb and FY 2005-06 gutter FY 2005-06 San Francisco Public sidewalk repair and reconstruction \$ 180.000 FY 2005-06 San Francisco Preliminary engineering of curb ramps \$ 270,000 San Francisco Safety brochures, maps, public outreach concerning 45.000 bicycle payement arrows, hotline, and bicycle safety advertising FY 2005-06 San Francisco 100.000 Purchase and install bicycle racks at various locations in San Francisco as requested by the public FY 2005-06 San Francisco Stripe and sign bike lanes: Conservatory Drive East, 305,000 San Jose Avenue ramps, Townsend Street, and FY 2005-06 FY 2005-06 Bicycle & Pedestrian Injury Prevention Program Berkeley 30,000 Ninth Street Bicycle Boulevard extension (Project from Berkeley 135,000 FY01/02) FY 2005-06 Oakland ADA Compliant Wheelchair Accessible Ramps (Project 294,548 Completed FY01/02) FY 2005-06 Laurel Pedestrian Project, Phase I (Project Completed Oakland 200,000 FY01/02) FY 2005-06 Oakland MacArthur Blvd. Bicycle Lane Design (Project 55,000 FY 2005-06 Completed FY01/02) Grand Avenue Transit and Pedestrian Improvements Oakland 245,847 (Project from FY 04/05) FY 2005-06 Oakland ADA Compliant Wheelchair Accessible Ramps 121,144 Program FY 2005-06 FY 2005-06 Oakland Market Street Bikeway \$ 165,000 Bancroft Bikeway Gap Closures FY 2005-06 Oakland 25,000 ADA Wheelchair Accessible Ramps and Pedestrian Piedmont 8,353 enhancements at Rose/Arroyo & Grand Ave FY 2005-06 FY 2005-06 ADA Wheelchair Accessible Ramps 109,309 Hayward

	SPONSOR	PROJECT NAME	AMOUNT	
FY 2005-06	San Leandro	Pedestrian Accessibility Improvements & Sidewalk Gap Closures	\$	74,177
FY 2005-06	Fremont	Citywide ADA Compliant Wheelchair Accessible Ramps	\$	158,067
FY 2005-06	Newark	History Center Complex Sidewalks and ADA Wheelchair Accessible Ramps	\$	33,072
FY 2005-06	Union City	San Francisco Bay Trail Specific Plan (Project Completed FY01/02)	\$	63,585
FY 2005-06	Dublin	Bicycle Master Plan	\$	45.144
FY 2005-06	Livermore	Chestnut and N. P Street Bicycle Lanes	\$	113,044
FY 2005-06	Alameda Co. Congestion Management Agency	Alameda Countywide Bicycle Master Plan	\$	20,000
FY 2005-06	County of Alameda	Pedestrian Safety Improvements in the vicinity of Schools	\$	75,775
FY 2005-06	County of Alameda	Pedestrian Safety Improvement Projects - Sidewalk Improvements	\$	75,600
FY 2005-06	County of Alameda	Restriping Bicycle Lanes Along Various Roadways	\$	30,000
FY 2005-06	Benicia	Stripe and sign bike lanes: Military East between East 5th Street and Park Road	\$	25,000
FY 2005-06	Fairfield	Design McGary Road segment of Solano Bikeway Extension and complete extension feasibility study	\$	100,000
FY 2005-06	Suisun City	Construct curb ramps and sidewalks at Whispering Bay Lane and Francisco Dr.	\$	5,400
FY 2005-06	Suisun City	Replace existing non-compliant curb ramps in downtown Suisun City with ADA compliant ramps	\$	11,856
FY 2005-06	Solano County	Reconstruct deck and railings, seismic retrofit, lighting and pathways to railroad trestle bridge over Putah Creek	\$	180,000
FY 2005-06	Campbell	Implement bike lanes on Harriet Ave and Union Ave, Replace Los Gatos creek bridge, and widen Campbell Ave bridge	\$	27,859
FY 2005-06	Campbell	Design and construct sidewalk and bike lanes and edge striping, curb and gutter along Westmont Avenue	\$	39,992
FY 2005-06	Campbell	Widen Campbell Ave. bridge over Los Gatos Creek for bike lane and sidewalk; and reconstruct sidewalk under SR 17	\$	240,000
FY 2005-06	Cupertino	Construct pedestrian and bicycle bridge across Interstate 280 along Mary Avenue between Homestead Rd and Meteor Dr	\$	38,361
	Los Altos Hills	Replace pedestrian bridge adjacent to the Foothill College entrance road connecting to El Monte Road	\$	11,310
FY 2005-06 FY 2005-06	Los Gatos	Replace existing College Avenue sidewalk and fencing; and repair Los Gatos Creek Trail footbridge decking	\$	20,000
FY 2005-06	Milpitas	Install ADA pedestrian ramps with truncated dome landings along suggested routes to schools	\$	47,112
. 1 2000 00	Morgan Hill	Identify where additional bicycle and pedestrian trails can be established adjacent to creeks and streams	\$	32,000
FY 2005-06	Mountain View	Bicycle boulevard from Mayfield Mall area to Stevens	\$	25,000
FY 2005-06	THOUSE THE STATE OF THE STATE O	Creek Trail, including signs, markings and signal modifications	Ψ	20,000

	SPONSOR	PROJECT NAME	AMOUNT		
	Mountain View	ADA Compliant Wheelchair Accessible Ramps	\$	17,000	
FY 2005-06		Program			
	Mountain View	Produce bicycle and pedestrian education and awareness materials, and a new bike map and	\$	5,000	
FY 2005-06		multilingual flyers			
FY 2005-06	Mountain View	Install "bikes wrong way" signs on existing poles along California Street and adjacent streets	\$	5,217	
1 1 2000 00	Palo Alto	Bicycle boulevard along Maybell Ave and Donald Dr.:	\$	75,000	
FY 2005-06		signs, markings, speed tables, & median refuge islands	•	,	
1 1 2003-00	San Jose	Install sidewalk, curb and gutter to improve access to	\$	90,000	
FY 2005-06		Lynhaven Elementary School			
FY 2005-06	San Jose	Install sidewalk, curb and gutter to fill gap on Borina Ave. at Saratoga Ave.	\$	70,000	
	San Jose	Install sidewalk, curb and gutter to improve access on	\$	47,000	
		both sides of Yerba Buena Road at Thompson Creek			
FY 2005-06					
FY 2005-06	San Jose	Install sidewalk, curb, gutter and ADA ramps on Carola Avenue at Clarita Avenue	\$	110,000	
	San Jose	Install sidewalk, curb, gutter, pedestrian crossing and	\$	62,000	
		median island to provide access to Penitencia Creek			
FY 2005-06		County Park			
FY 2005-06	San Jose	Install sidewalk, curb and gutter on Senter Road at Burke Street	\$	58,000	
	San Jose	Install sidewalk, curb and gutter to improve access to	\$	45,000	
FY 2005-06		Toyon Elementary School			
	San Jose	Citywide ADA Compliant Wheelchair Accessible	\$	100,000	
FY 2005-06		Ramps			
	San Jose	Sign and stripe bicycle and pedestrian facilities,	\$	58,397	
		including bike lanes, bike routes, crosswalks, and bike			
FY 2005-06		paths			
	San Jose	Provide bicycle and pedestrian safety education to	\$	35,000	
		elementary school children and adults, purchase			
FY 2005-06		educational material			
	Santa Clara	Install and maintain bicycle and pedestrian facilities,	\$	78,180	
		including bike lanes, bike routes, crosswalks, and bike			
FY 2005-06		paths			
	Saratoga	Acquire right-of-way to upgrade UPRR railroad crossing	\$	95,000	
		in a bulb configuration to allow bicycles to cross at 90			
FY 2005-06		degrees	•	100.010	
	Sunnyvale	Improve Calabazas Creek Trail with additional gates,	\$	182,048	
EV 000E 00		signs, fences, ramp modifications, and a bridge across			
FY 2005-06	0	creek	Φ.	50.000	
	County of Santa Clara	Restripe four co. expressways' shoulders with 8 inch stripes and sign to allow functioning as bicycle shoulder	\$	50,000	
EV 2005 06		stripes and sign to allow functioning as bicycle shoulder			
FY 2005-06	Drontwood	Crasqualk and sidewalk improvements on Minnesets	¢.	24 000	
	Brentwood	Crosswalk and sidewalk improvements on Minnesota Avenue between Deer Creek and Sand Creek	\$	31,000	
FY 2005-06		Avenue between beer creek and Sand Creek			
1 1 2005-06	Union City	Construct 1750 feet by 15 feet textured decorative	\$	53,142	
	Official City	concrete sidewalks plus 5 foot bike lanes on both sides	Ψ	55,142	
FY 2005-06		of 11th Street			
1 1 2005-00	TAM	Update and complete bicycle and pedestrian master	\$	160,000	
	17,1171	plans countywide and for cities and towns in Marin	Ψ	100,000	
FY 2005-06		County			
1 1 2000-00	1	7			

	SPONSOR	PROJECT NAME	AMOUNT		
Westmont Avenue and on Unior Campbell Avenue  Larkspur  Design + construct 13 ft wide Cl		Construct bike lanes on Harriet Avenue north of Westmont Avenue and on Union Avenue south of Campbell Avenue	\$	24,308	
		Design + construct 13 ft wide Class I bike/pedestrian path and modify signals on Magnolia Ave. + Doherty Dr	\$	136,668	
FY 2005-06	County of San Mateo	Develop bike route data for GIS, integrate into countywide GIS files, and maintain bike route GIS data	\$	40,000	
FY 2005-06	City of Napa	Class I path along Napa Valley Wine Train right of way between Redwood Rd/SR 29 and Vallejo St/Soscol Av	\$	85,271	
FY 2005-06	American Canyon	Construct bike lanes and Class I trail adjacent to Commerce Boulevard	\$	34,729	
		Total	\$	21,785,915	

#### **TCM C: Transportation for Livable Communities**

FY 2004-05 MTC TLC Planning Program

Project Sponsor	Project Title	TLC Gran	it
Alameda County			
	Revitalizing Foothill / Seminary: A Model for Oakland's		
City of Oakland	Regional Transit Streets	\$	75,000
City of Berkeley	Downtown Berkeley BART Plaza and Transit Area	\$	75,000
Contra Costa County			
City of Lafayette BART-Downtown Lafayette Pedestrian Linkages Project			20,000
San Francisco County			
San Jose/Guerrero Coalition to Save			
Our Streets	The San Jose/Guerrero Neighborhood Plan	\$	75,000
San Mateo County			
Redwood City	Transit Station Sub-area Precise Plan	\$	71,760
SamTrans	Transforming the El Camino Real to Link Caltrain Stations with Vibrant Downtowns in Redwood City, San Carlos and Belmont	\$	63,840
Santa Clara County	Bellion	Φ	03,040
City of Sunnyvale	Murphy Avenue Streetscape Revitalization	\$	75,000
,	Mulphy Avenue Streetscape Revitalization	Φ	75,000
Sonoma County	December on De de etrica Links and Charle	Φ.	44.400
City of Santa Rosa	Downtown Pedestrian Linkages Study	\$	44,400
	Total	\$	500,000

FY 2004-05 MTC TLC Capital Program

Project Sponsor	Project Title	TLC Grant			
City of Oakland, CEDA	Revive Chinatown – Phase 1	\$	2,200,000		
City of Union City	Union City Intermodal Station –Pedestrian connections and	\$	1,124,000		
Public Works Dept.	New East Plaza				
Richmond Redevelopment Agency	Richmond Transit Village: Intermodal Transit Station	\$	1,581,000		
County of Marin	Cal-Park Hill Tunnel Rehab and Class I Bikeway	\$	1,500,000		
City of Gilroy	Monterey Streetscape Improvements – Fourth Street to Sixth Street	\$	2,500,000		
City of Morgan Hill	Morgan Hill – Depot Street Capital Improvements	\$	2,627,000		
Bay Area Rapid Transit District	Daly City BART- St. Charles Pedestrian & Bike Project	\$	501,000		
City & Co. of San Francisco	Broadway Streetscape Improvements Project – Phase II	\$	2,000,000		
Dept. of Public Works					
City of South San Francisco	BART Linear Park-Huntington Avenue to Orange Avenue	\$	1,933,000		
City of Vallejo	Vallejo Station Pedestrian Links	\$	2,071,000		
City of Petaluma/Eden Housing Inc.	Downtown River Apts Riverwalk and Streetscape Improvements	\$	358,000		
	Total	\$	18,394,000		

**Contingency Projects** 

Union City Intermodal Station – West Plaza Enhancements	\$	1,713,500
MacArthur Transit Hub Streetscape Improvement Project	\$	1,918,000
Streetscape & Gateway		2,400,000
East 14 <sup>th</sup> Street South Area Revitalization Project – La	\$	1,600,000
Palma District		
North Richmond Third Street Upgrades	\$	1,966,000
	MacArthur Transit Hub Streetscape Improvement Project  Streetscape & Gateway  East 14 <sup>th</sup> Street South Area Revitalization Project – La	MacArthur Transit Hub Streetscape Improvement Project \$  Streetscape & Gateway \$  East 14 <sup>th</sup> Street South Area Revitalization Project – La Palma District \$

#### **TCM C: Transportation for Livable Communities**

FY 2005-06 Marin County TLC Capital Program

Project Sponsor	Project Title	TLC	TLC Grant		
Town of Fairfax	Center Boulevard Streetscape Redesign Project	\$	500,000		
County of Marin	Fireside Pedestrian and Traffic Safety Project	\$	198,906		
Town of Corte Madera	Bayside Trail Improvement Project	\$	371,826		
	Total	\$	1,070,732		

FY 2005-06 Alameda County TLC Capital Program

Project Sponsor	Project Title	TLC	Grant
City of Oakland	Coliseum BART Streetscape	\$	500,000
City of Oakland	Oakland Coliseum Pedestrian Walkway	\$	885,000
City of Oakland	W. Oakland Transit Village Streetscape Project	\$	1,300,000
City of Oakland	MacArthur Entry Plaza & 40th Streetscape Project	\$	1,147,000
City of Berkeley	Ashby/Ed Roberts Bicycle/Pedestrian Improvements	\$	1,200,000
City of Union City	Pedestrian/Bicycle Improvements	\$	2,000,000
	Total	\$	7,032,000

FY 2005-06 Sonoma County TLC Capital Program

Project Sponsor	Project Title	TLC	Grant
City of Petaluma	Petaluma Blvd. Pedestrian Enhancements	\$	485,000
City of Rohnert Park	Rohnert Park City Center Drive Improvements	\$	1,150,000
Town of Windsor	Windsor Pedestrian Enhancements & Traffic Calming	\$	235,000
Sonoma County Reg'l Parks Sonoma County Santa Rosa Creek Trail		\$	550,000
Town of Windsor	Windsor Old Redwood Hwy Pedestrian Linkages	\$	338,000
Sonoma County Reg'l Parks	Sonoma County Bodega Bay Bicycle & Pedestrian Trail	\$	535,000
	Santa Rosa Courthouse Square Off-Site Improvements &		
City of Santa Rosa	Gateway Street	\$	1,000,000
	Total	\$	4,293,000

Grand Total	\$ 31,289,732

#### **TCM D: Additional Freeway Service Patrol**

The Bay Area FSP is a joint project of the Metropolitan Transportation Commission Service Authority for Freeways and Expressways (MTC SAFE), the California Highway Patrol (CHP) and the California Department of Transportation (Caltrans). The service is provided by private tow truck companies, selected through a competitive bid process, under contract to MTC SAFE. During the hours of operation, the vehicles and drivers are exclusively dedicated to patrolling their freeway beat. The program is intended to augment the MTC SAFE network of motorist-aid call boxes in the nine Bay Area counties.

#### Current Profile (as of February 2009)

A fleet of 83 trucks patrols some 550 miles of the Bay Area's freeways. Patrol routes are selected based on several factors, including a high rate of traffic and congestion, frequent accidents or stalls, and lack of shoulder space for disabled vehicles.

The FSP tow trucks operate primarily during morning and afternoon commute hours, generally from 6 a.m. to 9 a.m. or 10 a.m. and from 3 p.m. to 6 p.m. or 7 p.m., Monday through Friday. Weekend service is provided in Napa, as well as seasonally along Highway 17, and in some other locations on Sunday.

FSP tow trucks are equipped for nearly any contingency. In addition to the standard auto repair and towing equipment, they carry 5 gallons of diesel fuel, 5 gallons of unleaded gasoline, and 5 gallons of water, as well as an external speaker and public address system.

#### **Funding**

The tow trucks are financed with federal, state and local moneys. Local funds come from the MTC SAFE, which is financed by a \$1 annual vehicle registration fee in participating counties. The service costs approximately \$7 million a year to operate. Another \$2 million is invested in sophisticated communications equipment, including an automatic vehicle location system that enables CHP and Caltrans to monitor the location of the trucks and improve dispatching efficiency.

#### Implementation Plan

See the attached Implementation Plan, which is also available at: http://www.fsp-bayarea.org/implementation\_plan/lplan.pdf

## BAY AREA FREEWAY SERVICE PATROL PROGRAM

BEAT	LOCATION	BEAT	CALTRANS ONE WAY	START	ENDING		EKDAYS	1	SUNDAY	# OF	# OF	# OF	# OF	NOTES	TOTAL BE
ID CONTRACTOR	COUNTY   ROUTE	LIMITS	LENGTH (IN MILES)	DATE	DATE	AM SHIFT	MIDDAY SHIFT	PM SHIFT	PM SHIFT	TOW TRUCKS	PICKUP TRUCKS	FLATBED TRUCKS	BACKUP TRUCK		CONTRACT III HOURS
1 Redhill Towing	ALA 980	Interstate 580 to Interstate 880	2.03	07/01/07	07/26/09	6:00-10:00		15:00-18:30	13:00-19:00	2	1			ь	12,395 1
	ALA 880	7th Street to Jackson Street	2.04												,,,,,,
	ALA 24 CC 24	Interstate 580 to Contra Costa County Line Contra Costa County Line to Oak Hill Road	4.39 6.25												
· ·	CC/ALA 13	State Route 24 to Redwood Avenue	(4.23)											e	
2 A-One Towing Service	ALA 80	Powell Street to Contra Costa County Line	4.25	07/01/07	07/26/09	6:00-10:00	10:00-15:00	15:00-19:00	13:00 - 19:00	2	1		1	a, b, c	15,755 <b>2</b>
	CC 80 ALA/CC 580	Alameda County Line to San Pablo Dam Road  Interstate 80 to Western Drive/Pt. Molate	4.34 6.01												
3 Palace Garage	ALA 880	Alvarado-Niles Road to State Route 238	7.66	06/25/07	06/26/11	06:00-10:00		15:00-19:00	13:00-19:00	2				b,c	17,132 <b>3</b>
4 Palace Garage	ALA 92 ALA 880	Interstate 880 to Clawiter Road Broadway to State Route 238	1.91	07/01/07	07/26/09	6:00-10:00		15:00-19:00	13:00-19:00	2	1			b	13,170 4
-	ALA 238	Interstate 880 to Interstate 580	2.11										,		·
5 K&S Tow	CC 680 CC 24	Stone Valley Road to Marina Vista Road  Oak Hill Road U/C to Interstate 680	13.89	07/02/07	07/04/11	06:00-09:00		14:00-18:30		2	1		1	b	22,523 5
6 B&A Body Works & Towing	SM 101	State Route 92 to SF City Limit/101 to Foster City Boulevard	14.23	07/01/07	07/05/09	6:00-10:00	10:00-15:00	15:00-19:00		2	2		1	a, b	18,754 <b>6</b>
7 Redhill Towing	SM 92 MRN 101	Interstate 101 to Foster City Boulevard  Alexander to 3rd Street/Irwin Street (Central San Rafael Exit)	1.47 10.28	07/03/05	07/06/08	6:00-10:00		15:00-19:00	13:00 - 19:00	2			1	b, c	13,090 7
8 Campbell's Towing	MRN 580 SCL 101	Highway 101 to Interstate 580 San Quetin  Blossom Hill Road to Ellis Street	1.60 18.40	07/01/07	07/05/09	6:00-10:00		15:00-19:00	13:00 - 19:00	2	2		1	b, c	16,808 8
o Campoen's rowing	SCL 237	Highway 101 to Lawrence Expressway	2.12	07/01/07	01103109	0.00 10.00		13.00 17.00	15.00		-		•	0, 0	
9 Campbell's Towing	SCL 280 SCL 85	Interstate 680/Highway 101 to Foothill Exp.  Junction Route 280 to El Camino Real	11.45	06/11/07	06/10/11	6:00-10:00		15:00-19:00		3	1		1	b	32,032 <b>9</b>
	SCL 87	State Route 85 to Hwy. 101	9.22												
10 Sunrise Enterprise 87	SCL-SM 101 SCL 92	Ellis Street to State Route 92  Junction Route 101 to El Camino Real	17.44 0.93	06/11/07	06/10/11	6:00-10:00		15:00-19:00		2	1			a, b	24,024 10
11 B&A Body Works & Towing	SF 101	Cesar Chavez to San Mateo Co. Line	2.92	06/11/07	06/12/11	6:00-10:00	10:00-15:00	15:00-19:00	10:00-16:00	2				a, b,c	22,473
	SF 280 SM 101	San Mateo Co. Line to Highway 101  Harney Way to San Francisco Co. Line	4.34 0.41												
	SM 280	Geneva/Ocean Avenue to San Francisco Co. Line	1.77												
(Bridge Tow Coverage)	SF 280	Highway 101/Interstate 280 Interchange to Sixth Street	(3.2)											e	
(Bridge Tow Coverage)  12 Ken Betts Towing	SF 80 CC 80	Cesar Chavez to Interstate 80/Fourth Street San Pablo Dam Road to Cummings Skyway	(1.5) 8.39	07/09/07	07/10/11	6:00-10:00	10:00-15:00	15:00-19:00	13:00-19:00	2				a, b, c	22,473 12
13 Bill's Towing 14 All Ways Tow & Transport	MRN 101 ALA 880	Interstate 580 to Junction Route 37  Mowry Avenue to Alvarado Niles Road	9.13 5.84	06/25/07 07/01/07	06/26/11 07/24/09	6:00-10:00 6:00-10:00		14:30-18:30 15:00-19:00	13:30-18:30	2 2				b, c	17,282 <b>13</b> 8,272 <b>14</b>
, and the second	ALA 84	Thornton Avenue to Interstate 880	2.26											Ů	
15 Yarbrough Bros. Towing	SON 101	Wilfred Avenue to River Road	10.8	07/02/07	07/01/11	6:30-9:30		15:30-18:30	See separate beat	1					6,006 15
16 Lima Tow	SCL 17	Junction Route 9 to Summit Road	7.07	07/09/07	07/10/11	6:30-9:30		15:30-18:30	16/SC schedule 8:00-16:30 Sat. &	1				b, c, f	7,974 16
17 Sierra Hart		Interstate 80 to Napa Co. Line	2.95	07/23/07	07/24/11	6:00-10:00		15:00 -19:00	Sun.	1 wkdy, 2 wknd			1 wkdy		15,573
	NAP 29	Napa Co. Line to Sonoma Co. Line State Route 37 to Oakville Cross Road	11.60 24.0												
	SON 12 NAP 29	Sonoma Co. Line to Junction 116  Oakville Cross Road to State Route 128	4.90 (1.8)											e	
18 All Ways Tow & Transport	SCL 880	Junction Route 237 to Alameda County Line	2.08	07/01/07	07/10/09	6:00-10:00		15:00-19:00		2				b	8,112 <b>18</b>
19 Lima Tow	ALA 880 SCL 880	SCL County Line to Mowry Avenue  Junction Route 237 to Junction Route 17	7.18 8.42	07/01/07	07/10/09	6:00-9:00		15:00-19:00		2	1			b	10,647 19
	SCL 17 SCL 237	Junction Interstate 880 to Junction Route 9  Junction Interstate 880 to Lawrence Expressway	6.88 4.70												
20 Nelson's Tow	SM 280	Geneva/Ocean Avenue to Interstate 380	8.18	07/01/07	07/10/09	6:30-9:30		15:00-18:00		2				b	6,084 20
21 Matos Towing & Transport	SM 380 ALA 680	Interstate 280 to Highway 101 Scott Creek to Alcosta Boulevard	1.67 21.35	07/01/07	07/10/09	5:30-9:30		15:00-19:00		1	1	1	1	b	12,168 21
22 Palace Garage	ALA 580 ALA 580	Vasco Road to Santa Rita Grant Line Road to Vasco Road	8.25 8.23	07/23/07	07/24/11	5:30-9:30		15:30-19:00	13:00-19:00	2	1			b, c, d	25,685 22
23 Campbell's Towing	SCL/ALA 680	Highway 101 to Scott Creek Road	10.17	07/01/07	07/10/09	5:30-9:30		15:00-19:00		2				b	8,112 <b>23</b>
24 Roadrunner Tow	SOL 680 SOL 780	Interstate 80 to Junction 780 Junction 680 to Junction 80	14.30 6.42	07/23/07	07/22/11	6:00-9:00		15:30-18:30		1				OD.	6,036 24
25 B&D Towing	CC 4 CC 242	Hillcrest Avenue to Pacheco Blvd.  State Route 4 to Interstate 680	20.39	07/01/07	07/17/09	5:30-9:30		15:30-19:00		2	1			Ь	11,520 25
26 A-One Tow Service	ALA 580	Harrison Street/Oakland Avenue to Junction Route 238	13.47	07/01/07	07/17/09	6:30-9:30		15:30-18:30		1		1		b	6,144 <b>26</b>
27 Palace Garage	ALA 13 ALA 580	Redwood Avenue to Interstate 580 Santa Rita Road to Junction 238	(0.0) 12.86	06/25/07	06/26/11	6:00-9:30		15:30-18:30	13:00-19:00	2	1			e b,c	21,020 <b>27</b>
28 Bill's Towing 29 Roadrunner Tow	MRN/SON 101 SOL 80	State Route 37 to East Washington Boulevard  Magazine Street to Abernathy Road	13.1 14.04	07/01/07 07/09/07	07/17/09 07/10/11	5:30-9:30 6:00-9:00		15:30-18:30 15:30-18:30	13:00-19:00	1 2				b b, c, h	3,584 <b>28</b> 15,020 <b>29</b>
			0						13.00-17.00					0, 0, 11	·
30 Nelson's Tow	SM 92 SM 280	State Route 1 to Highway 280 Interstate 380 to State Route 92	8.03 10.20	07/23/07	07/22/11	6:00-9:30		15:30-18:30		2				b	13,013 30
30 Neison's Tow		Interstate 280 to Highway 101	4.83												
	SM 92		12.6	07/01/07	07/19/09	6:00-9:00	ļ	16:00-19:00	13:00 - 19:00	2		1		b, c	6,900 31
31 Campbell's Towing	SCL 101	Blossom Hill Road to East Dunne Avenue  Interstate 280 to Cottle Road		07/01/07	07/17/09	6:00-9:00		16:00-19:00	1	2				h	6 144 32
,	SCL         101           SCL         85           SON         101	Blossom Hill Road to East Dunne Avenue Interstate 280 to Cottle Road East Washington Boulevard to Wilfred Avenue	16.48 10.26	07/01/07 07/24/05	07/17/09 07/20/08	6:00-9:00 6:00-9:00		16:00-19:00 15:30-18:30		1				b b	6,144 <b>32</b> 4,482 <b>33</b>
31 Campbell's Towing 32 Dick's Automotive Transport 33 Yarbrough Bros. Towing 34 Vacaville Tow	SCL         101           SCL         85           SON         101           SOL         80	Interstate 280 to Cottle Road  East Washington Boulevard to Wilfred Avenue  Abernathy Road to I-505 Vaca Valley Road	16.48 10.26 12.54	07/24/05 07/09/07	07/20/08 07/10/11	6:00-9:00 6:00-9:00		15:30-18:30 15:30-18:30	13:00-19:00	1 2				b b, c, h	4,482 <b>33</b> 15,020 <b>34</b>
31 Campbell's Towing 32 Dick's Automotive Transport 33 Yarbrough Bros. Towing	SCL         101           SCL         85           SON         101	Interstate 280 to Cottle Road East Washington Boulevard to Wilfred Avenue	16.48 10.26	07/24/05	07/20/08	6:00-9:00		15:30-18:30	13:00-19:00	1				b	4,482 33

#### **TCM E: Transit Access to Airports**

#### **BART to San Francisco International Airport:**

S. San Francisco: From Colma BART station to the new SFO station; Extend BART system to the San Francisco International Airport.

#### **BART Fares and Schedules**

The latest BART fares and schedules (as of January 2008) can be found at: http://www.bart.gov/guide/brochures.aspx

#### **Service Adjustments**

See attached document for service adjustments overtime since June 2003 through December 2006.

### **SFO Service Changes Over Time**

Below is a list and description of service changes that have been implemented since the San Francisco Extension opening on June 22, 2003 through December 31, 2006. Some of these changes are major system changes. Other changes are more minor involving train sizing.

#### June 22, 2003 - SFO Initial Service

Bay Point trains provide service to Millbrae during all hours of operation, all week. Dublin trains provide service to the San Francisco Airport (SFO) during all hours of operation, all week. These routes operate on 15 minute headways during the weekday, and on 20 minute headways during evenings and on weekends. A shuttle train provides service between Millbrae and SFO on 20 minute headways during all hours of operation, all week. In addition to the base 15 minute service, three AM peak period rush trains provide service from Bay Point to Daly City, then operate express from Daly City to SFO. These three trains return during the evening peak period and operate express from SFO to Daly City, then on to Bay Point.

- 1. Direct service to/from Millbrae and direct service to/from SFO
- 2. Peak rush trains provide Bay Point line passengers direct service to/from SFO during the peak periods
- 20 minute shuttle does not synch with the 15 minute base service during the day

#### February 9, 2004

Bay Point trains provide direct service to SFO, then continue to Millbrae. On the return trip these trains follow the same route back to Bay Point. This service route has been called the "Reverse L" service because the shape of the service on the SFO extension resembles a backward or reverse "L" shape. During the 3-1/2 hour AM and PM peak period on weekdays, Richmond trains provide direct service to Millbrae, then continue to SFO. On the return trip these trains follow the same route back to Richmond. This service route is referred to as the "L" service. The Richmond trains do not operate on the weekend. When the Richmond trains are operating on the extension during the week the Bay Point trains terminate at SFO and do not continue to Millbrae. At all other times (off-peak, evenings and weekends) the Bay Point trains complete the "Reverse L" service pattern. There are no other direct peak period rush trains. Service during the day (and during the peak rush) is 15 minutes, while evenings and weekends operate at 20 minute headways.

- 1. Provides for direct service on all extension routes to Millbrae and SFO, no need to transfer
- 20 minute shuttle (during normal 15 minute service) replaced by 15 minute direct trains
- 3. During off-peak, evenings and weekends, direct service to Millbrae is through the SFO station

#### March 8, 2004

Train sizing adjustments: Train 361 increased from 4 to 5-car train off-peak. Train 441 changed to 10-car peak size for all PM trips instead of breaking to 5-car train on last trip. Other minor adjustments were made to the 200s and 500s.

#### September 13, 2004

Bay Point trains provide direct service to SFO, then continue to Millbrae. This service provides "Reverse L" service and operates during all hours of operation, all week. During the 3 hour AM and PM peak period on weekdays, Richmond trains provide direct service to SFO, then continue to Millbrae in a "Reverse L" service configuration. During the 3 hour AM and PM peak period (weekdays only) the Richmond and Bay Point trains both provide service directly to and from Millbrae/SFO. The Richmond trains do not operate on the weekend. Service during the day on each route (and during the peak rush) is 15 minutes, while evenings and weekends operate at 20-minute headways.

1. Provides for direct service on all extension routes to Millbrae and SFO, no need to transfer

2. During all hours, direct service to Millbrae is through the SFO station (but is effectively every 7.5 minutes during the 3 hour AM and PM peak periods)

#### December 13, 2004

Train sizing adjustments were made to better match capacity with demand, generally to shorter trains.

#### April 23, 2005

Train sizing adjustments: The 300 series trains on Saturday were increased from 8 to 9-car trains.

#### June 13, 2005

Train lengths were generally shortened to an 8-car plan in two phases, in June and August, 2005, with peak size trains running all day on the Bay Point line.

#### August 15, 2005

Second phase of implementing the "8-car" plan.

#### September 12, 2005

Dublin trains provide direct service to SFO, then continue to Millbrae in a "Reverse L" service configuration. Only the Dublin trains will provide service to the extension on weekdays and weekends. Richmond and Bay Point trains will truncate at Daly City. Service during the day (and during the peak rush) is 15 minutes, while evenings and weekends operate at 20-minute headways. Although direct service from Bay Point has been replaced with this new service, the transfer time from a Bay Point base train to SFO train (from Dublin) is only 3-4 minutes in each direction.

#### September 22, 2005

Extend service from Richmond and lengthen trains. Up to six consists will be lengthened from 4 to 8-car trains. Richmond trains to Daly City will be extended to Colma for two hours in the morning and two hours in the evening.

#### October 10, 2005

The following adjustments were made:

#### <u>Weekday</u>

100s - three trains lengthened

200s - one train lengthened, Make/Break timing changed

300s - several trains lengthened with a few trains reduced in size

400s - one train lengthened

500s - No change since September 22, 2005 (Make/Break timing)

#### Saturday

300s - some trains lengthened

#### Sunday

300s - some trains lengthened

#### December 5, 2005

The following adjustments were made:

#### Weekday

100s – 115 becomes the last AM Break train

300s - Train 323 and 363 increased from 8-car to 9-car trains

#### <u>Saturday</u>

200s - All trains are now 6-car trains during the day

#### January 30/31, 2006e

The following adjustments were made:

#### Weekday

#### 100 Series Trains (net +1)

Train 101 +1 (9 to 10 cars) peak increase

Train 115 off peak increase 4 to 5 cars

#### 200 Series Trains (net 0)

No change

#### 300 Series Trains (net –2)

Train 365 off peak decrease only on dispatches of 20:58, 22:19, and 23:38

Train 367 +1 (9 to 10 cars) off peak decrease only on dispatches of 21:18, 22:39, and 24:00

Train 371 –1 (10 to 9 cars)

Train 377 -1 (10 to 9 cars)

Train 381 –1 (10 to 9 cars)

Train 331 -2 (10 to 8 cars)

Train 335 +2 (8 to 10 cars)

#### 400 Series Trains (net +2)

Train 443 –1 (9 to 8 cars) for AM peak period only

Train 445 +1 (8 to 9 cars)

Train 453 –1 (9 to 8 cars) for PM peak period only

Train 455 +2 (8 to 10 cars) and off peak increase 4 to 5 cars

#### 500 Series Trains (net +10)

Train 501 +1 (8 to 9 cars) peak increase and off peak increase 4 to 5 cars

Train 503 +1 (8 to 9 cars) peak increase and off peak increase 4 to 5 cars

Train 505 +1 (8 to 9 cars) peak increase

Train 507 +1 (8 to 9 cars) peak increase

Train 509 +1 (8 to 9 cars) peak increase

Train 511 +1 (8 to 9 cars) peak increase

Train 513 +1 (8 to 9 cars) peak increase and off peak decrease 8 to 5 cars

Train 519 +1 (8 to 9 cars) peak increase

Train 521 +1 (8 to 9 cars) peak increase and off peak increase 4 to 5 cars

Train 523 +1 (8 to 9 cars) peak increase

#### Saturday

100s - no change

200s – no change

300s - All 8-car trains are now 9-car trains

400s - no change

500s – Four trains increased from 4 to 5-cars (501, 505, 511, and 515)

#### <u>Sunday</u>

200s – no change

300s - no change

500s – All trains 9-car midday and some offpeak increased from 4 to 5-cars (503, 505, and 515)

## Appendix E Methodology for Bay Area Conformity Determinations



## **Air Resources Board**

# Gray Davis Governor

# Alan C. Lloyd, Ph.D. Chairman

1001 I Street • P.O. Box 2815 • Sacramento, California 95812 • www.arb.ca.gov

November 30, 2001

Mr. Wayne Nastri Regional Administrator U.S. Environmental Protection Agency Region IX 75 Hawthorne Street San Francisco, California 94105

Dear Mr. Nastri:

The Air Resources Board (ARB/Board) hereby transmits the Bay Area emission factor model (SF Bay Area-EMFAC 2000) to the U.S. Environmental Protection Agency (U.S. EPA) for approval and use in the 2001 San Francisco Bay Area State Implementation Plan (Bay Area SIP) and subsequent Bay Area conformity determinations.

SF Bay Area-EMFAC 2000 is tailored specifically to the San Francisco Bay Area. The emission factors contained in SF Bay Area-EMFAC 2000, along with updated activity data from the Metropolitan Transportation Commission (MTC), provide the basis for the mobile source emissions budgets in the 2001 Bay Area SIP. SF Bay Area-EMFAC 2000 will be used for subsequent Bay Area conformity determinations. At a public meeting on November 1, 2001 the ARB Board approved SF Bay Area-EMFAC 2000 for these purposes following a 30-day public notice. At the time the Bay Area SIP was being developed, this model was the most current emission factor model available. SF Bay Area-EMFAC 2000 was based on EMFAC2000. The documentation for EMFAC2000 was publicly available beginning in May 2000 and made available for use by the Bay Area Air Quality Management District when it began developing the 2001 Bay Area SIP in November 2000.

The three Bay Area co-lead agencies responsible for developing the Bay Area SIP have committed to do a mid-course review of the Bay Area SIP by December 31, 2003 and revise the 2001 SIP by March 2004. ARB has committed to submit the revised Bay Area SIP to U.S. EPA by April 15, 2004. The mid-course review will use the most current emission factor model available at that time to develop the mobile source emissions budgets. This model will be EMFAC2001 or its successor.

The energy challenge facing California is real. Every Californian needs to take immediate action to reduce energy consumption. For a list of simple ways you can reduce demand and cut your energy costs, see our Website: <a href="http://www.arb.ca.gov">http://www.arb.ca.gov</a>.

California Environmental Protection Agency

This transmittal provides documentation of the emission factors and activity data used in SF Bay Area-EMFAC 2000 to develop the 2001 Bay Area SIP. In addition, it includes the methodology ARB will be using to conduct Bay Area conformity determinations.

#### SF Bay Area-EMFAC 2000 Emission Factor Model Documentation

Comparison between MVEI7F/7G and SF Bay Area-EMFAC 2000

The emission factors used in the SF Bay Area-EMFAC 2000 emission factor model represent a major improvement over emission factors used in older models such as MVEI7F and MVEI7G. SF Bay Area-EMFAC 2000 exhaust hydrocarbon emission rates are significantly higher than the emission rates included in the older models. The increase in exhaust hydrocarbon rates is mainly a result of the following changes:

- More accurately reflecting real-world driving by using the Unified Cycle (UC) driving cycle rather than the Federal Test Procedure (FTP);
- Using new speed adjustment factors to better reflect how emissions change as average driving speeds change;
- Representing 45 model years, rather than only 35; and
- Incorporating new vehicle test data.

Evaporative hydrocarbon emission rates in SF Bay Area-EMFAC 2000 are also significantly higher than the older models' emission rates. The most important changes causing the increase in evaporative hydrocarbon emission rates include:

- Higher hot soak emission rates, especially for older catalyst-equipped vehicles;
- · Higher running loss emission rates, based on new data; and
- Including emissions for vehicles with liquid fuel leaks.

Emission rates for oxides of nitrogen (NOx) are also significantly higher in SF Bay Area-EMFAC 2000 than in the older models. The increased estimates of NOx emission rates are primarily due to the following changes:

- Inclusion of "off-cycle NOx" (i.e., NOx emissions that were not represented in the certification driving cycle); and
- Incorporation of new vehicle test data for catalyst equipped passenger cars and light trucks.

#### Incorporation of Latest Standards

SF Bay Area-EMFAC 2000 also includes the effects of recently adopted standards on the emissions of the on-road fleet. The future year emission rates in SF Bay Area-EMFAC 2000 reflect the adopted standards described below.

#### Supplemental Federal Test Procedure

Two supplemental test procedures to the FTP were adopted by the Board in July of 1997. These new standards are applicable to passenger cars, light-duty trucks, and medium-duty vehicles weighing 8,500 pounds or less. These standards require the

control of excess emission of hydrocarbon and oxides of nitrogen during "off-cycle" operations (high speed and hard acceleration), and excess emissions associated with the use of air conditioning. The new standards are to be phased-in between 2001 and 2005.

#### Low Emission Vehicles (LEVII)

The second phase of Low Emission Vehicle Standards (LEVII) was adopted by the Board in November of 1998. This action imposed more stringent hydrocarbon, carbon monoxide, NOx and exhaust particulate matter emissions standards for passenger cars, light-duty trucks and medium-duty vehicles up to 14,000 pounds sold in California beginning in 2003.

#### Near Zero Evaporative Standards

Also in November 1998, the Board adopted new standards for the emissions of evaporative hydrocarbons (diurnal, hot soak and resting loss). The standards were reduced from 2 grams per test (hot soak plus diurnal) for passenger cars, to 0.5 grams per test.

#### New On-Road Motorcycle Standards

In December of 1998, the Board adopted lower exhaust emission standards for on-road motorcycles. These standards, which may require future motorcycles to utilize catalytic converters, are applicable to new motorcycles sold in California beginning in 2004.

#### Off-Cycle NOx Mitigation

In a settlement reached between the federal government, the Air Resources Board and heavy-duty engine manufacturers, several mitigation measures were agreed to regarding off-cycle NOx emissions. In addition to ending the practice of defaulting to an advanced timing condition during extended cruise operation, several manufacturers have agreed to perform "low emission" rebuilds for in-use engines. These rebuilds will lower the emissions of the in-use fleet.

#### New Exhaust Emissions Standards for Urban Transit Buses

In February of 2000, the Board adopted a regulation that allows transit agencies the choice between either a diesel or alternative fuel "path" to lower emissions. Beginning in 2002, over the course of 10 years, this regulation requires increased introduction of

cleaner engine buses in transit agencies' fleets, use of cleaner diesel fuel, retrofits to reduce exhaust particulate matter (PM) emissions from older diesel buses, and use of zero-emission buses (ZEBs).

#### Public Review

The emission factors used in SF Bay Area-EMFAC 2000 were developed in a 3-year process and were subject to public review and comment during three workshops held in 1998, 1999, and 2000. Throughout the comment period, ARB received a number of written and verbal comments, which were addressed in the development of the emission factor model.

Further detail regarding the development of the SF Bay Area-EMFAC 2000 emission factor model may be found in the attached Technical Support Documentation. The Technical Support Documentation refers to broader work on the statewide EMFAC2000 emission factor model, but also applies to the region specific SF Bay Area-EMFAC2000.

#### **Activity Data Documentation**

The Bay Area vehicle miles traveled (VMT), VMT growth rates, and VMT-speed distributions incorporated into SF Bay Area-EMFAC 2000 represent the best current activity data estimates available. The derivation of these estimates are explained below.

#### Vehicle Miles of Travel

Bay Area VMT estimates for calendar year 2000 are based on the ARB VMT estimation methodology using mileage accrual rates derived from Smog Check odometer data and Department of Motor Vehicle vehicle populations (see Section 7 of the attached Technical Support Documentation for further detail on the ARB VMT estimation methodology).

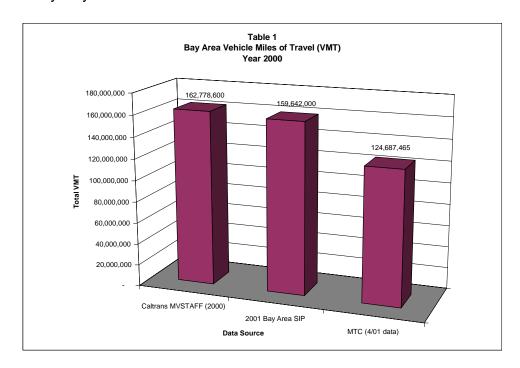
The decision to use ARB's VMT estimate instead of the VMT estimate from MTC's BAYCAST-90 travel demand model for calendar year 2000 was made in an agreement between MTC and ARB. As Table 1 illustrates, MTC's 2000 VMT estimate for the region is about 22 percent lower than both ARB and Caltrans' estimates. The ARB and Caltrans<sup>1</sup> methods for estimating VMT were developed independently of each other, yet fall within 1 percent of each other.

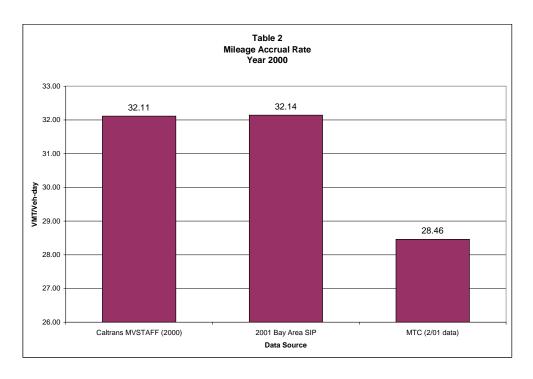
Additional justification for using the ARB VMT estimation methodology is found in the estimate of the number of miles driven by each vehicle per day (i.e., the mileage accrual

<sup>&</sup>lt;sup>1</sup> Caltrans' VMT estimate was taken from the annual "Motor Vehicle Stock, Travel, and Fuel Forecast" (MVSTAFF) report. The MVSTAFF report forecasts statewide VMT based on statewide vehicle population data from the DMV, fuel consumption estimates from the Board of Equalization, and fuel economy estimates derived from the national fuel economy standards. Statewide VMT estimates are then disaggregated to the county level using county auto registration and road system mileage ratios.

rate). Table 2 compares mileage accrual rates from various data sources. MTC's estimates appear too low to be consistent with odometer readings collected in the Smog Check program. MTC's mileage accrual estimates are 11 percent lower than both Caltrans' ARB's estimates for the Bay Area.

For the purposes of the 2001 Bay Area SIP, MTC agreed to use ARB's 2000 VMT estimate. It was also agreed that the difference in VMT between ARB's and MTC's calendar year 2000 VMT estimates would be used as a "correction" for all future analysis years.





#### VMT Growth Rates

In the agreement between ARB and MTC, ARB agreed to use MTC's VMT growth rate as implied by the VMT estimates produced by BAYCAST-90. The rationale for this is that while ARB questions the level of travel in calendar year (CY) 2000 as estimated by MTC's travel demand model, ARB is not questioning future year growth projections included in the travel demand model.

#### VMT-Speed Distributions

The final pieces of activity data provided by MTC and incorporated into SF Bay Area-EMFAC 2000 are the VMT-speed distributions for two calendar years (2000 and 2005). Based on consultation between MTC and ARB staff, ARB incorporated the VMT-speed distributions into SF Bay Area-EMFAC 2000 by applying CY2000 speed distributions to CYs 2000-2003, and CY2005 speed distributions to CYs 2004+.

#### **Methodology for Bay Area Conformity Determinations**

For all Bay Area conformity determinations based on the mobile source emissions budgets set in the Bay Area SIP (using SF Bay Area-EMFAC 2000), the following stepwise methodology will be followed:

- MTC will submit to ARB updated VMT-speed distributions and updated VMT estimates by county for all relevant analysis years. ARB will follow the procedures below for analysis years for which MTC does not submit new activity data (i.e. for which activity data does not change from MTC's original SIP submittal):
  - ARB will use the speed distributions submitted by MTC for the most recent calendar year prior to the analysis year of interest. For example, if MTC submits new VMT-speed distributions for 2005 and 2010, but not for the 2006 analysis year, the 2006 analysis year will use the speed distributions submitted for 2005. VMT-speed distributions will not be interpolated.
  - The VMT estimate for each county will be interpolated using county-specific compounded growth rates.<sup>2</sup> The interpolated VMT will then be used for the following steps.
- 2. ARB will calculate VMT for the portions of Sonoma and Solano Counties that fall in the San Francisco (S.F.) Air Basin. This is necessary since the SIP budgets are based on the S.F. Air Basin (which covers only the southern portions of Solano and Sonoma Counties), while the MTC VMT estimates include the full nine Bay Area counties. The county portions will be calculated by multiplying the full county VMT submitted by MTC by the VMT ratio (partial county/county) derived from SF Bay Area-EMFAC 2000.<sup>3</sup> In year 2000, about 71 percent of Solano County, and 77 percent of Sonoma County VMT occurred in the S.F. Basin.
- 3. ARB will calculate the year 2000 difference in VMT between the VMT estimate included in the SF Bay Area-EMFAC 2000 runs<sup>4</sup> and the VMT estimate submitted by MTC for conformity.<sup>5</sup> The resulting differences by county represent the VMT "correction" between ARB and MTC's VMT estimates.
- 4. The VMT correction will be added by county to the submitted VMT for all analysis years, resulting in the "target" VMT estimate that will be used for the conformity modeling runs.6

<sup>&</sup>lt;sup>2</sup> For example, 2006 VMT is interpolated from 2005 and 2010 VMT estimates submitted by MTC by the following equation:  $VMT_{2006} = (VMT_{2010} / VMT_{2005})^{0.2} * VMT_{2005}$ 

<sup>&</sup>lt;sup>3</sup> For the S.F. Basin portions of Solano and Sonoma County VMT:

S.F. Basin County Portion VMT<sub>MTC</sub> = [S.F. Basin County Portion VMT<sub>SFBavArea-EMFAC2000</sub> / Total County VMT

SFBayArea-EMFAC2000] \* Total County VMT<sub>MTC</sub>

SF Bay Area-EMFAC 2000 calculates VMT based on Smog Check odometer readings and DMV vehicle registration data for light duty vehicle classes, and instrumented truck data for the truck classes.

<sup>&</sup>lt;sup>5</sup> VMT correction<sub>county a</sub> = SIP VMT<sub>CY2000</sub> – MTC VMT<sub>CY2000</sub>

<sup>&</sup>lt;sup>6</sup> Target VMT<sub>county a</sub> = MTC VMT<sub>county a</sub> + VMT correction<sub>county a</sub>

- 5. The county-specific target VMT in the conformity modeling runs will be achieved in SF Bay Area-EMFAC 2000 by modifying the county-specific vehicle populations in SF Bay Area-EMFAC 2000 using the What-if-Scenario (WIS) option. Since vehicle population and VMT are linearly related in SF Bay Area-EMFAC 2000, to obtain the "target" vehicle population, ARB staff will take the ratio between the SIP VMT estimates and the target VMT for each analysis year and apply them to the SIP vehicle population estimates for each respective analysis year.<sup>7</sup>
- 6. Once the target vehicle populations have been calculated, ARB staff will run SF Bay Area-EMFAC 2000 using the WIS option to adjust vehicle populations by county, and incorporate any updated speed distributions.
- 7. ARB staff will then apply control factors to the model output to adjust for emission reduction measures not included in the SF Bay Area-EMFAC 2000 emission factor model or changed since the model was developed.
- 8. Finally, ARB staff will compare the results to the SIP budgets for the conformity demonstration.

If you have questions regarding this submittal, you may contact me at (916) 445-4383, or have your staff contact Ms. Cynthia Marvin, Chief of the Air Quality and Transportation Planning Branch, at (916) 322-7236.

Sincerely,

/s/

Michael P. Kenny Executive Officer

**Enclosures** 

cc: See next page.

<sup>&</sup>lt;sup>7</sup> Target Veh Pop = [((Target VMT – SIP VMT) / SIP VMT) \* SIP Veh Pop] + SIP Veh Pop

cc: (w/o Enclosures)
Mr. Jack Broadbent, Director
Air Division
U.S. Environmental Protection Agency
Region IX
75 Hawthorne Street
San Francisco, California 94105

Ms. Ellen Garvey, Executive Officer Bay Area Air Quality Management District 939 Ellis Street San Francisco, California 94109

Mr. Steve Heminger, Executive Director Metropolitan Transportation Commission 101 Eighth Street Oakland, California 94607

Mr. Eugene Leong, Executive Officer Association of Bay Area Governments 101 Eighth Street Oakland, California 94607

Ms. Cynthia Marvin Air Resources Board

# Recommended Methods for Use of EMFAC2002 To Develop Motor Vehicle Emissions Budgets and Assess Conformity

As the agency charged with estimating motor vehicle emissions for air quality plans, the Air Resources Board (ARB) has improved the EMFAC modeling tool for use in combination with estimates of vehicle population and activity to develop motor vehicle emissions budgets and assess transportation conformity. The most recent version of this tool, EMFAC2002, has been transmitted to the U.S. Environmental Protection Agency (U.S. EPA) for approval for use in State Implementation Plans (SIPs) and conformity assessments. This paper describes the recommended practices for ARB, air districts, metropolitan planning agencies (MPOs) and regional transportation planning agencies (RTPAs) to use vehicle activity in conjunction with EMFAC2002 emission rates to calculate emissions budgets and conduct conformity assessments.

The vehicle activity indicators commonly used to develop emissions inventories are vehicle trips and vehicle miles of travel (VMT) by speed, vehicle class and time of day. Though not a direct measure of travel activity, vehicle population may also be a variable for these purposes, as described below.

Vehicle trips. In California, MPOs and RTPAs use demographic forecasts and travel demand models to develop estimates of current and future daily VMT, daily vehicle trips and average travel speeds for links in the transportation network. ARB separately estimates daily vehicle trips, but defines trips as the number of times a vehicle is started, rather than a number of specific daily destinations. This distinction is important; ARB and U.S. EPA studies find that vehicles are started five to six times per day, while trips associated with destinations as reported through travel surveys and predicted in travel demand models occur three to four times per day. Because start emissions and the duration of time between starts are crucial to emissions estimation, ARB equates vehicle trips with vehicle starts. Though EMFAC2002 permits model users to alter estimates of vehicle trips used to estimate emissions, ARB recommends that the model's default estimates of vehicle trips (starts), developed from instrumented vehicle studies, be used for air quality planning and conformity purposes. Alternatively, for vehicle classes where appropriate local data are made available for review through the interagency consultation process, use of trip factoring or other methods to fully account for vehicle starts may be employed. Such alternative approaches should be discussed in the interagency consulation process.

WIS Input TRS Trips = EMFAC Default Trips \* (RTPA TRS Trips / RTPA Baseline Trips)

<sup>&</sup>lt;sup>1</sup> An exception would occur when a user chooses to factor these start-based trips to account for trip reduction programs. EMFAC2002 start-based trips rather than destination-based trips should serve as the baseline for this adjustment. The adjustment would be made through the What-If Scenario (WIS) function of EMFAC2002 as follows, where TRS denotes the trip reduction scenario:

**Vehicle speeds.** Most travel demand models provide output of estimated average speed by time period and link that may be summarized for use in EMFAC2002. For each major vehicle class and up to 24 hourly time periods, total VMT is divided into 13 different speed "bins" (5 mph through 65 mph) and used as input to EMFAC2002. ARB recommends continuation of this current practice to develop emissions budgets and assess conformity. Travel from intrazonal trips should be assigned to the appropriate speed bin based on the speed assigned to that travel in the travel demand model. VMT for each speed bin and time period can be used as input through the WIS function of EMFAC2002. It is also possible to input this data specific to vehicle class if adequate and defensible local data are available.

**Vehicle population.** Vehicle trips (starts) in EMFAC2002 are estimated as a function of the number of vehicles, or vehicle population, by county. The population of each class of motor vehicle is estimated and forecast from Department of Motor Vehicles (DMV) registration data. EMFAC2002 assumes there is a relationship between vehicle population and VMT, carried through mileage accrual rates.<sup>2</sup> In the default case, the model assumes *vehicle population \* mileage accrual = VMT*. ARB-preferred practice is to maintain this internal consistency, for reasons explained below.

Vehicle miles of travel. Daily VMT is both an emissions model input usually provided by MPOs/RTPAs and a model output used to estimate exhaust emissions. ARB staff reviews MPO/RTPA estimates of VMT and vehicle speeds, and supports these estimates for use in air quality plans whenever we agree they are reasonable and defensible. Use of the latest estimates of MPO/RTPA VMT and speeds in plan development facilitates the subsequent federal transportation conformity process. This is particularly important for any year for which the plan creates emissions budgets, as conformity rules allow no emissions budget exceedance, regardless of how small. As there may be some variance between default EMFAC2002 VMT and more recent MPO/RTPA estimates to be used for SIP development, we are recommending a procedure to more exactly incorporate into emissions budgets revised VMT estimates for emissions budget analysis years.

Although it is possible to directly input VMT into EMFAC2002 through the model's WIS function, it is generally not recommended to do this independent of vehicle population because of the desire to properly estimate start and evaporative emissions tied to the size of the vehicle fleet. A change in total forecasted miles of travel implies a change either in the number of vehicles traveling those miles or in mileage accrual rates. For future years, we generally recommend making vehicle population the variable, rather than mileage accrual. Thus, VMT adjustment would usually occur through vehicle population adjustment in the model's WIS function, according to this formula:

WIS Input Population = EMFAC Default Population \* (RTPA VMT / EMFAC Default VMT)

\_

<sup>&</sup>lt;sup>2</sup> Accrual rates are miles traveled per year as a function of vehicle age, derived from the Bureau of Automotive Repair Smog Check database as described in Section 7.1 of the EMFAC2000 Technical Support Document, found via http://www.arb.ca.gov/msei/on-road/latest\_revisions.htm#pcaccrual.

The result of this modification is that emissions estimates more precisely incorporate the daily VMT provided by each MPO/RTPA to calculate exhaust emissions, and vehicle population is adjusted for consistency with this assumption of higher or lower VMT, providing similarly modified start and evaporative emissions.<sup>3</sup> Though the emissions impact of using this approach will often be small, we believe the approach is appropriate given the desire to fully reflect the impacts of changes in travel activity on all emissions processes. Use of consistent methods in air quality plans and conformity assessments will both reduce potential conformity problems and preserve the integrity of the SIP and conformity processes.

Alternatively, local data may indicate that changes in VMT are tied more closely to changes in household or business rates of travel than to changes in vehicle ownership. Or, improved travel demand modeling may project auto ownership rates with a high degree of confidence. In such cases it may be appropriate to adjust total mileage accrual rather than vehicle population. It is also possible to derive a modified VMT forecast from adjustments to both variables in EMFAC2002. Planning agencies are encouraged to present alternative approaches for consideration in the interagency consultation process.

#### Recommendations

- 1. ARB recommends that the EMFAC2002 default estimates of vehicle trips, based on starts per day, be used for SIP development and conformity purposes. Model defaults for trips may be factored to account for trip reduction scenarios, but should not be replaced with estimates that do not account for all vehicle starts. Alternative approaches, such as the factoring of travel demand model trip outputs for appropriate classes to account for additional starts, may be considered through interagency consultation.
- 2. We recommend continuation of current practices for input of latest speed distributions for SIPs and conformity assessments. Travel from intrazonal trips should be assigned to the appropriate speed bin based on the speed assigned to that travel in the travel demand model.
- To fully reflect the impacts of modified VMT forecasts on all emissions processes, in the calculation of SIP emissions budgets, and in the assessment of conformity with those budgets, vehicle population should be adjusted in EMFAC2002 proportional to the estimated VMT change. Local circumstances may alternatively support adjustment of mileage accrual rates, subject to interagency consultation.

\_

<sup>&</sup>lt;sup>3</sup> After adjusting VMT through use of the population variable in the WIS function of EMFAC, a user who desires to match VMT even more exactly (to the mile instead of the tens of miles) can then adjust VMT in the WIS without disturbing the population adjustment. This is unlikely to have a discernible impact on emissions, however.

Date: March 28, 2018

W.I.: 1412 Referred by: Planning

#### **ABSTRACT**

#### Resolution No. 4325

This resolution finds that the Amendment to Plan Bay Area 2040 and the 2017 Transportation Improvement Program, as amended by Revision Number 2017-28, are in conformance with the State Implementation Plan to achieve National Ambient Air Quality Standards.

Further discussion of this subject is contained in the Executive Director's memorandum to the Planning Committee dated March 2, 2018.

Date: March 28, 2018

W.I.: 1412 Referred by: Planning

Re: Approval of the Transportation-Air Quality Conformity Analysis of the Amendment to Plan Bay Area 2040 and the 2017 Transportation Improvement Program, as amended by Revision Number 2017-28, to the State Implementation Plan for Achieving and Maintaining National Ambient Air Quality Standards

#### METROPOLITAN TRANSPORTATION COMMISSION

#### RESOLUTION NO. 4320

WHEREAS, the Metropolitan Transportation Commission (MTC) is the regional transportation planning agency for the San Francisco Bay Area pursuant to California Government Code Section 66500 et seq.; and

WHEREAS, MTC is the federally designated Metropolitan Planning Organization (MPO), pursuant to Section 134(d) of Title 23 of the United States Code (USC) for the nine-county San Francisco Bay Area region (the region); and

WHEREAS, Part 450 of Title 23 of the Code of Federal Regulations (CFR), require MTC as the MPO to prepare and update a long-range Regional Transportation Plan (RTP) every four years; and

WHEREAS, California Government Code § 65080 *et seq*. (Senate Bill 375) requires MTC to prepare and update a long-range RTP, including a Sustainable Communities Strategy (SCS) prepared in conjunction with the Association of Bay Area Governments (ABAG), every four years; and

WHEREAS, MTC and ABAG jointly adopted the Final Plan Bay Area 2040 (Plan) (MTC Resolution 4300 and ABAG Resolution No. 10-17) on July 26, 2017; and

WHEREAS, MTC and ABAG have prepared an Amendment to the Plan (Amended Plan) to modify the scope and projected cost of the U.S. Highway 101 Managed Lanes Project to accommodate an Express Lane in each direction (RTPID 17-06-0007); and

WHEREAS, MTC has prepared an Amendment to the 2017 Transportation Improvement Program, Revision Number 2017-28, (Amended TIP) to maintain consistency with the programs and policies in the Plan; and

WHEREAS, the Amended Plan and the Amended TIP must conform to the federal air quality plan, which is also referred to as the State Implementation Plan (SIP); and

WHEREAS, the San Francisco Bay Area air basin was designated by U.S. Environmental Protection Agency (U.S. EPA) as nonattainment for the fine particulate matter (PM<sub>2.5</sub>) standard in December 2009, and so MTC must demonstrate conformance to this standard through an interim emission test until a PM<sub>2.5</sub> SIP is approved by U.S. EPA:

WHEREAS, MTC has conducted a transportation-air quality conformity analysis for the Amended Plan and the Amended TIP in accordance with U.S. EPA conformity regulations and the Bay Area Air Quality Conformity Protocol (MTC Resolution No. 3757); and

WHEREAS, MTC conducted a transportation-air quality conformity analysis for the Amended Plan and the Amended TIP utilizing the latest planning assumptions, emissions model, and consultation provisions, including a quantitative regional emissions analysis that meets emissions budget requirements of the U. S. Environmental Protection Agency transportation conformity rule, and the Plan contributes to all required emissions reductions; and

WHEREAS, said conformity analysis is included as Attachment A of this resolution, and is incorporated herein as though set forth at length; and

WHEREAS, the conformity analysis has been circulated for 30-day public review period from January 22, 2018, through February 21, 2018; now, therefore be it

<u>RESOLVED</u>, that MTC makes the following conformity findings for the Amended Plan and the 2017 Transportation Improvement Program, as amended by Revision Number 2017-28:

(A) Conforms to the applicable provisions of the State Implementation Plan and the applicable transportation conformity budgets in the State Implementation Plan

MTC Resolution No. 4325 Page 3

approved for the national 8-hour ozone standard and carbon monoxide standard, and to the interim emissions test for the national fine particulate matter standard; and

(B) Provides for the timely implementation of transportation control measures (TCMs) pursuant to the applicable State Implementation Plan;

<u>RESOLVED</u>, that Executive Director shall forward a copy of this Resolution to the U.S. Department of Transportation for its approval of MTC's conformity findings, along with a copy of the Amendment to Plan Bay Area 2040 and the 2017 Transportation Improvement Program, as amended by Revision Number 2017-28, and to such other agencies as appropriate.

1	V	n	F	7	Γ	R	? (	$\cap$	)]	Р	(	)	I	.]	Γ	Δ	١l	1	J	٦	Γ.	R	•	Δ	1	N	J	•	ζ.	P	(		1	?	Γ	Δ	١,	T	ľ	(	)	N	J	(		(	)	١	Λ	П	١	1	I	S		[]	(	ገ	ī	J
1	٧.	ı			ı	ľ	١,	١.	,,		•	,	_	7	L.	r	A.		١.		L.	ľ	١.	r	7	1	N	L	Э.	1	•	$\overline{}$	,,	•	 ι.	_		1	- 1	. •	,	1	N	•	$\overline{}$	•	,	Ľ	V.		·v	1	ш	L I	١.	) 1		. ,	1	N

Jake Mackenzie, Chair

This resolution was entered into by the Metropolitan Transportation Commission at a meeting of the Commission held in San Francisco, California on March 28, 2018.

Date: March 28, 2018

W.I.: 1412 Referred by: Planning

> Attachment A Resolution No. 4325 Page 1 of 1

Transportation-Air Quality Conformity Analysis for the Amendment to Plan Bay Area 2040 and the 2017 Transportation Improvement Program, as Amended by Revision Number 2017-28

The Transportation-Air Quality Conformity Analysis for the Amendment to Plan Bay Area 2040 and the

2017 Transportation Improvement Program, as Amended by Revision Number 2017-28 is on file in the offices

of the Metropolitan Transportation Commission, Bay Area Metro Center, 375 Beale Street, Suite 800, San Francisco, CA 94105.